MINUTES OF MEETING OF BOARD OF DIRECTORS DECEMBER 15, 2022

THE STATE OF TEXAS	§
COUNTY OF HARRIS	§
HARRIS COUNTY MUNICIPAL UTILITY DISTRICT NO. 132	§

The Board of Directors (the "Board") of Harris County Municipal Utility District No. 132 (the "District") met in regular session, open to the public, at the Atascocita Waste Water Treatment Plant, 5003 Atascocita Road, Humble, TX 77346, at 3:00 p.m. on December 15, 2022, whereupon the roll was called of the members of the Board, to-wit:

Tim Stine, President
Don House, Vice President
Gregg Mielke, Secretary
Michael Whitaker, Assistant Secretary
Joey Lopez, Assistant Secretary

All members of the Board were present, with Director House attending via teleconference. Also attending all or parts of the meeting were Mr. Nick Bailey of BGE, Inc. ("BGE"), engineers for the District; Ms. Lina Loaiza of Bob Leared Interests, Tax Assessor and Collector for the District ("Bob Leared"); Ms. Karrie Kay of Mrytle Cruz, Inc. ("MCI"), bookkeepers for the District; Mr. Allen Jenkins of Inframark ("Inframark"), operator of the District's facilities; and Ms. Kathleen Ellison (via teleconference) and Ms. Jane Maher of Norton Rose Fulbright US LLP ("NRF"), attorneys for the District.

Call to Order. The President called the meeting to order in accordance with notice posted pursuant to law, copies of certificates of posting of which are attached hereto as *Exhibit A*, and the following business was transacted:

- 1. **Public Comments**. There were no public comments.
- 2. **Minutes.** Proposed minutes of the meeting of November 17, 2022, previously distributed to the Board, were presented for approval. Upon motion by Director Mielke, seconded by Director Whitaker, after full discussion and the question being put to the Board, the Board voted unanimously to approve the minutes of the meeting of November 17, 2022, as presented.
- 3. Review Tax Assessor and Collector's Report and authorize payment of certain bills. The President recognized Ms. Loaiza, who reviewed with the Board the Tax Assessor and Collector's Report, a copy of which is attached hereto as *Exhibit B*. She reported that 7.2% of the District's 2022 taxes had been collected to date.

Upon motion by Director Lopez, seconded by Director Mielke, after full discussion and the question being put to the Board, the Board voted unanimously to approve the Tax Assessor and Collector's Report and to authorize payment of check numbers 1121 through 1125 from the Tax Account to the persons, in the amounts, and for the purposes stated in the report.

4. Review Resolution Approving Central Bank's Electronic Lockbox Payment Services and take appropriate action. The President recognized Mr. Jenkins, who presented to and reviewed with the Board the Resolution Approving Central Bank's Electronic Lockbox Payment Services for District Customers (the "Resolution") and related documents, copies of

which are attached hereto as *Exhibit C*. He reported that Inframark is changing the lockbox for mailed checks from AVR to Central Bank. Ms. Ellison noted that NRF has reviewed the Resolution and documents and that NRF's comments were incorporated.

Upon motion by Director Whitaker, seconded by Director Mielke, after full discussion and the question being put to the Board, the Board voted unanimously to approve the Resolution.

5. Review Operations Report and authorize District maintenance and termination of delinquent accounts. The President recognized Mr. Jenkins, who reviewed the Operations Report for November 2022, a copy of which is attached as *Exhibit D*. He reported a 92.8% accountability for the period October 28, 2022 through November 30, 2022.

Mr. Jenkins reviewed the Executive Summary, the Major Maintenance Summary for November, and the delinquencies. He reported that 101 letters were mailed, 40 delinquent tags were hung, and 16 accounts were disconnected for non-payment. He requested authorization to turn over eight accounts totaling \$852.57 to Collections Unlimited of Texas.

Mr. Jenkins reviewed a list of the outstanding smart meter installations for commercial accounts, a copy of which is attached hereto as *Exhibit E*. He noted that the ones that are highlighted have been completed and the ones with dashes are currently being installed. The President requested Inframark mail information to customers regarding setting up their smart meters to enable leak detection.

Discussion ensued regarding outstanding builder damages. Mr. Jenkins stated that he can contact Tachus. Ms. Ellison stated that NRF can run a conflicts check and provide letters to the companies. .

Upon motion by Director Mielke, seconded by Director Lopez, after full discussion and the question being put to the Board, the Board voted unanimously to approve the Operations Report, to approve termination of the delinquent accounts in accordance with the terms of the District's Rate Order and to turn over eight accounts totaling \$852.57 to Collections Unlimited of Texas.

Ms. Kay joined the meeting at this time.

Amend Rate Order and Notice to Customers re billing and service during extreme weather emergency. The President recognized Ms. Ellison, who presented to and reviewed with the Board proposed changes to the Rate Order, a copy of which is attached hereto as *Exhibit F*. She stated that the Rate Order is being amended to include the section for Procedures related to Extreme Weather Emergency pursuant to a new regulation promulgated by the Public Utilities Commission to implement Senate Bill 3. Mr. Jenkins stated that the District is required to make a one-time notice to customers by January 31, 2023 regarding extreme weather emergencies. He reviewed the Notice to Customer Regarding Extreme Weather Emergency (the "Notice"), a copy of which is attached hereto as *Exhibit G*. He stated that the notice would be provided as a bill insert. Discussion ensued. He stated he would look into how the notice can be sent to customers with paperless billing.

Upon motion by Director Whitaker, seconded by Director Lopez, after full discussion and the question being put to the Board, the Board voted unanimously to amend the Rate Order and to approve the Notice.

7. **Review Bookkeeper's Report, authorize payment of bills and approve Investment Report.** The President recognized Ms. Kay, who presented to and reviewed the Bookkeeper's Report, the Investment Report, and the Deposit Collateral Report, copies of which are attached hereto as *Exhibit H.* Discussion ensued regarding the deposits.

Upon motion by Director Lopez, seconded by Director Whitaker, after full discussion and the question being put to the Board, the Board voted unanimously to accept the Bookkeeper's Report and to authorize payment of check numbers 1347 through 1372 from the Operating Account to the persons, in the amounts, for the purposes stated therein.

8. Approve Orders Adopting Electronic Signature Rules for Construction Contracts and Electronic Bidding Rules. The President recognized Mr. Bailey, who presented to and reviewed with the Board the Order Adopting Electronic Bidding Rules and the Order Adopting Electronic Signature Rules for Construction Contracts (the "Orders"), copies of which are attached hereto as *Exhibit I*.

Upon motion by Director Whitaker, seconded by Director Mielke, after full discussion and the question being put to the Board, the Board voted unanimously to approve the Orders.

- 9. Review Engineer's Report, authorize necessary capital projects and authorize capacity commitments. The President recognized Mr. Bailey, who presented to and reviewed with the Board the Engineer's Report, a copy of which is attached hereto as *Exhibit J.*
 - Mr. Bailey stated that BGE has completed the 2022 tank inspections.
- Mr. Bailey reported on the Waterline Replacement, Phase 3 project and stated that BGE received four bid proposals for the project on Tuesday, December 6, 2022. He noted that the lowest bid was submitted by G&A Boring Direccional, LLC, Inc. in the amount of \$2,421,293.15. He reviewed the bid tab with Recommendation of Award letter. He reported that BGE also received the revised proposal from Ninyo & Moore in the amount of \$39,400.00 for the construction phase materials testing services.
- Mr. Bailey reported on the Waterline Replacement, Phase 4 project and stated that BGE is finishing up the design work for the Phase 4 waterline replacement project and is anticipating being able to make the submittals for agency review in early January. He noted that Phase 4 will fill in the remaining areas between the first three phases and will have a similar quantity of waterline replacement as Phase 3.
- Mr. Bailey discussed the Lift Station No. 1 Site Improvements. He stated that the contractor, C3 Constructors, LLC, has finished pouring the new concrete pavement and expects to begin work on the areas of new brick fence in early January. He noted that there is no pay estimate this month. He stated that BGE was told that the Texas Department of Transportation ("TxDOT") will begin work on the new driveway into the facility next week.
- Mr. Bailey discussed the drainage on Kings River Road. He stated that the contractor, Storm Water Solutions, LLC, is complete with the work on the project. He presented Pay Estimate No. 1 & Final in the amount of \$62,004.00.
- Mr. Bailey reported on the Drainage Channel Culvert Crossing near Point Hole 2. He stated that the Notice to Proceed was issued to the contractor, Specialty Construction TX, LLC on December 5, 2022. He noted that the contractor has now mobilized to begin construction. He

reported the contractor has submitted change order requests for the removal of two trees in the drainage channel near Rebawood in the amount of \$2,600.00 and for the removal and replacement of an existing 4" irrigation water line that conflicts with the proposed new drainage culvert in the amount of \$1,950.00.

Mr. Bailey reported on the Pine Green Lane Sanitary Sewer Replacement. He stated that BGE received six bid proposals for this project on Tuesday, December 13, 2022. He noted that the lowest bid was submitted by Texas Dewatering, LLC, but they subsequently withdrew their bid due to a substantial error in the bid. He stated that the second lowest bid was submitted by Bull-G Construction, LLC in the amount of \$199,691.00. He reviewed the bid tab with Recommendation of Award letter.

Mr. Bailey discussed the Additional Drainage Areas. He reported that he had additional correspondence with Bert Keller of Harris County Precinct 3 in the hopes of trying to move forward with partnering on making improvements to the drainage channel between the bulkhead/weir and the outfall at Atascocita Shores Drive. He stated that it is his understanding that they are still discussing the issue with Harris County Flood Control District and that he will continue to follow up on the matter.

Mr. Bailey reported on Atascocita Joint Operations Board ("AJOB") meeting and stated that the Board meets next week and that the WWTP rehabilitation project is under construction.

Upon motion by Director Mielke, seconded by Director Lopez, after full discussion and the question being put to the Board, the Board voted unanimously to: (1) approve the Engineer's Report; (2) approve bid results for Waterline Replacement, Phase 3 and award the contract to G&A Boring Direccional, LLC; (3) approve the proposal from Ninyo & Moore for construction materials testing services for Waterline Replacement, Phase 3; (4) approve Pay Estimate No. 1 & Final for Kings River Road Drainage Improvements; (5) approve Change Order requests in the amounts of \$2,600.00 and \$1,950.00 for Point Hole 2 Drainage Channel Culvert Crossing; and (6) award the contract for the Pine Green Lane Sanitary Sewer Replacement to Bull-G Construction, LLC.

10. **Consider Owner's Representative proposals.** Director Whitaker stated that he spoke with Andrew Thomas of ROW Management and Larry Jones of Allied Utility Construction regarding acting as Owner's Representative in connection with the Waterline Replacement, Phase 3 project. He reported that Mr. Jones indicated he would not be able dedicate as much time to the project as may be needed. He stated that he spoke with Mr. Thomas and recommended that the Board consider engaging him as the Owner's Representative. Discussion ensued. Ms. Ellison stated that NRF can prepare a contract between the District and Mr. Thomas.

Upon motion by Director Mielke, seconded by Director House, after full discussion and the question begin put to the Board, the Board voted unanimously to approve the proposal submitted by Andrew Thomas for Mr. Andrew Thomas and Mr. Robert Thomas to act as Owner's Representative, subject to completion of a satisfactory contract.

11. **Renew District Insurance (expires 1-24-23).** Ms. Ellison reviewed the insurance renewal proposal from McDonald & Wessendorff, a copy of which is attached hereto as *Exhibit K*. Discussion ensued. Upon motion by Director Lopez, seconded by Director Mielke, after full discussion and the question being put to the Board, the Board voted unanimously to approve the insurance renewal proposal from McDonald & Wessendorff.

- 12. Consider FM 1960 Widening issues, including change orders and contractor damages. Mr. Bailey reported that Mr. Isgur sent an email update about Atascocita 1692 LLC.
- 13. **Discuss and take action in connection with District communications and website.** The President stated that he updated the website with the pumpage fee increase, an article on the Waterline Phase 3 project, and notice of the rescission of voluntary water restriction measures.
- 14. **Discuss establishing digital data file storage capability for MUD 132 records.** Director Whitaker discussed the District having its own file storage capacity. Director Lopez stated that there are different software options that are affordable. Discussion ensued regarding the logistics and security. Director Lopez stated that he will look into options.
- 15. **Other director and consultant reports.** Mr. Jenkins stated that according to the PUC rule on an extreme weather emergency, the Notice can be mailed out by First Class Mail or email. He also stated that he received an email from the community association regarding the sidewalks along Pine Shores. He stated that Inframark dye tested the manholes and they are not causing the issue with the sidewalks. Discussion ensued.

The President requested that NRF thank the other Owner's Representative candidates for their interest.

THERE BEING NO FURTHER BUSINESS TO COME BEFORE THE BOARD, the meeting was adjourned.

* *

The above and foregoing minutes were passed and approved by the Board of Directors on January 19, 2023.

President, Board of Directors

ATTEST:

Secretary, Board of Directors

(DISTRICT SEAL)

HARRIS COUNTY MUNICIPAL UTILITY DISTRICT NO. 132 NOTICE

In accordance with chapter 551, Texas Government Code and Section 49.063, Texas Water Code, both as amended, take notice that the Board of Directors of Harris County Municipal Utility District No. 132 will meet in regular session, open to the public, at the **Atascocita Waste Water Treatment Plant, 5003 Atascocita Road, Humble, Texas 77346**, at **3:00 p.m.** on Thursday, **December 15, 2022**. In addition to attending the meeting in person, the general public and consultants may participate in the meeting by videoconference or teleconference. A **maximum** of two directors may attend by videoconference.

Teleconference. dial: 1-346-248-7799, Meeting Id: 982 5837 7129.

Videoconference. join by computer or any smart device with the Zoom app. Join Zoom Meeting:

https://nortonrosefulbright.zoom.us/j/98258377129

- 1. Receive comments from the public (3 minutes maximum per person);
- 2. Approve minutes of meetings of November 17, 2022;
- 3. Approve Tax Assessor and Collector's Report, authorize payment of bills, and transfer of accounts to uncollectible roll;
- 4. Approve Bookkeeper's Report, authorize payment of bills, review investment report and any necessary changes;
- 5. Review Resolution Approving Central Bank's Electronic Lockbox Payment Services and take appropriate action;
- 6. Approve Operations Report, and authorize District maintenance and termination of delinquent accounts;
- 7. Amend Rate Order and Notice to Customers re billing and service during extreme weather emergency;
- 8. Approve Order Adopting Electronic Signature Rules for Construction Contracts;
- 9. Approve Engineer's Report, authorize necessary capital projects, authorize capacity commitments; review bids and award construction contracts;
- 10. Consider Owner's Representative proposals;
- 11. Renew District Insurance (expires 1-24-23);
- 12. Consider FM 1960 Widening issues, including change orders and contractor damages;
- 13. Discuss and take action in connection with District communications and website;
- 14. Discuss establish digital data file storage capability for MUD 132 records.
- 15. Other director and consultant reports, and such other matters as may properly come before it.



Exhibit A

If, during the course of the meeting covered by this Notice, the Board should determine that a closed or executive session of the Board should be held or is required in relation to any agenda item included in this Notice, then such closed or executive meeting or session, as authorized by the Texas Open Meetings Act, will be held by the Board at the date, hour, and place given in this Notice concerning any and all subjects for any and all purposes permitted by Sections 551.071-551.084 of the Texas Government Code and the Texas Open Meetings Act, including, but not limited to, Section 551.071 - for the purpose of a private consultation with the Board's attorney on any or all subjects or matters authorized by law.

CERTIFICATE OF POSTING NOTICE OF MEETING OF BOARD OF DIRECTORS

THE STATE OF TEXAS
COUNTY OF HARRIS
HARRIS COUNTY MUNICIPAL UTILITY DISTRICT NO. 132

တတတ

I hereby certify that on December 12 2022, I posted the Notice of Meeting of the Board of Directors of Harris County Municipal Utility District No. 132, a true copy of which is attached hereto, in a glass enclosed bulletin board located on the grounds of the District's water plant at 8502 Rebawood, Humble, Texas, within said political subdivision, as required by law.

EXECUTED this 12 day of December 2022.

Jane Maher

From: Russell Lambert <russ@texasnetwork.com>

Sent: Friday, December 9, 2022 11:50 AM

To: Jane Maher

Cc: The Texas Network; Solana Morton

Subject: RE: HCMUD No. 132 December Posting - Revised

Updated

https://www.hcmud132.com/meetings/index.html

From: Jane Maher < jane.maher@nortonrosefulbright.com>

Sent: Friday, December 9, 2022 11:40 AM **To:** Russell Lambert <russ@texasnetwork.com>

Cc: The Texas Network <support@texasnetwork.com>; Solana Morton <solana.morton@nortonrosefulbright.com>

Subject: RE: HCMUD No. 132 December Posting - Revised

Hi Russ,

We had a revision to the agenda. Please post the revised agenda and return the COP at your earliest convenience.

Thanks,

Jane Maher | Senior Paralegal Norton Rose Fulbright US LLP 1301 McKinney, Suite 5100, Houston, Texas 77010-3095, United States Tel +1 713 651 5589 | Fax +1 713 651 5246 jane.maher@nortonrosefulbright.com

NORTON ROSE FULBRIGHT

Law around the world nortonrosefulbright.com

From: Jane Maher

Sent: Thursday, December 8, 2022 1:06 PM

To: russ@texasnetwork.com

Cc: support@texasnetwork.com; Solana Morton <solana.morton@nortonrosefulbright.com>

Subject: HCMUD No. 132 December Posting

Hi Russ,

Please post the attached agenda to the website and return the COP at your earliest convenience.

Thanks,

Jane Maher | Senior Paralegal Norton Rose Fulbright US LLP 1301 McKinney, Suite 5100, Houston, Texas 77010-3095, United States Tel +1 713 651 5589 | Fax +1 713 651 5246 jane.maher@nortonrosefulbright.com

HARRIS COUNTY M.U.D. #132 TAX ASSESSOR/COLLECTOR'S REPORT

11/30/2022

 Reserve for Uncollectables
 (33,213.36)

 Adjustments
 230.13
 \$ 23,320.29

 Original 2022 Tax Levy
 \$ 527,124.90

 Adjustments
 41,768.12
 568,893.02

\$

56,303.52

Total Taxes Receivable \$ 592,213.31

Prior Years Taxes Collected \$ 1,792.15

2022 Taxes Collected (7.2%) 41,413.43 43,205.58

Taxes Receivable at: 11/30/2022 \$ 549,007.73

2022 Receivables:

Debt Service

Taxes Receivable: 8/31/2022

Maintenance 527,479.59

bob leared interests

11111 Katy Freeway, Suite 725 Phone: (713) 932-9011 Houston, Texas 77079-2197 Fax: (713) 932-1150

		Month of 11/2022	Fiscal to Date 6/01/2022 - 11/30/2022
Beginning Cash Balance	\$	36,515.05	80,614.54
Receipts:			
Current & Prior Years Taxes Penalty & Interest Additional Collection Penalty Stale Dated Checks		41,777.20 160.77 129.77	35,322.31 1,421.12 1,317.31 185.15
Overpayments Funds Pending Certification Refund - due to adjustments Rendition Penalty	_	1.07 2.00 122.74 37.48	1.07 2.00 13,132.15 41.54
TOTAL RECEIPTS	\$	42,231.03	51,422.65
Disbursements:			
Atty's Fees, Delq. collection CAD Quarterly Assessment Publications, Legal Notice Refund - due to adjustments Transfer to General Fund Tax Assessor/Collector Fee		3,181.03 10,000.00 2,344.76	1,060.16 1,995.00 850.90 13,166.65 35,000.00 14,068.56
Rendition Penalty CAD Portion Postage/Deliveries Supplies Audit Preparation Records Maintenance Copies		84.13	5.35 654.46 425.28 250.00 75.00 506.54
Mileage Expense Meeting Attendance Envelopes - May Del Stmts Check Cost		51.31	302.56 240.00 64.50 110.25
Delinquent Report Assistance Positive Pay		155.00 25.00	310.00 150.00
TOTAL DISBURSEMENTS	(\$	15,944.10)	(69,235.21)
CASH BALANCE AT: 11/30/2022	\$_	62,801.98	62,801.98

Disbursements for month of December, 2022

Check@	Payee	Description	Amount
	W/T to General Fund 12/14/22	Transfer to General Fund	\$ 40,000.00
1121	HCAD	CAD Quarterly Assessment	1,059.00
1122	Grove Glenn W & Paula	Refund - due to adjustments	68.40
1123	Webster Rosetta	Refund - due to adjustments	54.34
1124	McDonald & Wessendorff	Tax A/C Bond Premium	400.00
1125	Bob Leared	Tax Assessor/Collector Fee	 3,970.41
TOTAL DIS	BURSEMENTS		\$ 45,552.15
Remaining	Cash Balance		\$ 17,249.83

AllegianceBank

HISTORICAL COLLECTIONS DATA

Year	Collections Month Of 11/2022	Adjustments To Collections 11/2022	Total Tax Collections at 11/30/2022	Total Taxes Receivable at 11/30/2022	Collection Percentage
2022 2021 2020 2019 2018 2017 2016 2015 2014 2013 2012 2011 2010 2009 2008 2007 2006 2005 2004 2003 2002 2001 2000 1999 1998 1997 1996 1995 1994 1999 1998 1999 1988 1987 1986 1985 1984	41,411.87 191.96 147.30 148.81	87.54-35.20-	41,413.43 548,992.09 566,205.25 559,958.05 531,393.89 566,480.64 567,751.32 577,150.48 596,220.43 592,701.33 698,937.26 987,519.33 1,454,093.59 1,522,906.66 1,474,164.14 1,439,191.03 1,280,418.91 1,774,756.21 2,007,456.15 1,898,821.26 1,765,848.46 1,765,848.46 1,702,889.94 1,606,559.30 1,508,261.67 1,418,394.68 1,404,559.60 1,351,231.35 1,272,691.77 1,190,627.58 1,118,809.31 1,064,724.10 1,010,235.99 1,038,281.57 1,084,280.96 1,084,794.90 1,157,367.54 1,158,289.16 970,629.19	527, 479.59 5,026.23 1,968.87 2,184.66 1,128.66 797.94 635.05 491.64 337.11 328.81 281.88 566.48 862.60 812.42 794.53 619.95 618.59 688.28 164.64 786.24 170.52 176.40 191.10 199.19 202.86 211.83 219.32 223.73 214.91 212.39 211.68 199.63	7.280 99.093 99.653 99.6511 99.788 99.859 99.888 99.915 99.945 99.945 99.947 99.946 99.957 99.952 99.951 99.952 99.959 99.990 99.998 99.988 99.988 99.988 99.988 99.988 99.988 99.988 99.988 99.988 99.988
	(Percentage o	of collections same	period last year	6.584)

HISTORICAL TAX DATA

Year	Taxable Value	SR/CR	Tax Rate	Adjustments	Reserve for Uncollectibles	Adjusted Levy
2022	748,543,415	03/03	.076000	41,768.12		568,893.02
2021	667,491,887	15 / 15	.083000	74,238.16		554,018.32
2020	645,664,684	27 / 27	.088000	75,851.11	10.62	568,174.12
2019	624,603,203	37 / 37	.090000	71,353.46	0.04	562,142.71
2018	591,695,143	48 / 48	.090000	36,152.89	3.24	532,522.55
2017	601,697,478	59 / 59	.094300	21,502.73	122.08	567,278.58
2016	591,708,588	63 / 63	.096100	23,831.22	245.70	568,386.37
2015	564,425,627	73 / 73	.102400	50,423.60	329.61	577,642.12
2014	523,529,946	84 / 84	.114000	68,355.55	266.62	596,557.54
2013	474,682,503	63 / 63	.125000	44,328.86	324.17	593,030.14
2012 2011	451,286,318	56 / 56 78 / 78	.155000	40,300.52	274.77	699,219.14
2011	449,659,888 434,510,941	78 / 78 01 / 56	.220000	131,465.45 114,475.12	1,166.21 655.83	988,085.81 1,454,956.19
2010	454,980,097	01/50	.335000	132,656.05	464.49	1,523,719.08
2009	440,463,925	02 / 67	.335000	165,583.65	595.67	1,474,958.67
2007	411,626,399	01/10	.350000	137,381.75	882.02	1,439,810.98
2006	366,374,335	01/82	.350000	186,042.05	1,273.32	1,281,037.50
2005	386,345,294	01 / 73	.460000	149,733.52	1,744.16	1,775,444.49
2003	358,713,310	01 / 39	.560000	196,911.56	1,173.77	2,007,620.79
2003	339,570,610	04/35	.560000	257,924.17	1,987.94	1,899,607.50
2002	304,739,010	07/35	.580000	238,424.45	1,467.17	1,766,018.98
2001	284,211,440	16 / 39	.600000	137,823.36	2,202.30	1,703,066.34
2000	247,644,090	15 / 40	.650000	137,047.67	2,936.99	1,606,750.40
1999	223,008,520	11/34	.677500	157,458.98	2,457.95	1,508,460.86
1998	206,110,430	32/32	.690000	111,247.62	3,564.55	1,418,597.54
1997	199,883,920	00/00	.720520	68,339.32	944.39	1,439,259.21
1996	188,360,160	00/00	.746000	99,171.01	387.62	1,404,778.92
1995	177,642,980	00/00	.761000	66,551.99	408.58	1,351,455.08
1994	174,220,060	00/00	.731000	18,255.63	634.49	1,272,906.68
1993	165,026,400	00/00	.722400	1,074.65	1,261.79	1,190,839.97
1992	155,553,340	00/00	.720000	197.21	962.10	1,119,020.99
1991	157,621,010	00/00	.679000	199.63	1,608.93	1,064,923.73
1990	155,659,125	00/00	.650000		1,547.84	1,010,235.99
1989	159,958,894	16/16	.650000	498.61-	952.63	1,038,281.57
1988	155,029,730	18 / 18	.700000	620.55-	306.60	1,084,280.96
1987	155,113,920	00/00	.700000	953.33-	49.21	1,084,794.90
1986	165,338,220	00/00	.700000			1,157,367.54
1985	165,469,880	00/00	.700000			1,158,289.16
1984	138,661,313	00/00	.700000			970,629.19

TAX RATE COMPONENTS

Year	Debt Service Rate	Debt Service Levy	Maintenance Rate	Maintenance Levy
2022 2021 2020 2019 2018 2017 2016 2015 2014 2012 2011 20008 2007 2008 2007 2006 2005 2004 2003 2000 2000 2000 2000 2000 2000	.009100 .009600 .015900 .027500 .030000 .125000 .240000 .240000 .240000 .250000 .360000 .400000 .400000 .510000 .637500 .650000 .680000 .710000 .727000 .697000 .697000 .6990000 .690000 .620000	54,742.67 56,779.47 89,692.46 143,906.44 142,327.23 270,665.49 561,412.37 1,042,356.66 1,091,619.62 1,056,686.79 1,028,436.39 915,026.77 1,389,478.30 1,434,014.82 1,356,862.47 1,217,944.17 1,447,606.39 1,507,873.39 1,419,400.43 1,336,360.02 1,358,319.30 1,434,014.63 1,213,701.75 1,137,430.20 1,072,395.08 1,017,872.63 963,609.76 990,360.93	.076000 .083000 .088000 .098000 .090000 .090000 .085200 .086500 .086500 .095000 .095000 .095000 .095000 .100000 .100000 .100000 .160000 .160000 .160000 .180000 .095000 .095000 .095000 .095000	568,893.02 554,018.32 558,174.12 562,142.71 532,522.55 512,535.91 511,606.90 487,949.66 452,651.10 450,702.91 428,553.65 426,673.44 412,599.53 432,099.46 418,271.88 411,374.59 366,010.73 385,966.19 573,605.97 542,745.03 548,074.81 255,459.95 98,877.01 89,060.43 822,237.52 80,939.91 67,790.98 60,380.45 59,204.93 53,409.77 46,625.91 47,051.10 46,626.23 47,920.64
1988 1987 1986 1985 1984	.670000 .670000 .670000 .670000	1,037,811.82 1,038,303.74 1,107,766.12 1,108,648.25 929,030.84	.030000 .030000 .030000 .030000	46,469.14 46,491.16 49,601.42 49,640.91 41,598.35

Notes:

\$ 122.74 - REPORTED AS TAXES COLLECTED ON PRIOR REPORTS.

TRANSFERRED TO REFUND OF ADJUSTMENTS DUE TO CAD

C/R #27, 15. MULTIPLE ACCOUNTS.

2020 35.20 0401-002-0330

2021 33.20 0401-002-0330

2021 54.34 0404-000-0041

- \$ 1.07 REFUND TO BE ISSUED UPON TAXPAYER REQUEST. 9900-218-8896 .97 0203-000-0051 .10
- \$ 2.00 APPLIED AS FUNDS PENDING CERTIFICATION. $0402{-}008{-}0370$

Tax Exemptions:	2022	2021	2020
Homestead	.20000	.20000	.20000
Over 65	40,000	40,000	40,000
Disabled	100,000	100,000	100,000

Last Bond Premium Paid:

Payee	Date of Check	Amount
McDonald & Wessendorff	12/12/2022	400.00
1/24/2023 - 1/24/2024		

Adjustment Summary:	2022	
10/2022	/ ROLL 002	34,690.36
11/2022	/ ROLL 003	7,077.76
TOTAL		41,768.12

HARRIS COUNTY M.U.D. #132 Homestead Payment Plans

		Tax	Last Payment	Last Payment	Balance
Account	no.	<u>Year</u>	Amount	<u>Date</u>	<u>Due</u>
*Total	Count 0				
(I) - BLI	Contract	(A) -	- Delinquent	Attorney	Contract

Standard Payment Plans

		Last	Last	
	Tax	Payment	Payment	Balance
Account no.	<u>Year</u>	<u>Amount</u>	<u>Date</u>	<u>Due</u>

*Total Count 0

RESOLUTION APPROVING CENTRAL BANK'S ELECTRONIC LOCKBOX PAYMENT SERVICES FOR DISTRICT CUSTOMERS

THE STATE OF TEXAS

COUNTY OF HARRIS

WHEREAS, the Board of Directors of Harris County Municipal Utility District #132 (the "District") desires to permit additional forms of payment for District water and sewer bills as a convenience to its customers, including but not limited to, electronic funds transfers from customers' accounts and internet payments using a customer's financial institution's on-line bill payment system, (the "Electronic Lockbox Services", a/k/a ELB Services); and

WHEREAS, the District desires to secure the ELB Services through Central Bank; and

WHEREAS, the District desires to contract with Central Bank, pursuant to the terms of a processing agreement ("Processing Agreement"), for Central Bank to perform for the District certain processing services related to the ELB Services; and

WHEREAS, the District desires to have certain of the ELB Services available from Central Bank, through third party vendors, specifically, online check and internet bill payment services available at a District's customer's financial institution (the "Check Elimination Services"); and

WHEREAS, the Check Elimination Services are currently made available under a Third Party Electronic Payment Delivery Agreement ("Third Party EPDA") between Fiserv Solutions, Inc. ("Fiserv"), FIS Biller Direct, others and Central Bank; and

WHEREAS, the Processing Agreement also details (i) the District's obligations to Central Bank with respect to the ELB Services and, (ii) the District's authorization of Central Bank to perform certain functions in connection with the ELB Services; and

WHEREAS, the District acknowledges that Central Bank may offer the ELB Services through various third party vendors so long as the District's obligations with respect thereto will not differ from its obligations with respect to the ELB Services as detailed in the Processing Agreement;

WHEREAS, the District also desires to appoint Central Bank to act as its agent with respect to execution of an Agent Authorization Agreement with FiServ, which approves FiServ sending the payment(s) settlement by ACH to the District's Central Bank checking account and instructs FiServ to send the remittance data to Central Bank in accordance with the Electronic Payment Delivery Agreement between Central Bank and FiServ; and

WHEREAS, Central Bank, subject to the terms of the various agreements associated with the ELB Services that are to be entered or have been entered into by Central Bank, as listed above, has represented and agreed that the ELB Services will be available to the District and its customers for a one (1) year term, and may be renewed, by mutual agreement among Central Bank, the District and/or third party vendors, as applicable, for successive one year periods; and

WHEREAS, Central Bank has represented to the District that the cost to the District ("District Fees") and its customers ("Customer Fees") for the various ELB Services are as set forth on Schedule One to these resolutions, subject to amendment from time to time as provided in the agreements associated with each of the ELB Services; and

WHEREAS, Central Bank has represented that all Customer Fees shall be separate from District receipts and that District receipts will not be diminished by Customer Fees; and

WHEREAS, Central Bank has represented that funds collected utilizing the ELB Services (separate from any Customer Fees) on behalf of the District must be deposited in an active Central Bank account which will be governed by all relevant provisions of Texas law applicable to public funds; and

WHEREAS, the District has engaged Inframark, LLC (the "Operator") to provide monthly billing, collection, and other services ("Collection Services") for the District pursuant to a service agreement and Operator will continue to provide Collection Services in conjunction with the ELB Services and will coordinate as necessary with Central Bank and other third party vendors; and

WHEREAS, the District has assumed certain obligations regarding provision of the ELB Services, which obligations the Operator will assume as part of its Collection Services for the District pursuant to an Addendum to Operator Service Agreement ("Operator Addendum") with the District.

NOW THEREFORE:

BE IT RESOLVED BY THE BOARD OF DIRECTORS OF Harris County Municipal Utility District #132 THAT:

Section 1: The Board of Directors of the District (the "Board") hereby approves the offering of the ELB Services to its customers through Central Bank, FiServ Solutions f/k/a CheckFreeDirect, and other third party vendors that are acceptable to Central Bank, and their respective authorized agents, vendors, retailers and/or processors, and the District hereby authorizes the payment of District Fees to Central Bank for the ELB Services, and consents to Central Bank and FiServ conditioning a District's customer's access and use of the ELB Services on the customer paying the Customer Fees associated with any ELB Services selected by the District customer; provided, however, that neither Central Bank, FiServ, nor any other third party shall have any lien or security interest whatsoever on any District accounts, funds, or property as a result of the ELB Services provided.

<u>Section 2:</u> The Board hereby appoints Central Bank to act as its agent in the procurement of the ELB Services and authorizes and directs Central Bank to perform all other necessary actions to provide the ELB Services to the District and District customers; provided,

however, that Central Bank shall have no authority to bind the District to any terms contrary to representations made by Central Bank to the District and recited herein.

Section 3: The Board hereby authorizes and directs its officers and consultants to provide the necessary Central Bank account information to Central Bank and, if the District does not have a depository operating account at Central Bank, to open a depository operating account or a non-interest bearing clearing account with Central Bank with a balance minimum to cover return items prior to the commencement of the ELB Services. If the Central Bank checking account is used as a "clearing account", then the clearing account must be governed by the same terms and conditions of all Central Bank public fund checking accounts and in accordance with Texas law governing the use of public funds.

<u>Section 4:</u> The Board hereby authorizes the execution and delivery of the Processing Agreement and Operator Addendum, the form, terms and provisions of which and the documents referenced therein being hereby authorized and approved, and authorizes and directs its officers to execute and deliver the Processing Agreement and Operator Addendum on behalf of the Board.

Section 5: The Board hereby authorizes and directs the District's officers to provide Central Bank from time to time with the names and titles of the District's officers, attorneys and other consultants who are authorized to act for the District in the District's performance of its obligations to Central Bank under the terms of the Processing Agreement, including but not limited to, the authorization of the Operator to act for the District in the resolution of any discrepancies that may arise between District and customer records.

Section 6: The Board hereby authorizes and directs the District's officers to execute all other documents and authorizes and directs its officers, attorneys, and other consultants to take all actions necessary to accomplish the purposes of this Resolution.

<u>Section 7:</u> This Resolution constitutes official action by the Board of Directors of the District concerning the foregoing matters and shall take effect and be in full force and effect upon and after its passage.

PASSED AND APPROVED this day	of
	Harris County Municipal Utility District #132
	BY:
ATTEST:	Name & Title
7.17.231.	
Name & Title	_

Central Bank – Electronic Lockbox Service Fees Schedule One

DISTRICT FEES:

ELB Services Return Item Processing Fee

- \$7.50 per return item processed, subject to future increase.
- Fees may be amended from time to time with 30 days written notice.

CUSTOMER FEES:

Check Elimination

Online Check and Internet Bill Payment Through Customer's Financial Institution

• No fee

CERTIFICATE FOR RESOLUTION

	§			
	§ §			
I, the undersigned officer of (the "District"), do hereby certify as fol		Harris County Municipal Utility District #132		
		Board") convened in regular session on the called of the duly constituted officers and		
		President		
	_	Vice President		
		Secretary		
		Assistant Secretary		
		Assistant Vice President		
and all of said persons were present equorum. Whereupon, among other but		, thus constituting a ransacted at the meeting: a written		
RESOLUTION APPROVING CEN	TRAL BANK'S ELECTRONIC FOR DISTRICT CUSTOMERS			
		luly moved and seconded that the Resolution it the adoption of the Resolution, prevailed		
2. That a true, full and correct copy of the aforesaid Resolution adopted at the meeting described in the above and foregoing paragraph is attached to and follows this certificate; that the Resolution has been duly recorded in the Board's minutes of the meeting; that the persons named in the above and foregoing paragraph are the duly chosen, qualified and acting officers and members of the Board as indicated therein; that each of the officers and members of the Board was duly and sufficiently notified officially and personally, in advance, of the time, place and purpose of the aforesaid meeting, and that the Resolution would be introduced and considered for adoption at the meeting, and each of the officers and members consented, in advance, to the holding of the meeting for such purpose; that the meeting was open to the public as required by law; and that the public notice of the time, place and subject of the meeting was given as required by Chapter 551, Texas Government Code.				
SIGNED AND SEALED the	day of	, 20		
	5	Secretary, Board of Directors		
(SEAL)				

ADDENDUM TO OPERATOR SERVICE AGREEMENT

	This Adde	ndum to	Operator	Service A	greement	("Ope	rator	Adden	dum") is	entered	into	as
of this	day o	of			20	, by	and	betwe	een the	Harris	Coun	ty
Munici	pal Utility	District	#132, a	political	subdivisio	on of	the S	State o	f Texas	("Distric	t") ar	ηd
INFRAMARK, LLC. ("Operator"), a Texas limited liability company duly organized under the laws of												
and au	thorized to	do busine	ess in the S	State of T	exas.							

WHEREAS, Central Bank ('Central Bank") has entered into Vendor Agreements with FiServ Solutions Inc. ("FiServ") to provide means by which residents of the District ("Customers") can pay their water and sewer bills, including but not limited to, "Check Elimination Services" (online check and internet payments using a customer's financial institution's on-line bill payment system), (the "ELB Services"); and

WHEREAS, the District has entered into a Processing Agreement with Central Bank, whereby (i) the District agrees to perform certain functions in connection with the ELB Services, and (ii) Central Bank will perform for the District certain processing services in connection with the ELB Services that would otherwise be required of the District in connection with the ELB Services; and

WHEREAS, the District acknowledges that Central Bank may offer the ELB Services through various third party vendors so long as the District's obligations with respect thereto will not differ from its obligations as detailed in the Processing Agreement; and

WHEREAS, the Operator currently provides monthly billing, collection, and other services ("Collection Services") for the District pursuant to a professional services agreement and will continue to do so; and

WHEREAS, pursuant to the Processing Agreement, the District has assumed certain obligations regarding provision of the ELB Services, which obligations the Operator will assume as part of its Collection Services for the District; and

WHEREAS, the District and the Operator agree that the Operator will benefit from the District's provision of the ELB Services to its Customers through more efficient performance of its Collection Services; and

WHEREAS, the Operator is willing to assume certain of those obligations on the terms and conditions set forth in this Operator Addendum.

NOW, THEREFORE, in consideration of the representations, promises, covenants and obligations contained herein, the receipt and sufficiency of such consideration being hereby acknowledged, the parties hereto agree as follows:

Operator Addendum Page 1

ARTICLE I. PROCESSING AGREEMENT WITH CENTRAL BANK

Section 1.1 Pursuant to the terms of the Processing Agreement, Operator agrees:

- (1) To review promptly all reports provided by Central Bank pursuant to the Processing Agreement and to promptly report to Central Bank any errors identified by Operator in any such report;
- (2) To develop and implement procedures to insure the Operator's compliance with all laws and regulations applicable to the Operator in its performance of processing services on behalf of the District pursuant to this Operator Addendum; and
- Section 1.2 In connection with the ELB Services, specifically, check elimination (online check and internet bill payment) services available at a Customer's financial institution, and the District's related duties as described in the Processing Agreement, Operator agrees to:
- (1) Process payments and the relevant data associated with the payment as soon as reasonably possible after the funds and relevant data have been transmitted by Central Bank to the Operator on behalf of the District;
- (2) To verify the Customer's relevant data prior to conversion to an electronic transaction;
 - (3) Notify Central Bank as soon as reasonably possible if the data file fails to post; and
- (4) Notify Central Bank in the event any Customer payment received is not credited to the applicable account.

ARTICLE II. GENERAL TERMS

- Section 2.1 *Term.* This Operator Addendum shall continue in force and effect so long as the Processing Agreement remains in force and effect unless (i) terminated by mutual written agreement of the District and the Operator or, (ii) the Operator is replaced by another operator pursuant to a new service agreement with the District.
- Section 2.2 *Modification.* This Operator Addendum shall be subject to change or modification only with the written mutual consent of the District and the Operator.
- Section 2.3 Severability. The provisions of this Operator Addendum are severable, and if any provision or part of this Operator Addendum or the application thereof to any person or circumstances shall ever be held by any court of competent jurisdiction to be invalid or unconstitutional for any reason, the remainder of this Operator Addendum and the application of such provision or part of this Operator Addendum to other persons or circumstances shall not be affected thereby.

Operator Addendum Page 2

IN WITNESS WHEREOF, the District and the Operator have executed this Operator Addendum in multiple counterparts, each of which shall be deemed to be an original, as of the date and year first written above.

Harris County Municipal Utility District #132	INFRAMARK, LLC.	
BY:	BY:	
Print Name & Title	Print Name & Title	
ATTEST BY:		
Name & Title		

Operator Addendum Page 3

PROCESSING AGREEMENT WITH CENTRAL BANK

WHEREAS, the District desires to have available from Central Bank, through third party vendors, (i) "Check Elimination Services" (online check and internet bill payment services available at a District's customer's financial institution) (the "ELB Services"); and

WHEREAS, the ELB Services are currently made available under a Third Party Electronic Payment Delivery Agreement ("TPE Agreement") between FiServ Solutions, Inc. ("FiServ"), and Central Bank; and

WHEREAS, in connection with the ELB Services, the District will assume certain obligations and authorize Central Bank to perform certain functions, as detailed herein; and

WHEREAS, the District acknowledges that Central Bank may offer the ELB Services through various third party vendors so long as the District's obligations with respect thereto will not differ from its obligations detailed hereinafter with respect to the ELB Services.

WHEREAS, District acknowledges that it has or will open a depository operating account or a non-interest bearing checking account at Central Bank with a balance minimum to cover return items prior to the commencement of the ELB Services.

NOW, THEREFORE, in consideration of the representations, promises, covenants and obligations contained herein, the receipt and sufficiency of such consideration being hereby acknowledged, the parties hereto agree as follows:

ARTICLE I. DELIVERY OF DOCUMENTS

SECTION 1.1 Delivery. The District shall deliver to Central Bank original executed copies of each of the following documents as soon as possible following the execution of this Processing Agreement by the District:

- (a) This Processing Agreement;
- (b) Operator Addendum; and
- (c) Board of Directors' Resolution(s) certified by the Secretary of the District authorizing: the execution and delivery of this Processing Agreement and the provision of the names and specimen signatures of the individuals specifically authorized to act on behalf of the District in connection with matters arising under this Processing Agreement.

Until the documents listed in this Section 1.1 are delivered to the Bank, Central Bank has no obligation to perform ELB Services for the District under the terms of this Processing Agreement.

SECTION 1.2 The District to Furnish Documents. The District agrees to furnish Central Bank, from time to time, copies of all amendments of and supplements to, or otherwise current versions of all Board of Directors' resolutions modifying the resolutions affecting this Processing Agreement delivered to Central Bank pursuant to Section 1.1 hereof, and Central Bank is authorized to act on the most recent versions of the Board of Directors' resolutions provided to Central Bank until Central Bank receives a copy of any amendments, modifications and/or supplements to such resolutions.

ARTICLE II. EXPENSES

SECTION 2.1 Fees Paid to Central Bank. For the ELB Services, the District will pay to Central Bank the fees set forth in Schedule A — Processing Agreement District Fees attached to this Processing Agreement.

SECTION 2.2 Expenses Paid by the District. All expenses of the District incurred by the District in carrying out its responsibilities under this Processing Agreement shall be paid by the District, including but not limited to the following:

- (a) Taxes, if any, and any preparation of documents incidental or related to taxes; and
- (b) Legal, audit, and accounting expenses.

ARTICLE III. ELB SERVICES

SECTION 3.1 Instructions and Reliance. For purposes of this Processing Agreement, the term "Entries" shall have the meaning provided in the National Automated Clearing House Association Rules and shall also mean the data received from the District under this Processing Agreement from which Entries are prepared and processed. For purposes of this Processing Agreement, the term "instructions" means written directions given to Central Bank by or on behalf of the Board of Directors of the District, concerning the ELB Services Entries. Central Bank shall be deemed to have received instructions from the Board of Directors upon receipt of written directions (including receipt by telecopier, telegram, cable, facsimile or telex), which may be continuing directions adopted by the Board of Directors of the District or by a person listed in Section 3.2 of this Processing Agreement whom the Board of Directors shall have authorized to give the particular class of instructions in question. Different persons may be authorized in Section 3.2 to give instructions for different purposes, and instructions may be general or specific in terms; however, if instructions are given in general terms, and a dispute arises as to actions taken by Central Bank and reasonable reliance upon such instructions then, as between the District and Central Bank, any ambiguity in instructions shall be construed against the District.

SECTION 3.2 Authorized Individuals. The following individuals listed, as amended from time to time, are authorized to initiate, correct, and/or delete Entries related to the ELB Services and/or instruct Central Bank to take other actions with respect to the matters governed by this Processing Agreement. District may amend authorized individuals by providing Central Bank with a new list of authorized individuals signed by the District. Such amendment becomes effective upon receipt by Central Bank.

CHECKING ACCOUNT:	6009166	
AUTHORIZED NAME	AUTHORIZED SIGNATURE	PHONE NUMBER/EMAIL
1		
2		
3		
4		
5		

SECTION 3.3 *Duties of District.* In connection with the offering of ELB Services through Central Bank, the District agrees to perform certain functions:

In connection with check elimination services (online check and internet bill payment services available at a District's customer's financial institution), the District agrees:

- i. to maintain sufficient funds to effect electronic debits for the reversal of any payment;
- ii. to process payments and the relevant data associated with the payment as soon as reasonable possible after the funds and relevant data have been transmitted by Central Bank to the District;
- iii. to notify Central Bank as soon as reasonably possible if the data file fails to post; and
- iv. to notify Central Bank in the event any customer payment received is not credited to the applicable account.

SECTION 3.4 *Central Bank Authorization.* In connection with the ELB Services, the District hereby authorizes Central Bank to perform certain functions:

With respect to the check elimination services at a District customer's financial institution, Central Bank is authorized to and shall:

- i. provide a service that permits the on-line check vendor to convert a customer authorized debit payment from a paper transaction to an electronic ACH credit transaction to post to the District's account at Central Bank;
- ii. convert payment record information to an electronic posting file;
- iii. provide service providers deposit account and transaction information;
- iv. conduct general business pertinent to facilitate electronic delivery and settlement of ACH checks and/or payment records;
- v. accept receipt of the data file and ACH funds file; and
- vi. have authority related to deposits and reversibility of the ACH file and/or any transactions specific to online check and internet bill payment including, to receive ACH credits on behalf of the District from vendors and, in the event of a non-payment item, to debit the District's account for the prior deposit of such item.

ARTICLE IV. INDEMNITIES

SECTION 4.1 INDEMNITIES.

- (a) Subject to Sections 4.2 and 4.3 hereof and to the fullest extent allowed by law, the District agrees to defend, indemnify and hold harmless Central Bank, and its directors, officers, employees and/or agents ("Central Bank Indemnified Parties") from and against any and all claims, liabilities, demands, actions, suits, costs, fees, attorneys' fees, collection costs, court costs, expenses, losses, and damages of any and every kind arising out of, resulting from or attributed, directly or indirectly, to the District's breach of its obligations under this Processing Agreement.
- (b) Subject to Sections 4.2 and 4.3 hereof and to the fullest extent allowed by law, Central Bank agrees to defend, indemnify and hold harmless the District, and its directors, officers, employees and/or agents ("District Indemnified Parties") from and against any and all claims, liabilities, demands, actions, suits, costs, fees, attorneys' fees, collection costs, court costs, expenses, losses, and damages of any and every kind arising out of, resulting from or attributed, directly or indirectly, to Central Bank's breach of its obligations under this Processing Agreement.
- (C) Nothing contained herein shall be interpreted or construed as a waiver of the District's rights to governmental immunity.
- Section 4.2. *Damages*. Central Bank and District agree that each party will exercise reasonable care in the performance of their respective obligations under this Processing Agreement and that each party will comply with all applicable law and regulations. A party shall be liable only for loss due to its breach of its obligations under this Processing Agreement. Neither party, however, shall be liable for loss due to inaccurate or untimely information provided by the other.
- Section 4.3. Limitations of Warranties. EXCEPT AS PROVIDED IN THIS PROCESSING AGREEMENT, NEITHER CENTRAL BANK NOR DISTRICT MAKES ANY OTHER WARRANTIES, EXPRESS OR IMPLIED, INCLUDING WITHOUT LIMITATION, ANY WARRANTY OF MERCHANTABILITY OR FITNESS FOR A PARTICULAR PURPOSE. IN NO EVENT WILL EITHER PARTY BE LIABLE FOR INCIDENTAL OR CONSEQUENTIAL, SPECIAL OR EXEMPLARY DAMAGES RESULTING FROM THE PERFORMANCE OR NONPERFORMANCE OF ANY OF THEIR DUTIES HEREUNDER, WHETHER IN CONTRACT, TORT, OR OTHERWISE.

ARTICLE V. TERM AND TERMINATION

SECTION 5.1 Term. Except as provided in Section 5.2 hereof, this Processing Agreement is for a term of one (1) year from the Effective Date hereof. This Processing Agreement shall renew at the expiration of the initial term and shall renew automatically for additional one (1) year terms, unless not less than sixty (60) days prior to such expiration of the applicable term Central Bank or District shall have sent the other party written notice of its intention that this Processing Agreement should expire on such expiration of the applicable term. Notwithstanding the foregoing, and except as otherwise provided in this paragraph, either Central Bank or District may terminate this Processing Agreement on thirty (30) days prior written notice to the other party if a party fails, in any material respect, to comply with the terms of this Processing Agreement, unless the party in default remedies such default during the thirty (30) day period, or if such default cannot be remedied during such thirty (30) day period, the defaulting party takes reasonable steps to remedy such default during the thirty (30) day period, thereafter diligently and continuously continues its

efforts to remedy such default, and the defaulting party actually remedies such default within sixty (60) days of the original written notice of default to the defaulting party. Notwithstanding the foregoing, if either party shall cease doing business, or becomes insolvent or becomes a party to any bankruptcy or receivership proceedings, or makes an assignment for the benefit of creditors, then this Processing Agreement shall terminate immediately. In addition, if after the Effective Date of this Processing Agreement, any law, regulation, or ordinance, whether federal, state, or local, becomes effective which substantially alters the ability of either party to perform hereunder, the applicable party shall have the right to terminate this Processing Agreement upon thirty (30) days written notice to the other party. A party's decision not to terminate this Processing Agreement promptly after the occurrence of one of the aforementioned events does not constitute a waiver of such party's right to terminate this Processing Agreement at a later date. No termination hereunder or expiration of this Processing Agreement shall affect the rights or obligations of either party which may have arisen or accrued prior to such termination or expiration. Upon termination, the rights and obligations of the parties hereunder will cease, excepting only the rights of each party with respect to any breach of this Processing Agreement by the other party prior to the effective date of the termination.

SECTION 5.2 Termination of ELB Services Due to Change in Contractor. If the contractor (operator) no longer provides monthly billing and collection services for the District, and the District, or a third party providing monthly billing and collection services for the District, does not have an agreement with Central Bank for Central Bank to make the ELB Services available to the District, then either party may terminate this Processing Agreement with regard to the ELB Services by giving the other party sixty (60) days written notice.

ARTICLE VI. CONSULTATION AND RELIANCE

SECTION 6.1 *Reliance on Instructions*. Central Bank shall not be liable and shall be fully protected in relying upon any instructions or other communication that Central Bank receives from an individual who is authorized to act on behalf of the District.

ARTICLE VII. MISCELLANEOUS

- SECTION 7.1 Entire Agreement. The Processing Agreement, together with Central Bank's operating procedures and the documents delivered as specified in Section 1.1 hereof constitute the entire agreement between the parties hereto with respect to the subject matter discussed.
- SECTION 7.2 Amendments. This Processing Agreement shall not be modified or amended without mutual consent, which must be evidenced by an instrument in writing executed by each party hereto, or by their respective successors or permitted assigns.
- SECTION 7.3 *Captions.* The captions in this Processing Agreement are included for convenience of reference only and shall in no way define or limit any of the provisions hereof or otherwise influence their construction.

SECTION 7.4 *Severability.* If any provision of this Processing Agreement is or becomes invalid under any applicable statute or regulation or is held invalid by a court of competent jurisdiction, such invalidity shall not affect any other provision of this Processing Agreement that can be given effect without the invalid provision, and, to this end, the provisions hereof are declared severable.

SECTION 7.5 *Notices*. Notices or consents of any kind required or permitted under this Processing Agreement shall be in writing and shall be deemed duly delivered if delivered in person or if mailed by certified mail, return receipt requested, postage prepaid, or sent by telex, fax or courier, properly addressed to the appropriate party as follows:

If to the District:

DISTRICT: Harris County Municipal Utility District #132
ADDRESS: 2002 West Grand Parkway North STE 100

CITY & ZIP: Katy, TX 77449 PHONE: 281-579-4500

TELECOPY:

CONTACT NAME: Allen Jenkins

If to Central Bank:

Central Bank
Public Funds Department
11201 Clay Road
Houston, TX 77041

Attention: Christin Yokubaitis Phone: 832-782-5249 Public Funds Department: Phone: 832-782-5245

or to such other address or to the attention of such other individual as shall be specified by the respective parties hereto by written notice given in the manner provided above.

SECTION 7.6 Applicable Law. This Processing Agreement shall be deemed to have been executed in the State of Texas, and the laws of the State of Texas shall govern the construction of this Processing Agreement and the rights and remedies of the respective parties hereto.

SECTION 7.7 Enforcement and Waiver. Each party hereto shall have the right at all times to enforce the provisions of this Processing Agreement in strict accordance with the terms hereof, notwithstanding any conduct or custom on the part of such party in refraining from so doing at any time or times. The failure of a party hereto at any time or times to enforce its rights under such provisions, strictly in accordance with the same, shall not be construed as having created a custom in any way or manner contrary to specific provisions of this Processing Agreement or as having in any way or manner modified or waived the same, nor shall such forbearance give rise to any estoppel against the strict enforcement of such provisions in the future.

SECTION 7.8 *Counterparts.* This Processing Agreement may be executed in one or more counterparts, each of which shall be deemed to be an original, and all of which together shall constitute but one and the same instrument.

SECTION 7.9 *Effectiveness.* This Processing Agreement shall take effect on the Effective Date following mutual execution.

SECTION 7.10 Arbitration.

- (a) Upon the request of any party hereto, whether made before or after the institution of any legal proceeding, any action, dispute, claim or controversy of any kind (e.g., whether in contract or in tort, statutory or common law, legal or equitable, or otherwise), now existing or hereafter arising between the parties (including their respective officers, directors, employees, agents, insurers, affiliates, any person in privity with them and any other representative), in any way arising out of, pertaining to or in connection with this Processing Agreement ("Disputes"), may be resolved by binding arbitration in accordance with the terms of this Section.
- (b) Unless the parties agree to an alternate binding arbitration procedure, all Disputes agreed to be resolved by binding arbitration shall be administered by the American Arbitration Association (the "AAA") in accordance with the terms of this Section, the Commercial Arbitration Rules of the AAA, and, to the maximum extent applicable, the Federal Arbitration Act (Title 9 of the United States Code) and/or the Texas General Arbitration Act (Texas Civil Practice and Remedies Code, Section 171.001, et seq.). In the event of any inconsistency between this Section and such statute and rules, this Section shall control. Judgment upon the award rendered by the arbitrators may be entered in any court having jurisdiction; provided, however, that nothing contained herein shall be deemed to be a waiver by Central Bank of the protections afforded to it under 12 U.S.C. § 91 or Texas Finance Code Section 31.008.
- (c) All statutes of limitation that would otherwise be applicable shall apply to any arbitration proceeding.
- (d) The arbitrators shall resolve all Disputes in accordance with applicable substantive law. Any arbitrator shall be knowledgeable in the subject matter of the Dispute. The arbitrators may grant any remedy or relief that the arbitrators deem just and equitable and within the scope of this Section. The arbitrators may also grant such ancillary relief as is necessary to make effective the award.
- (e) Arbitrators shall have the discretion to order a pre-hearing exchange of information by the parties, including, without limitation, production of requested documents, exchange of summaries of testimony of proposed witnesses, and examination by deposition of parties. All time limitations and all issues regarding conformation with discovery requests shall be decided by the arbitrator(s).
- (f) Each party agrees to keep all Disputes and arbitration proceedings strictly confidential, except for disclosures of information required in the ordinary course of business of the parties or by applicable law or regulation. Neither party nor any arbitrator may disclose the existence, content or results of any arbitration hereunder without the prior written consent of all parties.

SECTION 7.11 Chapter 2271 Verification

By signing and entering into this Processing Agreement, Central Bank verifies, pursuant to Chapter 2271, Texas Government Code, that Central Bank, including any wholly owned subsidiary, majority-owned subsidiary, parent company or affiliate of the same, does not boycott Israel and will not boycott Israel through the term of this Processing Agreement. The term "boycott Israel" in this paragraph has the meaning assigned to such term in Section 808.001 of the Texas Government Code, as amended.

SECTION 7.12 Anti-Terrorism Verification

Central Bank hereby represents and warrants that at the time of execution of this Processing Agreement neither Central Bank, nor any wholly owned subsidiary, majority-owned subsidiary, parent company or affiliate of the same: (i) engages in business with Iran, Sudan, or any foreign terrorist organization pursuant to Chapter 2270 of the Texas Government Code, or Subchapter F of Chapter 2252 of the Texas Government Code; or (ii) is a company listed by the Texas Comptroller pursuant to Sections 2270.0201 or 2252.153 of the Texas Government Code. The term "foreign terrorist organization" has the meaning assigned to such term in Section 2252.151 of the Texas Government Code.

SECTION 7.13 Energy Company/Firearms Verifications

By signing and entering into this Agreement, Central Bank verifies, pursuant to Chapter 2274 (as added by Senate Bill 19, 87th Legislature Regular Session) of the Texas Government Code, that it does not have a practice, policy, guidance, or directive that discriminates against a firearm entity or firearm trade association and will not discriminate during the term of this Agreement against a firearm entity or firearm trade association. "Discriminate against a firearm entity or firearm trade association" has the meaning assigned by Section 2274.001(3), Texas Government Code.

By signing and entering into this Agreement, Central Bank verifies, pursuant to Chapter 2274 (as added by Senate Bill 13, 87th Legislature Regular Session) of the Texas Government Code, that it does not boycott energy companies and will not boycott energy companies during the term of this Agreement. "Boycott energy company" has the meaning assigned by Section 809.001 of the Texas Government Code.

IN WITNESS WHEREOF, the parties hereby have respective officers designated below as of this	caused this instrument to be executed by their, 20
Harris County Municipal Utility District #132	Central Bank
#132	BY:
BY:	
Signature	
	Christin Yokubaitis, Senior Vice President
Print Name & Title	Cilistii Tokubaitis, Jelioi Vice Fresidelit

<u>SCHEDULE A — Processing Agreement</u> <u>DISTRICT FEES</u>

ELB Vendor Services One-Time ELB Entries Fee ◆ Check Elimination Vendor Return Item \$7.50





Harris County MUD 132
Operations Report for the month of
November
12/15/2022

Allen Jenkins Senior Account Manager

Executive Summary

Previous Meeting Action Item Status

Item	Location	Description	Status

Current Items Requiring Board Approval

Request	Location	Description	Est. Cost
SB 3	Dist. Area	Legislative change requiring a one-time notice regarding extreme weather emergencies (English & Spanish) by 1/31/2023	
AVR/Central Bank	Dist. Area		

Compliance Summary

- Water Distribution -- Monthly Bacteriological Samples were taken throughout the district. All came back compliant (no coliform found; no E. coli found).
- Current Annual Avg. CL2 Res. = 2.22 Mg/l
- Wastewater Collection compliant

Operations Summary:

- Potable Water Production
- Total water Billed for the month 26,405,000
- Total water Pumped for the month 28,984,000
- Accountability 92.8%
- Potable Water Distribution
- Repaired 2 water line leaks throughout the district

- Replaced the air line on HPT 2 & 3 at WP # 1
- Performed well testing on both wells
- Sanitary Sewer Collection
- Ordered degreaser for sewer lines throughout the district
- Cleaned LS # 1 & 2 per PM schedule
- Sewer stoppage at 19511 Suncove
- Cleaned sewer line at 8734 Pines Place
- Builder Services / Inspection
- Customer Care
- Delinquent letters mailed 101 on 11/7
- Delinquent Tags Hung 40 on 11/22
- Disconnects for non-Payment 16 on 11/28
- There are no accounts for Consideration to write offs this month.
- There are eight accounts for Consideration to send to Collections this month totaling \$852.57

OPERATIONS REPORT H.C.M.U.D. NO. 132 FOR THE MONTH OF November 2022



OPERATIONS EXPENSES:			November 2022	6 MONTHS YTD
BASIC OPERATIONS			\$11,562.50	\$70,223.00
POSTAGE, MAILING, COPIES, ETC.			3,689.27	24,804.52
WATER TAPS NO.	1 RESIDENTIAL, 0	COMMERCIAL	825.00	1,575.00
SEWER TAPS NO.	0 RESIDENTIAL, 0		0.00	50.00
WATER PLANT MAINTENANCE	, -		15,237.40	108,573.84
WATER LINE MAINTENANCE			15,181.77	293,056.27
SEWER LINE MAINTENANCE/DRAIN	IAGE DITCH		6,580.96	45,590.34
TEMPORARY METER			0.00	0.00
BUILDER LOT INSPECTION			0.00	0.00
LIFT STATION MAINTENANCE			14,397.12	73,000.15
ADMINISTRATIVE			190.34	2,285.27
CREDIT MEMO			0.00	0.00
<u></u>			0.00	0.00
TOTAL AMOUNT INVOICED			\$67,664.36	\$619,158.39
MAINTENANCE COSTS FOR LIFT OF		1	¢44.400.04	ΦΕΖ C4Z CO
MAINTENANCE COSTS FOR LIFT ST	TATION NUMBER	<u> </u>	\$11,182.64	\$57,647.62
BUILDER DAMAGES	CURRENT	30-60 DAYS	60-90 DAYS	OVER 90 DY
	Φ			*
A-1 NDT OILFIELD SERVICES	\$0.00	\$0.00	\$0.00	\$4,139.37
AMERICAN UTILITY COMPANY	\$0.00	\$0.00	\$0.00	\$3,593.23
JOSLIN CONSTRUCTION	\$0.00	\$0.00	\$1,452.32	\$0.00
OSCAR GUZMAN	\$0.00	\$0.00	\$0.00	\$1,793.02
STORM-TEK	\$0.00	\$0.00	\$0.00	\$16,677.51
TACHUS	\$0.00	\$0.00	\$103.28	\$0.00
TETRA TECH	\$14,628.74	\$0.00	\$0.00	\$5,607.32
WEBBER LLC	\$0.00	\$0.00	\$0.00	\$0.00
TAP ACTIVITES				
WATER TAP FEES	0 RESIDENTIAL, 0		\$0.00	\$3,000.00
SEWER TAP FEES	0 RESIDENTIAL, 0		0.00	\$300.00
OTHER FEES/TEMP MTR	0 RESIDENTIAL, 2	COMMERCIAL	570.00	\$1,670.00
ASSESSMENT FEES/BUILDER DEPO			0.00	\$2,000.00
ENDING NUMBER OF WATER CONN	NECTIONS RESIDE	ENTIAL		1743
ENDING NUMBER OF WATER CONN		ERCIAL		209
ENDING NUMBER OF SEWER CONI	NECTIONS			1860
WATER BILL RECEIVABLES				
30 DAY				\$31,981.64
60 DAY				6,400.34
90 DAY				6,173.95

WATER PLANT OPERATIONS:

	BEGINNING	ENDING	GALLONS	GALLONS
TOTAL WATER PUMPED	10/28/2022	11/30/2022	28,984,000	223,887,000
AMOUNT FLUSHED & WATER BREA	KS & 151 Interconi	nect	493,000	9,941,750
AMOUNT BILLED			26,405,000	202,813,000
ESTIMATED INTERCONNECTION US	SAGE THIS PERIO	D FROM 152	0	0
PERCENT BILLED VS. PUMPED (INC	CLUDES INTERCO	NN)	92.80%	95.03%
GALLONS COMMERCIAL, APARTME	NTS, IRRIGATION		11,874,000	69,060,000
GALLONS RESIDENTAIL			14,531,000	138,989,000

HARRIS COUNTY MUNICIPAL UTILITY DISTRICT NO. 132 MAJOR MAINTENANCE SUMMARY November 2022



LIFT STATION MAINTENANCE

1. Cleaned Lift Station 1 on September 21, 2022 per preventative maintenance schedule.

Cost: \$8,087.48

2. Cleaned Lift Station 2 on October 6, 2022 per preventative maintenance schedule.

Cost: \$1,434.67



SEWER LINE MAINTENANCE

1. Ordered degreaser for the sewer mains on November 10, 2022.

Cost: \$1,356.04

2. Jet the sanitary sewer main at 19511 Suncove on November 3, 2022 to remove blockage.

Cost: \$1,634.81

3. Removed heavy grease from the sanitary sewer line at 8734 Pines Place while attempting to televise on November 4, 2022.

Cost: \$1,857.52



WATER LINE MAINTENANCE

1. Exposed, removed and replaced the leaking service line at 20014 Atasca Villas on October 27, 2022. Backfilled and cleaned the area.

Cost: \$1,671.66

2. Dug up, lowered the sewer stack pipe and replaced the meter box at 18926 Atasca Oaks on November 2, 2022.

Cost: \$1,367.42

3. Exposed the meter and u branch at 19726 Sweetgum Forest on November 8, 2022 and relocated out of driveway. Connected meter, u branch and house lines, reset the meter box, backfilled and cleaned the area.

Cost: \$1,336.51

WATER PLANT MAINTENANCE

1. Replaced both air lines from the building to tanks 2 and 3 at Water Plant 1 on August 23, 2022.

Cost: \$3,410.00

2. Performed well performance testing and meter calibration certification at Well 2 and 3 at Water Plant 1 on October 31, 2022.

Cost: \$1,320.00



ADMINISTRATIVE MAINTENANCE

1. There are no major maintenance items to report this month.



TX DOT Repairs

HARRIS COUNTY MUNICIPAL UTILITY DISTRICT NO. 132 HISTORICAL MAJOR MAINTENANCE SUMMARY Nov-22

DESCRIPTION	COST
INSTALLED SECURITY SYSTEM	\$1,680.12
REPAIR LEAK ON PO4 PUMP REPLACED BP3 OVERLOAD RELAY	\$685.36 \$740.74
REPLACED MERCOID SWITCH	\$975.87
REPLACED AIR LINE	\$600.49
INSTALLED WELL LOANER MOTOR	\$1,320.2
REPAIRED WELL 1	\$53,468.64 \$1,007.20
INSTALLED WIRELESS PHONE SERVICE	\$741.00
WIRED IN BOOSTER PUMP 1	\$549.83
INSTALLED ALTITUDE GAUGE	\$591.72 \$3,424.14
INSTALL AUTO DIALER LOANER	\$942.30
CLEAN GST 1	\$15,892.56
REPAIRED ATS	\$4,949.32 \$550.00
REPAIRED ALTO DIALER	\$1,615.3
REPLACED SOIL AND SEED	\$1,354.62
REMOVED MANWAY	\$546.88
CLEANED THE GST AND HPT	\$2,254.55 \$727.55
CONNECTED AIR COMPRESSOR TO HPT	\$1,504,71
REMOVED MANWAY	\$559.50
REPAIRED BLEACH LINE	\$667.10
CLEANED THE GST	\$4,770.49
CLEANED GST AND HDT	\$769.9° \$6.234.49
REPLACED BP CONTACTS & WP2	\$6,923.54
REMOVED MANWAY	\$671.69
CLEANED THE GST	\$1,782.73
	\$42,445.70 \$559.80
CLEANED GST 1 HPT 1 AND 3	\$3.054.3
CLEANED WELL CONTACT	\$908.20
	\$624.88
	\$873.74 \$1,357.94
REPLACED BATTERIES	\$585.43
REINSTALLED MANWAY	\$891.83
REPLACED MANWAY GASKET	\$858.36
	\$836.65 \$5.101.70
REINSTALLED MANWAY	\$582.67
REPLACED AIR CONDITIONER	\$1,117.29
REPLACED AIR COMPRESSOR BELT	\$2,257.20
REPLACED BP2 PACKING	\$647.68 \$613.61
	\$10.621.00
REPLACED AIR RELEASE VALVE	\$579.3
	\$29,801.20
	\$877.35 \$2.400.00
DEDLACED BLEACH PUMP	\$1,031.9
INSTALLED BACKUP BLEACH PUMP	\$2,400.00
REPLACED SOIL FROM BLEACH LEAK	\$2,453.95
	\$732.37
CALIBRATE PLC	\$2,878.74 \$1,274.35
	\$1,210.00
REPLACED GENERATOR BATTERIES	\$1,147.0
REPLACED BP4MOTOR	\$17,385.50
REPAIRED GENERATOR EXHAUST	\$3,755.30 \$1,949.24
	\$617.1
REPAIRED BULK HEAD	\$508.83
BYPASSED CONTROLS AND ADJUSTED SOFT START	\$1,923.82
REPAIR LANSCAPE/SPRINKLER	\$2,725.80 \$1,263.71
	\$1,014.2
REPLACED WELL TIMER	\$1,652.09
REPLACED HPT1 AIR LINE	\$1,344.57
REPLACED JACKET HEATER	\$1,918.1 \$1,004.1
WELL TESTING	\$1,430.00
PRESSURE WASH AND CLEAN	\$3,244.13 \$1,218.28
REPLACED PHASE MONITOR REPLACED BLEACH TANK METER	\$1,218.28 \$1,660.08
REPAIRED THE GATE	\$3,003.00
REPLACED THE A/C SOLENOID VALVE	\$1,693.16
WELL TESTING PERLACED AIR LINES	\$660.00 \$3.410.00
TOTAL	\$292,608.18
	REPLACED ARE LINE REPLACED BY CONTACTS WASHED AND CLEANED HYT WASHED AND CLEANED WASHED W

	WATER PLANT #2	
REPAIR DATE	DESCRIPTION	COST
Jan-15	INSTALLED SECURITY SYSTEM	\$1,321.6
Jan-15	REPLACED HPT PRESSURE SWITCH	\$716.8
Feb-15	REPLACE VENT SCREEN ON GST 2	\$523.3
Apr-15	TIGHTENED WELL PHASE CONNECTIONS RESET SOFT START	\$566.7 \$1.287
	REPLACED BOOSTER PUMP 2 BREAKER	\$5,977.5
Aug-15	REPLACED WELL MOTOR	\$32,302,6
	REMOVED MANWAY	\$538.0
Oct-15	REPAIRED WELL METER CLEANED HPT	\$4,364.8 \$815.3
Feb-16	REPAIRED BOOSTER PUMP MOTOR 1	\$4 199 5
	REPLACED GENERATOR TRANSFER SWITCH	\$18,063.2
	REPLACED OVERLOAD BLOCK	\$1,039.5
	ANNUAL WELL TEST PULLED BOOSTER PUMP MOTOR 3	\$550.0 \$517.2
	DEWIRED AND WIRED BP MOTOR 3	\$1,493.6
	REPAIRED BP MOTOR 3	\$5,696.2
	REPLACED HPT PROBES	\$967.5
Jan-17	PULLED BP2 MOTOR	\$1,196.5
Heb-1/	REINSTALLED BP MOTOR 1 INVESTIGATED GENERATOR TRANSFER	\$3,631.6 \$559.1
Aug-17	CHECKED IN WATER PLANT 1 AND 2	\$509.7
Sep-17	REINSTALLED MANWAY	\$615.
Nov-17	CLEANED AND REINSTALL MANWAY GST 2	\$1,103.2
Sep-17	VACTORED AND CLEANED GST	\$3,995.0
	INSTALL/REMOVE TEMP WIRING REPLACE CHEMICAL ROOM BREAKER	\$577.6 \$716.3
	INSTALLED LOANER BREAKER	\$1.742.5
Apr-18	REPLACED BOLTS ON SECURITY LIGHT POLE	\$846.7
May-18	PUCHASED CONTROL TRANSFORMER	\$4,790.7
	REPLACED BOOSTER PUMP 3 STARTER	\$4,232.
Aug-18	REPLACED SITE GLASS AND SUPPORTS REPLACED BP MOTOR 1	\$736.1 \$5.992.1
	REPAIR BP2	\$5,041.6
Nov-18	REPLACED 12" GATE VALVE	\$3,749.
	INSTALLED LEVEL TRANSDUCER	\$1,146.4
	REINSTALLED MANWAY	\$1,063.4
	SET GST CONTROLS REPLACED WELL MOTOR CONTACTS	\$612.6 \$1,637.4
	PLIRCHASED AIR RELEASE VALVE	\$2,490
Mar-19	REINSTALLED GST 2 MANWAY	\$859.6
Mar-19	GLEANED GST 2	\$4,950.0
	CLEANED AIR RELEASE VALVE	\$951.3
May-19	REPLACED TIMER REPLACED BLEACH PUMP	\$1,015.8 \$2,400.0
	REPLACED LEAKING BLEACH PIPE	\$617.
Jul-19	INSTALLED BACKUP BLEACH PUMP	\$2,400.0
	INSTALLED BACKUP BLEACH PUMP	\$2,400.0
	ADJUSTED MILTRONIICS REPAIR AIR RELEASE VALVE	\$1,123.3 \$543
	REPAIR AIR RELEASE VALVE REPAIRED LIGHTS/SECURITY	\$643.1 \$840.0
Feb-20	REPAIRED AIR RELEASE VALVE	\$3,462.
Mar-20	REPLACED BLEACH PUMP TUBE	\$873.5
	INSTALL SURGE PROTECTION	\$2,964.0
Mar-20	REPAIR LIGHTS REPLACED GST LEVEL GAUGE	\$1,576. \$3,365.0
	REPLACED GST LEVEL GAUGE REPLACED GENERATOR BATTERIES	\$3,305.6
	REPLACED LED LIGHTS	\$1,452.5
	INSTALL ISOLATION VALVE HPT	\$1,182.5
	INSTALL DRAIN LINE/REPAIR PACKING	\$1,363.2
	PRESSURE WASHED HPT 2	\$1,565.3
	REPLACED GATE VALVE BOLTS BP2 REPLACED AIR CONDITIONER	\$2,066.6 \$1,656.5
	PULLED BP2	\$1,441.3
Apr-22	REPLACED BOOSTER PUMP 2	\$34,199.0
	REPLACED AIR RELEASE VALVE	\$6,532.0
Aug-22	REPAIRED GENERATOR REPLACED BOOSTER PUMP 2 MOTOR	\$2,701.6 \$1,568.9
	WELL TESTING	\$660.0
	TOTAL	\$215,359.

REPAIR	LIFT STATION #1	
DATE	DESCRIPTION	COST
	INSTALLED SECURITY SYSTEM	\$1,288.0
Jan-15	REPLACED GENERATOR BATTERIES RESET GENERATOR ANNUCIATOR	\$667.0 \$610.5
	RESET LIFT PLIMP 3	\$1,482.4
Inn-16	MONITORED LIFT STATION	\$3,005.9
Feb-16	FABRICATED PANEL	\$830.6
Apr-16	INSTALLED BATTERY CHARGER	\$555.1
Apr-16	DERAGGED LIFT PUMPS	\$2,080.8
May-16	REPLACED NATURAL GAS LINE	\$1,130,4
Jun-16	MODIFIED CHECK VALVE	\$756.5
Jun-16	REINSTALLED LP3	\$1,629.1
Jul-16	CLEANED LIFT STATION	\$28,429.5
Aug-16	CLEANED LP 1	\$1,402.6 \$2,012.4
Aug-16	CLEANED BOTH LPS PURCHASE LIFT PUMPS	\$85,987.5
	PULL AND CLEAN LIFT PUMPS	\$1,903.7
Aug-16	INSTALL LP 3	\$1,280.7
Sep-16	REPLACED BREAKERS AND OVERLOADS	\$6,292.4
Jul-17	PULL AND CLEAN LP 1 AND 2 CLEANED LIFT STATION AFTER HURRICANE	\$918.1
Aug-17	CLEANED LIFT STATION AFTER HURRICANE	\$9,682.8
Aug-17	REPLACED RELAYS	\$601.4
Sep-17	REPLACED VENT	\$2,133.5
	REPLACED GENERATOR BATTERIES	\$1,091.7
Feb-18	PULLED AND CLEANED LIFT PUMPS	\$1,112.3
lun-18	PULLED AND CLEANED LIFT PUMPS	\$847.7
	PULLED AND CLEANED LIFT PUMPS	\$955.0
Aug-18	REAPRIED GUIDE RAILS	\$1,067.0
	PULL LP2	\$1,102.0
Oct-18	REPLACE DAMPENER	\$916.2
Oct-18	CLEANED LIFT STATION	\$5,459.6
Nov-18	REPLACED SURGE PROTECTION	\$1,088.4
Oct-18	INSTALLED CONTROL PANEL EXHAUST FAN	\$2,303.9
	REPAIRED RAILS	\$2,661.1
	INSTALLED SOFT START REPAIRED LIFT PLIMP 2	\$2,792.4 \$17.500.5
	REPAIRED LIFT PUMP 2 WIRED IN AND TESTED LP2	\$17,500.5 \$566.8
Jan-19	PULLED LP 1	\$989.5
Dan 19	PURCHASED GUIDE RAIL BRACKET	\$825.0
Anr.10	REPAIRED LP 1	\$18,168.4
Apr-18	REPAIRED MIXER PUMPS	\$1.531.6
Apr-19	PULL LP 3	\$516.4
May-19	CLEANED LIFT STATION DUE TO GREASE	\$25,808.1
Jun-19	REPLACED GENERATOR BATTERIES	\$643.6
Aug-19	REPLACED LP3 CONTACTS	\$1,722.8
Oct-19	PULL LP 2 WIRE IN AND TEST LP2	\$1,053.7 \$1,071.0
	WIRE IN AND TEST LP2 PICK UP/DELIVER MIXERS	\$1,071.0 \$536.0
	REPAIRED LP2 CHECK VALVE	\$2,761.3
Dec-19	ADDITIONAL LS CLEANING	\$2,761.3
	REPAIRED GUIDE RAIL	\$5,824.5
Mar-20	REPLACE AUTO DIALER KEYPAD	\$1,622.7
	PURCHASED/INSTALLED MIXERS	\$22,241,9
Apr-20	CLEANED LIFT PUMPS	\$1,176.3
Apr-20	REPAIRED 2" AIR RELEASE VALVE	\$509.1
May-20	DEWIRED LP 1	\$1,186.2
May-20	PULL AND CLEAN LP 1 AND 2	\$1,182.9
May-20	INSTALL SPARE LP CLEANED CHECK VALVE 1	\$1,075.1 \$1,279.0
Jun-20	CLEANED CHECK VALVE 1 REPAIRED LP 1	\$1,279.0 \$24,109.3
Aug-20	INSTALLED RENTAL GENERATOR	\$10,441.8
Sep-20	REPLACED FLOATS	\$1,184.2
Oct-20	REPLACED MISSING GENERATOR CABLES	\$1,703.3
Nov-20	PULLED AND DELIVERED MIXERS TO SHOP	\$1,587.5
Dec-20	CLEANED LS	\$8,764,3
Jan-21	GENERATOR RENTAL	\$9,026.5
Jan-21	CLEANED LS	\$10,369.0
Feb-21	SET UP/TAKE DOWN GENERATOR	\$1,386.5
Apr-21	GENERATOR RENTAL	\$15,552.9
	CLEANED LS	\$17,577.9
May-21	CLEANED LS ANNUAL ELECTRICAL PM	\$9,294.9 \$1,059.4
Apr-21	ANNUAL ELECTRICAL PM	\$1,059.4 \$8,023.4
lue 21	GENERATOR RENTAL GENERATOR RENTAL	\$4,011.7
Mor 21	GENERATOR RENTAL	\$4,011.7
	INSTALLED NEW VED LP 3	\$5,023.4 \$5,473.6
	DEWIRE AND PULL LP3	\$1,014.0
Jul-21	CLEANED LS	\$9.270.7
Aug-21	GENERATOR RENTAL	\$8,023.4
Aug-21	CLEANED AND REPAIRED GUIDE RAILS	\$2,750.0
Sep-21	GENERATOR RENTAL	\$4,217.9
Sep-21	CLEANED LP1 CHECK VALVE	\$1,457.5
Aug-21	REPLACED LIGHT BULBS	\$1,770.1
Sep-21	CLEANED LS	\$6,050.8
Oct-21	REPLACED CHECK VALVE 1	\$5,678.5
Nov-21	CLEANED LS	\$1,632.9 \$4,217.9
Oct-21	GENERATOR RENTAL CHECK ATS AND WIRE UP GENERATOR	\$4,217.9 \$1.619.5
	CHECK ATS AND WIRE UP GENERATOR GENERATOR RENTAL	\$1,619.5 \$2,367.1
Nov-21	GENERATOR RENTAL CLEANED CHECK VALVE 1	\$2,367.1 \$1.055.4
	REBUILT GENERATOR	\$33,643.7
Oct-21	GENERATOR RENTAL	\$4,011.7
	REPAIRED AUTO DIALER	\$1,264.4
Mar-22	PURCHASED TRACK MATS	\$6,628.6
	CLEANED LIFT STATION	\$17,282.9
Apr-22		
Jul-22	PULL AND CLEANED LP2	\$2,899.3
Jul-22	PULL AND CLEANED LP2 CLEANED LIFT STATION	\$2,899.3 \$8,849.3

	LIFT STATION #2	
REPAIR		
DATE	DESCRIPTION	COST
Apr-16 DERA	GGED PUMPS	\$1,392.9
Mar-17 INSTA	LLED NEW CABLE HOLDERS	\$1,073.9
	NED LIFT STATION	\$859.6
	DWER/TRANSFER SWITCH GLITCH	\$1,463.0
Oct-17 CLEA	NED ATS AFTER HURRICANE	\$582.8
Apr-18 PULL		\$715.11
Jun-18 REPL		\$12,164.00
	NED LIFT STATION	\$2,246.2
	ACED GENERATOR	\$37,950.00
	ACED LP2 IMPELLER	\$3,968.13
	ACED LP1 IMPELLER	\$3,982.4
	ACED LP 1 HANDLE	\$715.7
	NED LIFT STATION	\$2,020.8
	AND CLEAN LP1	\$563.9
Dec-19 UPDA		\$537.7
	NED LIFT STATION	\$1,573.3
Feb-22 REPL		\$1,375.2
	STIGATE CONTROLLER	\$1,666.3
	ACED FLOATS	\$2,129.4
	NED LIFT STATION	\$1,377.4
Mar-22 REPL	ACED HYDRO RANGER	\$3,583.7
TOTA	L	\$81.942.3

LIFT STATION #3				
DATE DESCRIPTION	COST			
DATE DISCRIPTION Jan-16 INSTALLED SECURITY SYSTEM FRH-16 REPARED LPI MM-18 REPARED LPI MM-18 REPARED LPI MM-18 REPARED LPI MM-19 REPARED LPI MM-19 TOLEMB DIFT STATON AUG-17 PULLED AND RESPECT LPS MM-17 CLEMBED FINSTATION AUG-17 PEPLACED POWER SUPPLY Sep-17 REPLACED POWER SUPPLY Sep-17 REPLACED POWER SUPPLY AQ-18 REPLACED ATS AQ-18 REPLACED ATS MM-18 RETURNED RESTATOR JM-19 BOWERD LY SET UP SYMPASS MM-18 RETURNED RESTATOR JM-19 BOWERD LY SET UP SYMPASS MM-18 RETURNED RESTATOR JM-19 BOWERD LY SET UP SYMPASS MM-18 RETURNED RESTATOR JM-19 BOWERD LY SET UP JM-19 BOWERD LY SET UP MM-19 CLEMBED UP STATON Sep-20 REPLACED GENERATOR MM-19 CLEMBED LIFT STATION NO-21 CLEMED LIFT STATION NO-21 CLEMED LIFT STATION	COST 51,311,01 5			
TOTAL	\$76,723.08			

AMERICAN PROPERTY OF THE PROPE					\$4,589.81 \$5,149.74 \$5,654.12 \$3,281.84	8 8519 REBAWOOD - C 2 20330 ATASCOCITA SHORES - I 3 20320 ATSCOCITA SHORES - C 8 8203 AMBER COVE - C 8 18918 TOWN CENTER - C	Oct-18 :
ADMINISTRATES AND SECURITION OF THE PROPERTY O						3 20327 ACAPULCO COVE - C 8 8222 AMBER COVE - C 8 8615 SUMMIT PINES - C 8 8519 RFRAWOOD - C	Sep-18 : Sep-18 : Sep-18 : Oct-18 :
ADMINISTRATION CONTROL SERVICE					\$12,704.48 \$2,266.60 \$2,579.92	B ATASCOCITA SHORES B 8306 BUNKER BEND - C B 20015 LEGEN OAKS - C	lug-18 i
ADMINISTRATION OF CONTROL AND ADMINISTRATION OF CONTROL ADMINISTRATION OF CONTRO	\$1,671.66 \$1,336.51		20014 ATASCA VILLAS - I	Oct-22	\$4,672.74 \$1,502.12 \$2,125.90	8 20228 SUNNY SHORES - C 8 20607 ATASCOCITA SHORES - C 8 7806 PINE GREEN - C	lug-18 : lug-18 : lug-18 :
ADMIT ADMITS ADM	\$1,343.22 \$4,223.16 \$4,633.36	\$: 19515 SANDY SHORE - I : 20218 ATASCOCITA SHORE - I : 6603 ATASCOCITA ROAD - C	Oct-22 Oct-22 Oct-22	\$3,458.34 \$7,779.47 \$2,620.43	8 20019 SWEETGUM FOREST - I 8 8739 PINES PLACE - C	Jul-18
ADMIT ADMITS	\$4,202.40 \$2,430.00 \$8,048.30 \$21,423.63		9009 FM 1900 - I 19615 HURSTWOOD - I 6920 FM 1960 - C 8751 FM 1960 - C	Sep-22 Sep-22 Jun-22	\$1,389.46 \$2,538.19	2 2020 3 HASCUCII A SHOKES - I 8 8735 PINES PLACE - I 8 8734 PINES PLACE - C 8 8750 FM 1980 E	Jun-18 : Jun-18 : Jun-18 : Jun-18 :
MATE ADMINISTRATES COST 1.00	\$8,048.30 \$4,258.01 \$3,230.46 \$4,202.40		2 8411 FM 1960 - C 2 21010 KINGS RIVER PT - I	Sep-22 Sep-22	\$1,868.61 \$4,686.21	8 8211 LAKE SHORE VILLA - I 8 8710 FM 1980	Jun-18 Jun-18
ADMIT ADMITS	\$6,765.96 \$1,437.32 \$2,174.74 \$8,048.30		8406 ATASCOCITA LAKE WAY - C 8602 FM 1960 - I 7914 TWELFTH FAIRWAY - I	Jul-22 Aug-22 Aug-22	\$1,923.14	B 19520 PINEHURST TRAIL - C B ATASCA OAKS FM 1960-C	May-18 / May-18 /
ADMIT ADDITION	\$10,187.16 \$1,213.94 \$10,013.36	5	8411 FM 1960 - C 34 KINGS RIVER COURT - I 8751 FM 1960 - C	Jun-22 Jun-22	\$3,145.69 \$4,227.35 \$3,541.21	3 20419 SPOUNWOOD - C 3 7814 TWELFTH FAIRWAY - C 3 8014 PINE CLIP - C	Apr-18 : Apr-18 :
ADDITION OF THE PROPERTY OF TH	\$9,969.80		: 8134 TWELFTH FAIRWAY - C : 20004 PINEHURST BEND - I	May-22 Jun-22	\$1,522.39 \$1,130.34	8 8019 REBAWOOD - C 8 8331 LAUREL LEAF - C 8 19918 EIGHTEENTH FAIRWAY - C	Apr-18 Apr-18 Apr-18
DATE ADDRESS OOT 16-20-20-20-20-20-20-20-20-20-20-20-20-20-	\$9,293.63 \$8,825.96 \$5,303.41 \$1,149.17 \$3,145.56		20319 ATASCOCITA SHORE - C 20319 ATASCOCITA SHORE - C 8107 REBAWOOD - C 16 KINGS RIVER COURT - I	Apr-22 Apr-22 Apr-22 Mau-22	\$4,431.94 \$3,431.57	0 0339 AT INSCULUTA LAKE WAY - C 8 8731 PINES PLACE - C 8 8214 SHOREGROVE - C 2 20503 ATASCOCITÁ SHORES - C	war-18 i Mar-18 i Apr-18 i Apr-18 i
DATE ADDRESS OOT 16-20-20-20-20-20-20-20-20-20-20-20-20-20-	\$6,496.32 \$3,636.70 \$2,580.40		20403 WOODSONG - I 8001 FM 1960 20927 ATASCOCITA POINT - I 19511 SANDY SHOPE	Mar-22 Apr-22 Apr-22	\$2,375.25 \$3,106.23 \$2,019.63	8 8726 TIMBER VIEW - C 8 8118 PINE GREEN - C 8 8603 SUMMIT PINES - C 8 8338 ATASCOCITA I APE WAY C	eb-18 eb-18
DATE ADDRESS OOT 16-20-20-20-20-20-20-20-20-20-20-20-20-20-	\$1,052.58 \$2,332.24 \$3,796.83		20278 IVY POINT CIRCLE - I 20010 EIGHTEENTH FAIRWAY - I 7436 FM 1960 EAST	Mar-22 Mar-22 Mar-22 Apr-22	\$3,666.96 \$605.33 \$3,448.57	8 8010 REBAWOOD - C 8 ATASCA OAKS HYDRANT 8 20015 LEGEND OAKS - C	Jan-18 Jan-18 Jan-18
DATE ADDRESS OOT 16-20-20-20-20-20-20-20-20-20-20-20-20-20-	\$5,805.67 \$1,751.43 \$3,559.63 \$1,655.06		: 2000 / ATASCA VILLAS - C 8003 PPINE CUP - I 6811 ATASCOCITA ROAD - I 7927 FM 1960 EAST - C	Mar-22 Mar-22 Mar-22 Mar-22	\$4,573.32 \$2,350.20	· ATASCA OAKS/KINGS PARKWAY - HYDRANTS 7 ATASCA OAKS/KINGS PARKWAY - HYDRANTS 7 8423 REBAWOOD - C 2 20419 ATASCOCITA SHORES	Dec-17 : Dec-17 : Dec-17 : Dec-17 :
DATE ADDRESS OOT 1.000 1.0	\$1,250.45 \$7,622.45 \$9.852.65				\$2,578.62 \$8,210.09	7 8410 BUNKER BEND - C 7 20430 PERRYOAK-C 7 KINGS PARKWAY - HYDRANT - 7 4TASCA OAKS - LIVYD AALT	Uct-17 Nov-17 Dec-17
DATE ADDRESS COST 16.25 16	\$4,076.94 \$6,328.65 \$1,655.06		8323 LAUREL LEAF - I 20246 ATASCOCITA LAKE - I 7927 FM 1960 EAST - C	Feb-22 Feb-22 Feb-22	\$1,507.52 \$9,362.10 \$2,079.00	7 8300 FM 1960 METER 7 8610 TIMBER VIEW - C	Jul-17 i
DATE ADDRESS OOF TOO STATE ADDRESS OOF TO STATE ADDRESS OF TOO STATE ADD	\$2,877.33 \$4,541.02 \$20,955.96		8306 BUNKER BEND - I 20015 SWEETGUM FOREST - C 20246 ATASCOCITA LAKE - I	Jan-22 Jan-22 Jan-22	\$3,143.95 \$1,668.37 \$7,316.28	7 8030 TWELFTH FAIRWAY - C	Oct-17
DATE ADDRESS OOF SALESTON SAL	\$1,055.27 \$1,963.90 \$17,056.33	:	8110 REBAWOOD - C 7041 FM 1960 E - C KROGER - INSTALL VALVE	Nov-21 Oct-21 Nov-21	\$1,493.69 \$2,539.85	7 8930 SHORE VIEW - C 7 8723 PINES PLACE - C	Oct-17
DATE ADDRESS OOT SALESTING	\$4,477.16 \$5,720.81 \$1,692.97		7927 FM 1960 EAST - C 7811 FM 1960 EAST - C 8114 REBAWOOD - I	Oct-21 Nov-21 Nov-21	\$1,036.75 \$10,216.71 \$2,266.92	20310 Arrow Cove Dr 2323 PERAWOOD - C	lug-17 :
DATE ADDRESS OOT SALESTING	\$4,143.90		19911 SWEETGUM FORET - C 8123 17TH GREEN - I	Sep-21 Sep-21	\$999.10 \$955.98	7915 DEATON - I	Jul-17
DATE ADDRESS OOT 1.00-19 2000 PRINTON C- 0 1.00-19 200	\$1,867.67 \$1,019.78 \$5,678.56		8727 FM 1960 - C 7130 FM 1960 - C 19300 W LAKE HOUSTON - C	Aug-21 Sep-21	\$577.50 \$17,811.55 \$11.438.22	MATERIALS FOR 16 VALVES	May-17
MAIN	\$5,161.89 \$3,075.58 \$1,148.58				\$1,692.04 \$1,118.25	7 7411 FM 1960 E 7 20323 SUNNY SHOPES - I	Jun-17
DATE ADDRESS OOST 5.228.77 5.209.67 5.	\$3,291.97 \$21,794.22 \$3,337.88	:	FM 1960 - 2594541 20214 ATASCOCITA I AKF - I	Jul-21 Aun-21	\$2,153.64 \$3.545.23	7 8811 PINE SHORES DR 7 20411 SPOONWOOD DR 7 8735 PINES PLACE DR - C	Jun-17 : Jun-17 : Jun-17 :
DATE ADDRESS OOST 1.00-19 2000 PRINTOVIA-C 1	\$1,430.00 \$4,963.47 \$2,648.97		FM 1960 - BURGER KING FM 1960 - PANDA EXPRESS	Jun-21 Jun-21	\$3,258.79 \$2,803.37 \$913.13	7 7815 MAGNOLIA COVE CT 7 8750 FM 1960 E	May-17 Jun-17
DATE ADDRESS COST Jun-19 ARTACOCTA TRACE - TA CAGO TO A STATE OF THE COST TO A STATE OF TH	\$1,266.71 \$1,193.96 \$3,852.26		FM 1960 - 2585563 8602 FM 1960	Jun-21	\$2,603.08 \$2,353.85 \$2,286.13	7 19510 SUNCOVE -C 7 8619 PINES PLACE - C 7 20335 ACAPUL CO COVE - I	Apr-17 Apr-17 May-17 May-17
DATE ADDRESS COST Jun-19 ARTACOCTA PACKE - C JUN-19 ARTA	\$1,112.56 \$1,237.80 \$2,598.11 \$2,840.96		20307 SUNNY SHORES - I 7126 FM 1960	Jul-21	\$6,007.08	7 20010 FAWN HOLLOW - C 7 8739 PINES PLACE - C 7 19928 EIGHTEENTH FAIRWAY - I	Mar-17 : Mar-17 : Mar-17 :
DATE ADDRESS COST Jun-19 ARTACOCTA PACKE - C JUN-19 ARTA	\$1,704.52	\$	7417 FM 1960 7811 LAKE MIST - C	May-21 May-21	\$2,705.39 \$735.54	20266 NY POINT - C 7 20266 NY POINT - C 7 8102 TWELFTH FAIRWAY - C 7 8319 I AUREL I FAE - C	ep-1/: Jan-17: eb-17: Var-17
Jun-19 2025 PERFONN-C C SET Jun-19 2015 PERFONN-C C SET JU	\$6,558.36 \$15,726.20 \$10,233.36 \$4,346.71		FM 1960 19211 W LAKE HOUSTON 7501 FM 1960	Apr-21 May-21 May-21	\$23,597.73	7 8406 ATASCOCITA LAKE WAY - C 9 7501 FM 1980 EAST - C 7 20006 LUCIA - I	Jan-17 Jan-17 Dec-16 eb-17
Jun-19 2025 PERFONN-C C SET Jun-19 2015 PERFONN-C C SET JU	\$4,616.04		8215 AMBER COVE - C 19240 W LAKE HOUSTON 7214 FM 1960	Mar-21 Mar-21 Mar-21 Apr-21	\$4,653.77 \$4,723.76	3 20331 ACAPULCO COVE - C 3 20332 ALLEGRO SHORES - C 77514 PINEHURST TRAIL - C	Dec-16 : Dec-16 : Jan-17
Jun-19 2025 PERFONN-C C SET Jun-19 2015 PERFONN-C C SET JU	\$14,305.99 \$1,155.64 \$3,425.63	\$	7625 FM 1960 E - C 8411 FM 1960 - C 7710 LAGO VISTA - I	Mar-21 Mar-21 Mar-21	\$3,515.75 \$2,094.02 \$4,720.61	6 6626 FM 1960 EAST - C 8 8111 PINE GREEN - C 8 7910 SEVENTEENTH GREEN - C	Nov-16 Nov-16 Dec-16
Jun-19 2025 PERFONN-C C SE Jun-19 2015 PERFONN-C	\$4,492.50 \$5,775.22 \$1,442.50		8722 TIMBER VIEW - C 8019 SEVENTEENTH GREEN - C 7806 MAGNOLIA COVE - I	Feb-21 Feb-21 Feb-21	\$3,400.30 \$2,748.21 \$1,653.26	8 8010 TWELFTH FAIRWAY - C 8 19918 SWEETGUM FOREST - C 8 20015 MAGNOLIA BEND - I	Nov-16 Nov-16 Nov-16
Jun-19 2025 PERFONN-C C SET Jun-19 2015 PERFONN-C C SET JU	\$2,915.18 \$2,994.38 \$1.893.58		20319 SPOONDWOOD - I 20110 ATASCOCITA LAKE - I 18918 TOWN CENTER - C	Dec-20 Jan-21 Feb-21	\$2,382.16 \$969.47 \$3,655.78	8 8122 TWELFTH FAIRWAY - C 8 20018 PINEHURST PLACE - C 8 6725 ATASCOCITA ROAD - C	Nov-16 : Nov-16 : Oct-16 :
Jun-19 2025 PERFONN-C C SET Jun-19 2015 PERFONN-C C SET JU	\$18,984.35 \$3,494.13	\$	8310 FM 1960 - C FM 1960 8311 ATASCOCITA LAKE - I	Oct-20 Oct-20 Nov-20	\$3,567.03 \$2,416.66	8 8115 PINE GREEN - C 8 20103 MAGNOLIA BEND - C 8 8322 SHOREGROVE - I	Oct-16 : Oct-16 :
Jun-19 2025 PERRYON-C Septiment	\$4,106.41 \$4,457.91 \$2,493.66 \$2,290.03		1 10016 SWEET GUM FUREST - C 1 8003 SEVENTEENTH GREEN - C 1 8002 TWELFTH FAIRWAY - I 1 8300 EM 1980 - C	Oct-20 Oct-20 Oct-20	\$3,078,73	8 8523 PINES PLACE - C	Sep-16
Jun-19 2025 PERPIYON-C SEPHENDEN SEPHENDE SEPHENDE SEPHENDE SEPHENDE SEPHENDE SEPH	\$9,852.50		20518 FOREST STREAM - C	Sep-20	\$1,962.85 \$2,270.74 \$1,115.74	8 8906 SHOREVIEW - I 8 8919 SHOREVIEW - I	ug-16 Sep-16 Sep-18
Jun-19 2025 PERPIYON-C SEPHENDEN SEPHENDE SEPHENDE SEPHENDE SEPHENDE SEPHENDE SEPH	\$3,330.52 \$6,813.24 \$9,314.38 \$5,203.91		20510 PERRYOAK - C 20338 ATASCOCITA SHORES - C FM 1960	Aug-20 Sep-20 Sep-20	\$6,193.83 \$2,703.02 \$3,782.50	8 7815 LAKE MIST COURT - I 8 19507 AUTUMN CREEK - C 9 20347 ACAPULCO COVE - C	May-16 Jul-16 Jug-16
Jun-19 2025 PERPIYON-C SEPHENDEN SEPHENDE SEPHENDE SEPHENDE SEPHENDE SEPHENDE SEPH	\$2,261.27		20510 RIVERSIDE PINES - C 8007 TWELFTH FAIRWAY - C 19298 W LAKE HOUSTON - I	Aug-20 Aug-20 Aug-20	\$664.23 \$1,042.55 \$2,037.52	8 8722 SUMMIT PINES - I 8 19511 NEHOC - I 8 7807 CHERRY PLACE CT - I	Jul-16 Jul-16 Jul-16
Jun-19 2025 PERFOYON-C C SET Jun-19 2015 PERFOYON-C C SET JUN-29 2015 PERFOYON-C C SET JUN-19 2015 PERF	\$3,219.16 \$1,600.83 \$3,048.76		19710 SWEET FOREST - I 20406 DAWN MIST - I 21102 ATASCOCITA PINES - C	Aug-20 Jul-20 Aug-20	\$5,925.15 \$2,039.37 \$7,138.91	8 8202 ARROW COVE - C 8 8015 SEVENTEENTH GREEN - C 8 19623 AUTUMN CREEK - C	Jun-16 Jul-16 Jul-16
Jun-19 MORT ADDRESS LOSS LOSS PERFORMAN - C SECOND PERFORMAN -	\$3,083.68 \$1,207.69 \$3,052.98		1 20080 SUNNY SHORES - C 1 7821 FM 1960 E - C 1 20246 ATASCOCITA LAKE - C	May-20 Jun-20 Jul-20	\$8,421.19 \$1,603.25	3 20323 ATASCOCITA SHORES - C 3 20003 PINEHURST PLACE - C 3 21222 ATASCOCITA PINES - C	May-16 : Mar-16 : May-16 :
Jun-19 MORT ADDRESS LOSS LOSS PERRYON-C SECURITY LOSS LOSS LOSS PERRYON-C SECURITY LOSS LOSS LOSS PERRYON-C SECURITY LOSS LOS	\$3,768.72 \$513.87 \$1,706.43		1 NOBLE RUN - I	May-18	\$716.40 \$2,986.82	8 19726 SWEET FOREST - I 8 8322 SHOREGROVE - I 8 ATASCA OAKS FV - C	Apr-16 May-16 May-16
Jun-19 2025 PERRYON-C C SET Jun-19 2025 PERRYON-C SET Jun-19 2025 PERRYON-C C SET Jun-19 2025 PERRYON-C SET Jun-19 2025 PERRYON-C C SET JUN-19 2025 PERRYON-C SET JUN-19 2025 PERRYON-C C SET JUN-19 2	\$1,679.26		19510 SWEETGUM FOREST - C 120410 PERRYOAK - I 18707 PINES PLACE - I	May-20 May-20	\$3,442.58 \$1,601.23	8 8300 FM 1980 EAS1 - C 8 19619 GAMBLE OAK - C 8 8202 SHOREGROVE - C	Mar-16 Apr-16
Jun-19 2025 PERPIYON-C SEPHINO SEPHI	\$3,466.06 \$1,961.91 \$8,874.93 \$3,317.36		8502 PINES PLACE - I 7811 TAMARRON COURT - C	Apr-20 Apr-20 May-20	\$3,280.48 \$2,097.78	2 20010 EIGHTEENTH FAIRWAY - I 8 8014 PINE CUP - I 2 20315A SUNNY SHORES - C 8 800 FM 1980 FAST - C	vov-15 : Jan-16 : Mar-16 :
March Marc	\$1,533.44		I 20507 FOREST STREAM - I	Apr-20 Apr-20	\$6,046.17 \$4,834.19	20510 RIVERSIDE PINES - C	eb-16
Jun-19 #2025 PERRYON-C Septiment	\$4,387.88 \$2,887.00 \$3,289.96 \$1,131.41		1 8503 PINES PLACE - C 1 20228 ATASCOCITS SHORES - C	Mar-20 Feb-20	\$2,102.09 \$556.01 \$1,959.73	5 20015 PINEHURST BEND - I 5 8230 MAGNOLIA GLEN - C	lug-15 :
Jun-19 #2025 PERRYON-C Septiment	\$8,899.16		8015 SEVENTEENTH GREEN - C 19503 ATASCOCITA SHORES - I 19907 PINEHURST TRAIL - I	Feb-20 Feb-20 Mar-20	\$4,903.00 \$2,936.31 \$2,225.98	5 20115 ATASCOCITA SHORES - I 5 8007 SEVENTEENTH GREEN - C	Dec-15 : Jan-16 :
DATE ADDRESS COST JULIS AND ACCES COST JULIS AND ACCES COST JULIS AND ACCES COST ACCES C	\$1,407.81		8247 MAGNOLIA GLEN - i	Mar-20	\$1,903.00 \$6.256.40	S 8218 AMBER COVE - I S 20014 FIGHTFENTH FAIRWAY - I	Jan-16 i Joy-15 :
DATE ADDRESS COST JULIS AND ACCES COST JULIS AND ACCES COST JULIS AND ACCES COST ACCES C	\$3,834.88 \$5,074.19 \$3,475.19 \$5,211.60				\$4,049.35 \$4,935.76	5 20006 LEGEND OAK - C 5 20339 ALLEGRO SHORES - C 5 20411 PERRYOAK - I	Nov-15 : Nov-15 : Dec-15 :
DATE ADDRESS COST June 5 (2025 PERRYON-C 5 SEA June 19 (2025 PERRYON-C 5 SEA June 19 (2025 PERRYON-C 6 SEA June 19 (2025 PERRYON-C 6 SEA June 19 (2025 PERRYON-C 6 SEA June 19 (2025 PERRYON-C 7 SEA JUNE 19 (2025 PERRY	\$3,494.87		20914 ATASCOCITA POINT - C 8423 ATSCOCITA LAKE WAY - C 20415 WOODSONG - I	Dec-19 Jan-20 Jan-20	\$2,556.33 \$1,568.42	19703 SWEET FOREST - C 5 20407 SUNNY SHORES - C 19515 GAMBLE OAK - C	Uct-15 Nov-15
DATE ADDRESS COST June 5 (2025 PERRYON-C 5 SEA June 19 (2025 PERRYON-C 5 SEA June 19 (2025 PERRYON-C 6 SEA June 19 (2025 PERRYON-C 6 SEA June 19 (2025 PERRYON-C 6 SEA June 19 (2025 PERRYON-C 7 SEA JUNE 19 (2025 PERRY	\$3,246.30 \$4,088.15 \$3,340.50 \$4,932.70		20266 IVY POINT - C 20123 SUNN Y SHORES - C 19514 SANDY SHORE - C	Dec-19 Dec-19 Dec-19	\$1,034.92 \$1,171.50 \$12.269.95	893U SHOREVIEW - C 6 8218 AMBER COVE - C 8 8022 TWELFTH FAIRWAY - C	Det-15 Det-15 Det-15
DATE ADDRESS COST June 5 (2025 PERRYON-C 5 SEA June 19 (2025 PERRYON-C 5 SEA June 19 (2025 PERRYON-C 6 SEA June 19 (2025 PERRYON-C 6 SEA June 19 (2025 PERRYON-C 6 SEA June 19 (2025 PERRYON-C 7 SEA JUNE 19 (2025 PERRY	\$2,893.00 \$27,052.51 \$8,828.33		PINE ECHO - C PINES PLACE - C 7011 FM 1960 - C	Oct-19 Oct-19 Nov-19	\$2,863.62 \$6.303.04	5 20319 ATASCOCITA SHORES 5 19606 HURSTWOOD - C 5 7807 BEAVER LAKE - C	Oct-15 Oct-15 Oct-15
DATE ADDRESS COST June 5 (2025 PERRYON-C 5 SEA June 19 (2025 PERRYON-C 5 SEA June 19 (2025 PERRYON-C 6 SEA June 19 (2025 PERRYON-C 6 SEA June 19 (2025 PERRYON-C 6 SEA June 19 (2025 PERRYON-C 7 SEA JUNE 19 (2025 PERRY	\$2,476.56 \$1,947.71 \$3,702.60		SUNNY SHORES - C 20230 ATASCOCITA LAKE - C 19619 PINE CLUSTER - C	Oct-19 Oct-19 Oct-19	\$3,068.52 \$5,227.53 \$5,442.06	6 8331 LAUREL LEAF - C 5 19523 AUTUMN CREEK - C 5 6300 FM 1960	Oct-15 Oct-15 Oct-15
DATE ADDRESS COST June 5 (2025 PERRYON-C 5 SEA June 19 (2025 PERRYON-C 5 SEA June 19 (2025 PERRYON-C 6 SEA June 19 (2025 PERRYON-C 6 SEA June 19 (2025 PERRYON-C 6 SEA June 19 (2025 PERRYON-C 7 SEA JUNE 19 (2025 PERRY	\$1,072.41 \$4,164.82 \$1.115.54		20403 WOODSONG - I 8026 TWEFLTH FAIRWAY - C 20700 ATASCOCITA SHORES - I	Oct-19 Oct-19 Oct-19	\$4,325.73 \$1,691.54 \$2,661.06	5 7710 HURST FOREST - C 5 8906 SHOREVIEW - I 5 19607 AUTUMN CREEK - C	Oct-15 Oct-15 Oct-15
March S007 Marc	\$3,996.46 \$5,173.78 \$1,468.25		8300 FM 1960 - 8603 PINES PLACE - C 19703 SWEETGUM FOREST -	Aug-19 Sep-19 Oct-19	\$11,368.97 \$1,182.14		
Mart	\$10,641.36 \$4,298.80 \$1,941.12	\$	8514 PINES PLACE - C 20111 EIGHTEENTH FAIRWAY - I	Aug-19 Aug-19 Aug-19	\$514.21 \$3,394.63 \$3,747.85	8315 SHORE GROVE - C 5 20543 ATASCOCITA SHORES - C 8723 PINES PLACE - C	Oct-15
MATE	\$3,212.52		18502 FM 1960 - C 18502 FM 1960 - C 18300 FM 1960 - C	Jul-19 Aug-19 Aug-19	\$7,911.10 \$1.788.86	8 8334 BUNKER BEND - C	Oct-15
DATE ADDRESS COST Jan-15 8627 PINES PLACE - C \$4.322.75 Jan-15 8627 PINES PLACE - C \$4.322.75 Jan-15 8627 PINES PLACE - C \$5.324 Jan-16 2003 EITERDEENTH FARWAY - C \$5.422.75 Jan-16 2003 EITERDEENTH FAR	\$2,899.79 \$2,832.29 \$5,084.61 \$2,641.50		1 7525 FM 1960 - I 1 8419 PINE SHORES - C	Jul-19 Jul-19 Jul-19	\$993.98	5 1003 HURST FOREST - C 5 19711 HURSTWOOD - C 5 20510 SUNNY SHORES - C	lug-15 Oct-15
ADMES ADMESS Land 12 (225 PERRYON - C S4	\$676.47		1 7211 ATASCOCITA ROAD - I 1 6803 ATASCOCITA ROAD - I 1 8307 LAUREL LEAF - I	Jun-19 Jun-19 Jun-19	\$1,263.90 \$2,727.43 \$993.98	5 19611 PINE CLUSTER - C 5 7903 DEATON - C 8 8003 HURST FOREST - C	Jul-15 Sep-15 Jug-15
ADMES ADMESS Land 12 (225 PERRYON - C S4	\$12,111.00 \$3,314.00 \$8,023.69 \$2,741.94	•	7711 PINE CUP -C 8019 SEVENTEENTH GREEN - C 20007 EIGHTEENTH FAIRWAY - I	Jun-19 Jun-19 Jun-19	\$3,967.68 \$6,434.08 \$10,293.06	6 PINE ECHO; PINE SHORES - I 5 20339 ATASCOCITA SHORES - C 6 CLEANED AND OPERATED VALVES	Jun-15 Jul-15 Jul-15
ADMES ADMESS Land 12 (225 PERRYON - C S4	\$2,789.52	,	8303 ACAPULCO COVE - I 8346 ATASCOCITA LAKE WAY - C DISTRICT AREA - METER TESTING	May-19 May-19 May-19	\$3,480.62 \$2,861.71 \$3,915.68	5 20422 PERRYOAK - C 5 8203 MAGNOLIA GLEN - I 5 20315 ARROW COVE - C	Jun-15 : Jun-15 : Jun-15 :
DATE ADDRES COST Jun-19 20026 PERRYON-C SE Jun-19 20072 FINES FALSE- C 54 200 PM Jun-19 20014 EMPRESHIT FARWAY - C 54 200 PM Jun-19 20073 FINES FALSE- C 54 200 PM Jun-19 20014 EMPRESHIT FARWAY - C 55 200 PM Jun-19 20074 FINES FALSE- C 55 200 PM Jun-19 20014 EMPRESHIT FARWAY - C 55 200 PM Jun-19 20074 FINES FALSE- C 55 200 PM Jun-19 20014 EMPRESHIT FARWAY - C 55 200 PM Jun-19 20074 FINES FALSE- C 55 200 PM Jun-19 20014 EMPRESHIT FARWAY - C 55 200 PM Jun-19 20074 FINES FALSE- C 55 200 PM Jun-19 20014 EMPRESHIT FARWAY - C 55 200 PM Jun-19 20074 FINES FALSE- C 55 200 PM Jun-19 20014 EMPRESHIT FARWAY - C 55 200 PM Jun-19 20074 FINES FALSE- C 55 200 PM Jun-19 20014 EMPRESHIT FARWAY - C 55 200 PM Jun-19 20074 FINES FALSE- C 55 200 PM Jun-19 20014 EMPRESHIT FARWAY - C 55 200 PM Jun-19 20074 FINES FALSE- C 55 200 PM Jun-19 20014 EMPRESHIT FARWAY - C 55 200 PM Jun-19 20074 FINES FALSE- C 55 200 PM Jun-19 20014 EMPRESHIT FARWAY - C 55 200 PM Jun-19 20074 FINE	\$1,271.58 \$5,779.41 \$4,448.33		18247 MAGNOLIA GLEN - I 18247 MAGNOLIA GLEN - I 18343 ATASCOCITA LAKE WAY - I 1KINGS PARKWAY-FM 1980	Mar-19 Apr-19	\$4,643.85 \$2,467.00	PINE ECHO; PINE SHORES - C KINGS RIVER; ATASCOCITA SHORES - I	Jun-15 Jun-15 Jun-15
DATE ADDRES COST Jun-19 20026 PERRYON-C SE Jun-19 20072 FINES FALSE- C 54 200 PM Jun-19 20014 EMPRESHIT FARWAY - C 54 200 PM Jun-19 20073 FINES FALSE- C 54 200 PM Jun-19 20014 EMPRESHIT FARWAY - C 55 200 PM Jun-19 20074 FINES FALSE- C 55 200 PM Jun-19 20014 EMPRESHIT FARWAY - C 55 200 PM Jun-19 20074 FINES FALSE- C 55 200 PM Jun-19 20014 EMPRESHIT FARWAY - C 55 200 PM Jun-19 20074 FINES FALSE- C 55 200 PM Jun-19 20014 EMPRESHIT FARWAY - C 55 200 PM Jun-19 20074 FINES FALSE- C 55 200 PM Jun-19 20014 EMPRESHIT FARWAY - C 55 200 PM Jun-19 20074 FINES FALSE- C 55 200 PM Jun-19 20014 EMPRESHIT FARWAY - C 55 200 PM Jun-19 20074 FINES FALSE- C 55 200 PM Jun-19 20014 EMPRESHIT FARWAY - C 55 200 PM Jun-19 20074 FINES FALSE- C 55 200 PM Jun-19 20014 EMPRESHIT FARWAY - C 55 200 PM Jun-19 20074 FINES FALSE- C 55 200 PM Jun-19 20014 EMPRESHIT FARWAY - C 55 200 PM Jun-19 20074 FINES FALSE- C 55 200 PM Jun-19 20014 EMPRESHIT FARWAY - C 55 200 PM Jun-19 20074 FINE	\$2,932.66 \$2,347.56 \$767.27 \$3,399.42		1 19511 SHOREVIEW - I 1 18915 ATASCA OAKS - C 1 7806 BEAVER I AKF - C	Mar-19 Mar-19 Mar-19	\$2,408.44 \$2,491.30	6 8338 ATASCOCITA LAKE WAY - C 6 8406 ATASCOCITA LAKE WAY - C 5 21222 ATASCOCITA PI ACF - I	Mar-15 i Mar-15 i Mar-15 i Jun-15
DATE ADDRESS COST Ign. 10 20528 PERRYOAK - C St	\$2,681.76 \$4,981.66 \$2,932.66		8523 ATSCOCITA LAKE - I 8529 ATASCOCITA RD - I 8510 PINES PLACE - C	Feb-19 Feb-19 Mar-10	\$1,863.59 \$1,736.47 \$1,148.67	ATASCOCITA TRACE;ATASCOCITA RD	Jan-15
	\$4,308.30 \$4,679.68 \$2,197.77		20526 PERRYOAK - C	Ign-10			ATE
	\$1,426.55 \$3,133.26		20323 ALLEGRO SHORES - C	Jan-19		WATER LINE REPAIRS	PAIR

HARRIS COUNTY MUNICIPAL UTILITY DISTRICT NO. 132 HISTORICAL MAJOR MAINTENANCE SUMMARY Expenses \$2000 and Over Nov-22

WATER PLANT #1					
REPAIR DATE	DESCRIPTION	COST			
Jun-15 REPLA	ACED MERCOID SWITCH	\$975.87			
Jul-15 REPLA	ACED AIR LINE	\$600.49			
Jun-15 INSTA	LLED WELL LOANER MOTOR	\$1,320.23			
Nov-15 REPAI	RED WELL 1	\$53,468.64			
Jun-16 REPLA	ACED 12" CHECK VALVE	\$3,424.14			
Sep-16 CLEAN	GST 1	\$15,892.56			
Sep-16 REPAI		\$4,949.32			
Aug-17 CLEAN		\$4,770.49			
Sep-17 CLEAN	IED GST AND HPT	\$6,234.49			
Aug-17 REPLA	ACED BP CONTACTS & WP2	\$6,923.54			
Sep-17 REPLA	ACED WELL MOTOR	\$42,445.70			
Dec-17 CLEAN	IED GST 1, HPT 1 AND 3	\$3,054.39			
Jun-18 CLEAN	IED GST 2	\$5,101.70			
	ACED AIR COMPRESSOR BELT	\$2,257.20			
Dec-18 REPLA	ACED SOFT START	\$10,621.02			
Jan-19 REPAI	RED WELL MOTOR	\$29,801.20			
Jan-19 REPAI	RED WELL MOTOR	\$29,801.20			
Jun-19 REPLA	ACED BLEACH PUMP	\$2,400.00			
Jul-19 INSTA	LLED BACKUP BLEACH PUMP	\$2,400.00			
Aug-19 REPLA	ACED SOIL FROM BLEACH LEAK	\$2,453.95			
Oct-19 CALIBI	RATE PLC	\$2,878.74			
May-20 REPAI	R BP 4	\$17,385.50			
May-20 REPAI	R GENERATOR EXHAUST	\$3,755.30			
Jan-21 GENER	RATOR RENTAL	\$9,026.56			
May-22 PRESS	SURE WASH AND CLEAN	\$3,244.13			
Sep-22 REPAI	RED THE GATE	\$3,003.00			
	ACED AIR LINES	\$3,410.00			
TOTA	L	\$271,599.36			

WATER PLANT #2				
REPAIR				
DATE	DESCRIPTION	COST		
Jun-15	REPLACED BOOSTER PUMP 2 BREAKER	\$5,977.91		
Aug-15	REPLACED WELL MOTOR	\$32,302.60		
Oct-15	REPAIRED WELL METER	\$4,364.80		
Feb-16	REPAIRED BOOSTER PUMP MOTOR 1	\$4,199.53		
Nov-15	REPLACED GENERATOR TRANSFER SWITCH	\$18,063.27		
Dec-16	REPAIRED BP MOTOR 3	\$5,696.21		
	REINSTALLED BP MOTOR 1	\$3,631.57		
	VACTORED AND CLEANED GST	\$3,995.07		
	PUCHASED CONTROL TRANSFORMER			
	REPLACED BOOSTER PUMP 3 STARTER			
	REPLACED BP MOTOR 1	\$5,992.59		
	REPAIR BP2	\$5,041.69		
Nov-18	REPLACED 12" GATE VALVE PURCHASED AIR RELEASE VALVE	\$3,749.19		
Feb-19	PURCHASED AIR RELEASE VALVE			
Mar-19	GLEANED GST 2	\$4,950.00		
Jun-19	REPLACED BLEACH PUMP	\$2,400.00		
Jul-19	INSTALLED BACKUP BLEACH PUMP	\$2,400.00		
Feb-20	REPAIR AIR RELEASE VALVE	\$3,462.13		
Mar-20	INSTALLED BACKUP BLEACH PUMP REPAIR AIR RELEASE VALVE INSTALL SURGE PROTECTION	\$2,964.07		
Mar-20	REPLACED GST LEVEL GAUGE	\$3,365.61		
Sep-21	REPLACED GATE VALVE BOLTS BP2	\$2,066.60		
	REPLACED BOOSTER PUMP 2	\$34,199.04		
May-22	REPLACED AIR RELEASE VALVE	\$6,532.09		
Aug-22	REPAIRED GENERATOR	\$2,701.60		
	TOTAL	\$169,568.79		

LIFT STATION #1							
REPAIR DATE	DESCRIPTION	COST					
Apr-16	DERAGGED LIFT PUMPS	\$2,080.85					
Jul-16	CLEANED LIFT STATION	\$28,429.56					
Jun-16	PURCHASE LIFT PUMPS	\$85,987.55					
Sep-16	REPLACED BREAKERS AND OVERLOADS	\$6,292.44					
Aug-17	CLEANED LIFT STATION AFTER HURRICANE	\$9,682.83					
Sep-17	REPLACED VENT	\$2,133.56					
Oct-18	CLEANED LIFT STATION	\$5,459.65					
Oct-18	INSTALLED CONTROL PANEL EXHAUST FAN	\$2,303.94					
Nov-18	REPAIRED RAILS	\$2,661.12					
Nov-18	INSTALLED SOFT START	\$2,792,44					
	REPAIRED LIFT PUMP 2	\$17,500,57					
Apr-19	REPAIRED LP 1	\$18,168,47					
	CLEANED GREASE FROM LIFT STATION	\$25,808,13					
	REMOVE RAGS FROM LP3	\$1,278.65					
Aug-19	CLEANED GREASE FROM LIFT STATION	\$13,191.49					
Aug-19	REPLACED LP3 CONTACTS	\$1,722.82					
Dec-19	REPAIRED LP2 CHECK VALVE	\$2,761.35					
Dec-19	ADDITIONAL LS CLEANING	\$6,068.09					
Apr-20	PURCHASED/INSTALLED MIXERS	\$22,241.95					
	REPAIRED LP 1	\$24,109.38					
Aug-20	INSTALLED RENTAL GENERATOR	\$10,441.80					
Nov-20	CLEANED LS	\$8,764.38					
Apr-21	GENERATOR RENTAL	\$15,552.90					
	GENERATOR RENTAL	\$8,023.40					
	GENERATOR RENTAL	\$3,285.34					
Mar-21	GENERATOR RENTAL	\$8,023.40					
	INSTALLED NEW VFD LP 3	\$5,473.63					
	CLEANED LS	\$9,270.77					
	GENERATOR RENTAL	\$8,023.40					
	CLEANED AND REPAIRED GUIDE RAILS	\$2,750.00					
	GENERATOR RENTAL	\$4,217.95					
	CLEANED LS	\$6,050.84					
	REPLACED CHECK VALVE 1	\$5,678.55					
	GENERATOR RENTAL	\$4,217.96					
	GENERATOR RENTAL	\$2,367.19					
	REBUILT GENERATOR	\$33,643.72					
	GENERATOR RENTAL	\$4,011.70					
	PURCHASED TRACK MATS	\$6,628.60					
	PULL AND CLEANED LP2	\$2,899.34					
Jun-22	CLEANED LIFT STATION	\$8,849.39					
	TOTAL	\$438,849.10					

	LIFT STATION #2	
DATE	DESCRIPTION	COST
Apr-18 REPL	ACED ATS	\$5,081.63
Jun-18 REPL	ACED LP3	\$12,164.02
Jun-18 CLEA	NED LIFT STATION	\$2,246.24
Sep-18 REPL	ACED GENERATOR	\$37,950.00
May-19 CLEA	NED LIFT STATION	\$2,020.88
Mar-22 REPL	ACED HYDRO RANGER	\$3,583.75
TOTA	L	\$57,441.89

LIFT STATION #3									
REPAIR									
DATE DESCRIPTION	COST								
Nov-15 REPAIRED LP1	\$5,357.65								
Apr-18 REPLACED ATS	\$5,081.63								
Sep-18 REPLACED GENERATOR	\$37,950.00								
Jan-19 REPLACED FLOODED EQUIPMI	ENT \$8,500.00								
TOTAL	\$56.889.28								

	WATER LINE REPAIRS		Mar-19 19511 SHOREVIEW - I
REPAIR DATE	ADDRESS	COST	Mar-19 7806 BEAVER LAKE - C Jan-19 20515 RIVERSIDE PINES - C Mar-19 8510 PINES PLACE - C
Jan-15 862	7 PINES PLACE - C	\$4,328.75	Apr-19 8343 ATASCOCITA LAKE WAY
Jun-15 212	22 ATASCOCITA PLACE - I	\$2,135.64	Apr-19 KINGS PARKWAY;FM 1960
Jun-15 PINI	E ECHO;PINE SHORES - C GS RIVER;ATASCOCITA SHORES - I	\$4,643.85 \$2,467.00	May-19 8303 ACAPULCO COVE - I
Jun-15 2042	3 LAKE MIST - C	\$57,350.34	May-19 DISTRICT AREA - METER TES
	22 PERRYOAK - C	\$3,480.62	Jun-19 7711 PINE CUP -C
Jun-15 203	3 MAGNOLIA GLEN - I	\$2,861.71	Jun-19 8019 SEVENTEENTH GREEN -
	15 ARROW COVE - C	\$3,915.68	Jun-19 20007 EIGHTEENTH FAIRWAY
Jul-15 203	E ECHO;PINE SHORES - I	\$3,967.68	Jun-19 8307 LAUREL LEAF - I
	39 ATASCOCITA SHORES - C	\$6,434.08	Jul-19 7525 FM 1960 - I
Mar-15 840	:ANED AND OPERATED VALVES	\$10,293.06	Jul-19 8419 PINE SHORES - C
	6 ATASCOCITA LAKE WAY - C	\$2,491.30	Jul-19 KINGS PARKWAY FV - C
	3 DEATON - C	\$2,727.43	Aug-19 8742 TIMBER VIEW - C
Oct-15 7710	0 HURST FOREST - C	\$4,325.73	Sep-19 8603 PINES PLACE - C
	10 SUNNY SHORES - C	\$3,199.05	Aug-19 8514 PINES PLACE - C
Oct-15 2020	06 ATASCOCITA LAKE	\$1,366.75	Oct-19 8026 TWEFLTH FAIRWAY - C
	4 BUNKER BEND - C	\$7,911.10	Oct-19 SUNNY SHORES - C
Oct-15 872	43 ATASCOCITA SHORES - C	\$3,394.63	Oct-19 PINE ECHO - C
	3 PINES PLACE - C	\$3,747.85	Oct-19 PINES PLACE - C
Sep-15 203	06 ATASCOCITA SHORES - C 10 SPOONWOOD - C 1 LAUREL LEAF - C	\$3,661.83 \$11,368.97 \$3,068.52	Nov-19 7011 FM 1960 - C Dec-19 19514 SANDY SHORE - C Dec-19 20914 ATASCOCITA POINT - C
Oct-15 6300	0 FM 1960 EAST 19 ATASCOCITA SHORES	\$5,442.06 \$9,045.70	Dec-19 20914 ATASCOCITA FOINT - C Dec-19 20123 SUNN Y SHORES - C Jan-20 8423 ATSCOCITA LAKE WAY -
Oct-15 8022	2 TWELFTH FAIRWAY - C	\$12,269.95	Jan-20 20415 WOODSONG - I
	07 SUNNY SHORES - C	\$2,556.33	Jan-20 8727 PINES PLACE - I
Oct-15 1960	23 AUTUMN CREEK - C	\$5,227.53	Jan-20 7503 KINGS RIVER - C
	07 AUTUMN CREEK - C	\$2,661.06	Jan-20 7702 PINEHURST SHADOW - (
Nov-15 203	06 LEGEND OAK - C	\$4,049.35	Feb-20 8015 SEVENTEENTH GREEN -
	39 ALLEGRO SHORES - C	\$4,935.76	Feb-20 19503 ATASCOCITA SHORES
Dec-15 201	14 EIGHTEENTH FAIRWAY - I	\$6,256.40	Jan-20 8318 BUNKER BEND - C
	15 ATASCOCITA SHORES - I	\$4,903.00	Dec-19 20266 IVY POINT - C
	7 SEVENTEENTH GREEN - I	\$2,083.81	Jan-20 8727 PINES PLACE - C
Nov-15 8602	2 PINE SHORES - I 10 RIVERSIDE PINES - C	\$2,063.61 \$2,102.09 \$6,046.17	Mar-20 20220 ATASCOCITA SHORES Mar-20 8503 PINES PLACE - c
Feb-16 8003	3 HURST FOREST - C 10 EIGHTEENTH FAIRWAY - I	\$4,834.19 \$3,280.48	Apr-20 8114 PINE GREEN - c
Jan-16 801	11 SWEETGUM FOREST - C	\$2,225.98	May-20 19510 SWEETGUM FOREST -
	4 PINE CUP - I	\$2,097.78	May-20 8707 PINES PLACE - I
Jan-16 800	0 FM 1960 EAST - C	\$2,444.82	May-20 20119 ATASCOCITA SHORES
	7 SEVENTEENTH GREEN - C	\$2,936.31	May-20 20080 SUNNY SHORES - C
Mar-16 203	19 GAMBLE OAK - C 15A SUNNY SHORES - C	\$3,442.58 \$3,048.30 \$2,986.82	Jul-20 20246 ATASCOCITA LAKE - C Aug-20 19710 SWEET FOREST - I
May-16 203	.SCA OAKS FV - C 23 ATASCOCITA SHORES - C 03 PINEHURST PLACE - C	\$3,146.90 \$8,421.19	Aug-20 21102 ATASCOCITA PINES - C Aug-20 20510 RIVERSIDE PINES - C Aug-20 8007 TWELFTH FAIRWAY - C
Jun-16 8202	2 ARROW COVE - C	\$5,925.15	Aug-20 19298 W LAKE HOUSTON - I
	7 CHERRY PLACE CT - I	\$2,037.52	Aug-20 20510 PERRYOAK - C
May-16 781	5 LAKE MIST COURT - I	\$6,193.83	Sep-20 20338 ATASCOCITA SHORES
	5 SEVENTEENTH GREEN - C	\$2,039.37	Sep-20 FM 1960
Jul-16 1950	23 AUTUMN CREEK - C	\$7,138.91	Sep-20 20518 FOREST STREAM - C
	07 AUTUMN CREEK - C	\$2,703.02	Sep-20 8338 BUNKER BEND - I
Sep-16 8523	47 ACAPULCO COVE - C 3 PINES PLACE - C	\$3,782.50 \$3,078.73	Oct-20 19818 SWEETGUM FOREST - Oct-20 8003 SEVENTEENTH GREEN -
Oct-16 672	03 MAGNOLIA BEND - C	\$3,567.03	Oct-20 8002 TWELFTH FAIRWAY - I
	5 ATASCOCITA ROAD - C	\$3,655.78	Oct-20 8300 FM 1960 - C
	0 TWELFTH FAIRWAY - C	\$3,400.30	Oct-20 FM 1960
Nov-16 811	1 PINE GREEN - C	\$2,094.02	Nov-20 8311 ATASCOCITA LAKE - I
	18 SWEETGUM FOREST - C	\$2,748.21	Dec-20 20319 SPOONWOOD - I
Nov-16 662	6 FM 1960 EAST - C	\$3,515.75	Jan-21 20110 ATASCOCITA LAKE - I
	0 SEVENTEENTH GREEN - C	\$4,720.61	Feb-21 8722 TIMBER VIEW - C
Dec-16 2034	31 ACAPULCO COVE - C	\$4,653.77	Mar-21 7625 FM 1960 E - I
	42 ALLEGRO SHORES - C	\$4,723.76	Mar-21 7710 LAGO VISTA - I
Feb-17 2000	1 FM 1960 EAST - C 06 LUCIA - I 9 LAUREL LEAF - C	\$23,597.73 \$2,046.02 \$4.390.59	Mar-21 8215 AMBER COVE - C Mar-21 19240 W LAKE HOUSTON
Jan-17 2020	9 LAUREL LEAF - C 66 IVY POINT - C 10 FAWN HOLLOW - C	\$2,705.39 \$2,341.45	Apr-21 7214 FM 1960 Apr-21 FM 1960 Feb-21 8019 SEVENTEENTH GREEN -
Mar-17 8739	9 PINES PLACE - C	\$6,007.08	May-21 19211 W LAKE HOUSTON
	10 SUNCOVE -C	\$2,603.08	May-21 7501 FM 1960
May-17 203	35 ACAPULCO COVE - I	\$2,286.13	
May-17 832	3 LAUREL LEAF - C	\$3,258.79	
Jun-17 873	5 Magnolia Cove Ct 5 PINES PLACE DR - C	\$2,803.37 \$3,545.23	
Jul-17 REF	11 Spoonwood Dr	\$2,153.64	May-21 7811 LAKE MIST - C
	PAIRED 7 COMMERCIAL METERS	\$2,794.00	Oct-21 19300 W LAKE HOUSTON - C
	FERIALS FOR 16 VALVES	\$17,811.55	Sep-21 19911 SWEETGUM FORET - C
Jul-17 INS	TALLED INTERCONNECT VALVE	\$11,438.22	Oct-21 7927 FM 1960 EAST - C
	11 PINE ECHO DR	\$3,661.53	Nov-21 7811 FM 1960 EAST - C
May-17 INS	TALLED 16-INCH VALVE 7351 FM 1960	\$8,627.16	Nov-21 KROGER - INSTALL VALVE
	TALLED 16-INCH INSTA-VALVE 72151 FM 1960	\$37,291.88	Jan-22 8306 BUNKER BEND - I
Jun-17 INS	TALLED 2' IRR SHORT TAP AND METER	\$3,000.00	Jan-22 20015 SWEETGUM FOREST -
Sep-17 832	3 REBAWOOD - C	\$10,216.71	Jan-22 20246 ATASCOCITA LAKE - I
Sep-17 780	6 SEVENTEENTH GREEN - I	\$2,266.92	Feb-22 8323 LAUREL LEAF - I
	7 CHERRY PLACE CT - C	\$9,872.10	Feb-22 20246 ATASCOCITA LAKE - I
Oct-17 196	9 PINES PLACE - C 11 PINE ECHO - C 0 FM 1960 METER	\$2,353.85 \$7,316.28	Feb-22 7927 FM 1960 EAST - C Feb-22 20515 RIVERSIDE PINES - I Mar-22 8538 ATASCOCITA LAKE - C
Oct-17 8610	0 FIM 1960 METER 0 TIMBER VIEW - C 0 BUNKER BEND - C	\$9,362.10 \$2,079.00 \$2,578.62	Feb-22 8514 FM 1960 EAST - C Mar-22 20007 ATASCA VILLAS - C
Oct-17 8030	0 TWELFTH FAIRWAY - C	\$3,143.95	Mar-22 6811 ATASCOCITA ROAD - I
	30 PERRYOAK-C	\$8,210.09	Mar-22 20010 EIGHTEENTH FAIRWAY
Oct-17 872	3 REBAWOOD - C	\$4,573.32	Apr-22 7435 FM 1960 EAST
	3 PINES PLACE - C	\$2,539.85	Mar-22 20403 WOODSONG COURT - I
Jan-18 8010	19 ATASCOCITA SHORES	\$2,359.29	Apr-22 8001 FM 1960
	0 REBAWOOD - C	\$3,666.96	Apr-22 20927 ATASCOCITA POINT - I
Feb-18 8118	15 LEGEND OAKS - C	\$1,313.40	Apr-22 19511 SANDY SHORE - C
	8 PINE GREEN - C	\$3,106.23	Apr-22 20319 ATASCOCITA SHORE -
	3 SUMMIT PINES - C	\$2,019.63	Apr-22 8107 REBAWOOD - C
Jan-18 872	6 TIMBER VIEW - C	\$2,375.25	May-22 7603 KINGS RIVER CIRLE - I
	8 ATASCOCITA LAKE WAY - C	\$4,431.94	May-22 8134 TWELFTH FAIRWAY - C
Apr-18 821	4 SHOREGROVE - C	\$8,804.99	Jun-22 20004 PINEHURST BEND - I
	9 REBAWOOD - C	\$2,935.94	Jun-22 8411 FM 1960 - C
Apr-18 781	19 SPOONWOOD - C	\$3,145.69	Jun-22 8751 FM 1960 - C
	4 TWELFTH FAIRWAY - C	\$4,227.35	Jul-22 8406 ATASCOCITA LAKE WAY
May-18 195	4 PINE CUP - C	\$3,541.21	Aug-22 7914 TWELFTH FAIRWAY - I
	20 PINEHURST TRAIL - C	\$6,334.31	Aug-22 8006 FM 1960 - C
Mar-18 873	.SCA OAKS;FM 1960-C	\$3,150.28	Sep-22 21010 KINGS RIVER PT - I
	1 PINES PLACE - C	\$3,431.57	Sep-22 19615 HURSTWOOD - I
	07 PINEHURST BEND - I	\$2.164.48	Sep-22 8009 FM 1960 - i
Jun-18 8710		\$4,686.21 \$6,436.23	Jun-22 6920 FM 1960 - C Jun-22 8751 FM 1960 - C
Aug-18 200	19 SWEETGUM FOREST - I	\$3,458.34	Oct-22 20218 ATASCOCITA SHORE -
Jul-18 873	9 PINES PLACE - C	\$7,779.47	Oct-22 6603 ATASCOCITA ROAD - C
Aug-18 780	28 SUNNY SHORES - C 6 PINE GREEN - C	\$4,672.74 \$2,125.90	
Aug-18 830	SCOCITA SHORES 6 BUNKER BEND - C 15 LEGEN OAKS - C	\$12,704.48 \$2,266.60 \$2,579.92	
Sep-18 8222	2 AMBER COVE - C 27 ACAPULCO COVE - C	\$4,297.22 \$4,867.77	
Sep-18 8200	3 AMBER COVE - C	\$3,181.84	
Oct-18 8519	9 REBAWOOD - C	\$4,589.81	
Oct-18 203	30 ATASCOCITA SHORES - I 20 ATSCOCITA SHORES - C	\$5,149.74 \$5,654.12	
	TAI.	P PFO 000 0	TOTAL
TOT	ni.	\$659,898.93	TOTAL

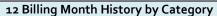
\$2,347.5s
\$3,399.42
\$2,197.77
\$2,922.66
\$5,779.41
\$4,448.37
\$2,922.66
\$5,779.41
\$4,448.37
\$2,293.69
\$3,314.00
\$8,023.69
\$2,283.69
\$2,314.00
\$8,023.69
\$2,832.29
\$5,084.61
\$2,832.29
\$5,084.61
\$2,832.29
\$5,084.61
\$2,832.29
\$5,084.61
\$2,832.37
\$3,494.61
\$3,288.39
\$4,031.01
\$3,288.39
\$4,031.01
\$3,288.39
\$4,031.01
\$3,246.32
\$3,494.87
\$2,281.67
\$3,349.47
\$3,349.48
\$3,246.32
\$3,768.72
\$3,363.68
\$3,246.32
\$3,376.87
\$3,289.96
\$3,219.16
\$3,246.32
\$3,376.87
\$3,289.96
\$3,219.16
\$3,246.32
\$3,376.87
\$2,261.27
\$3,383.68
\$3,219.16
\$3,246.32
\$3,376.87
\$2,261.27
\$3,383.68
\$3,279.38
\$3,279.38
\$3,279.38
\$3,279.38
\$3,279.38
\$3,279.38
\$3,279.38
\$3,279.38
\$3,279.38
\$3,279.38
\$3,279.38
\$3,279.38
\$3,279.38
\$3,279.38
\$3,279.38
\$3,279.38
\$3,279.38
\$3,279.38
\$3,279.38
\$3,279.38
\$3,279.38
\$3,279.38
\$3,279.38
\$3,279.38
\$3,279.38
\$3,279.38
\$3,279.38
\$3,279.38
\$3,279.38
\$3,279.38
\$3,279.38
\$3,279.38
\$3,279.38
\$3,279.38
\$3,279.38
\$3,279.38
\$3,279.38
\$3,279.38
\$3,279.38
\$3,279.38
\$3,279.38
\$3,279.38
\$3,279.38
\$3,279.38
\$3,279.38
\$3,279.38
\$3,279.38
\$3,279.38
\$3,279.38
\$3,279.38
\$3,279.38
\$3,279.38
\$3,279.38
\$3,279.38
\$3,279.38
\$3,279.38
\$3,279.38
\$3,279.38
\$3,279.38
\$3,279.38
\$3,279.38
\$3,279.38
\$3,279.38
\$3,279.38
\$3,279.38
\$3,279.38
\$3,279.38
\$3,279.38
\$3,279.38
\$3,279.38
\$3,279.38
\$3,279.38
\$3,279.38
\$3,279.38
\$3,279.38
\$3,279.38
\$3,279.38
\$3,279.38
\$3,279.38
\$3,279.38
\$3,279.38
\$3,279.38
\$3,279.38
\$3,279.38
\$3,279.38
\$3,279.38
\$3,279.38
\$3,279.38
\$3,279.38
\$3,279.38
\$3,279.38
\$3,279.38
\$3,279.38
\$3,279.38
\$3,279.38
\$3,279.38
\$3,279.38
\$3,279.38
\$3,279.38
\$3,279.38
\$3,279.38
\$3,279.38
\$3,279.38
\$3,279.38
\$3,279.38
\$3,279.38
\$3,279.38
\$3,279.38
\$3,279.38
\$3,279.38
\$3,279.38
\$3,279.38
\$3,279.38
\$3,279.38
\$3,279.38
\$3,279.38
\$3,279.38
\$3,279.38
\$3,279.38
\$3,279.38
\$3,279.38
\$3,279.38
\$3,279.38
\$3,279.38
\$3,279.38
\$3,279.38
\$3,279.38
\$3,279.38
\$3,279.38
\$3,279.38
\$3,279.38
\$3,279.38
\$3,279.38
\$3,279.38
\$3,279.38
\$3,279.38
\$3,279.38
\$3,279.38
\$3,279.38
\$3,279.38
\$3,279.38
\$3,279.38
\$3,279.38
\$3,279.38
\$3,279.38
\$3,279.38
\$3,279.38
\$3,279.38
\$3,279 : KE WAY - I 1960 E - I KE WAY - C ER TESTING GREEN - C AIRWAY - I c AY - C - C DINT - C S - C E WAY - C DOW - C GREEN - C HORES - I C HORES - C RT - C REST - C HORES - I S - C AKE - C F - I NES - C ES - C VAY - C HORES - C M - C I REST - C GREEN - C 'AY - I KE - I . KE - I ON GREEN - C KE - I ON - C RET - C LVE I REST - C AKE - I KE - I ES-I KE-C C i - C AD - I AIRWAY - I DURT - I DINT - I - C HORE - C RLE - I 'AY - C ND - I KE WAY - C 'AY - I Γ-1 HORE - I AD - C \$1,324,325.91

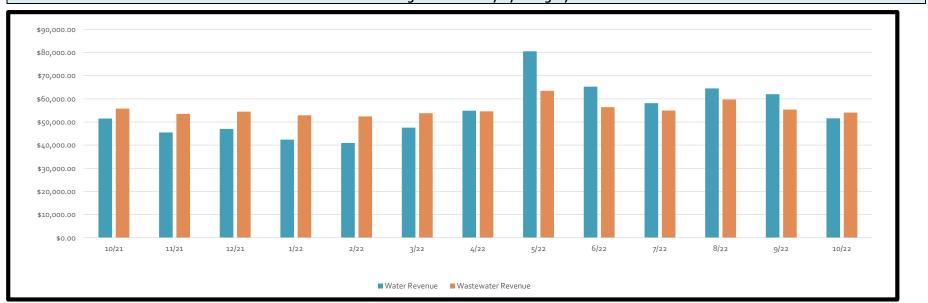
	SEWER LINE REPAIRS	
REPAIR		
DATE	ADDRESS	COST
Apr-15 19703 FA	IRWAY ISLAND - C	\$2,860.0
Jun-15 20019 SW	/EETGUM FOREST - C	\$4,083.2
Jun-15 7803 LAK	E MIST - C	\$3,085.0
	URSE STORM LINE	\$9,459.6
Nov-15 20314 AL	LEGRO SHORES - C	\$5,720.3
Nov-15 20511 PE	RRYOAK - C	\$3,025.0
Oct-15 8307 REE	SAWOOD - C	\$8,307.7
Nov-15 8218 AME	BER COVE - I	\$2,731.4
Dec-15 20014 EIG	GHTEENTH FAIRWAY - C	\$37,580.5
Nov-15 20014 EIG	GHTEENTH FAIRWAY - C	\$3,200.8
Jun-16 LIFT STA	TION 1	\$2,453.9
Jun-16 PURCHAS	SED 18" CHECK VALVE	\$14,522.3
Jun-16 8307 REE	AWOOD - I	\$3,090.5
Jul-16 7907 PINE	E GREEN - I	\$2,223.1
Jul-16 GIS Surve	ey	\$5,780.0
Aug-16 GIS Surve	ey	\$7,760.0
Sep-16 GIS Surve	ey	\$2,760.0
Jan-17 8314 BUN	ÍKER BEND - C	\$3,502.4
Jan-17 20303 SP	OONWOOD - C	\$2,626.8
Feb-17 19706 FA	IRWAY ISLAND - C	\$4,876.6
Mar-17 20303 SP	OONWOOD - I	\$2,531.2
Feb-17 8314 BUN	IKER BEND - C	\$2,750.0
Feb-17 20102 AT	ASCOCITA SHORES - C	\$2,750.0
May-17 20303 SP		\$2,026,2
Aug-17 21219 KIN	IGS RIVER POINT	\$6,100.0
	NGS RIVER POINT	\$4,535.5
Dec-17 8318 BUN	IKER BEND	\$38,222.1
May-18 8731 PINE	ES PLACE	\$9,578.1
Aug-18 8743 PINI	ES PLACE	\$5,679.0
Jan-19 SUNNY S	HORES	\$7,579.1
	NGS RIVER POINT	\$8,863.2
	HORES:COUNTRY CLUB	\$59,876.3
Jun-19 COUNTR'		\$6,291.9
	FAIRWAY;FAIRWAY ISLAND	\$4,988.5
	AREA - TV STORM LINES	\$3,834.3
	ES PLACE - SEWER MAIN	\$68,934.4
Nov-19 7927 FM		\$4,380,7
Oct-20 8338 BUN		\$2,735.1
Dec-20 8006 FM	1960	\$3,698.9
Jan-21 8415 PIN		\$4,245,4
Jan-21 20402 PE		\$4,371.3
Mar-21 8730 TIMI		\$3,310,6
Mar-21 7625 FM		\$14,305.9
Feb-22 7903 PINI		\$7,069.2
TOTAL		\$408,307.3



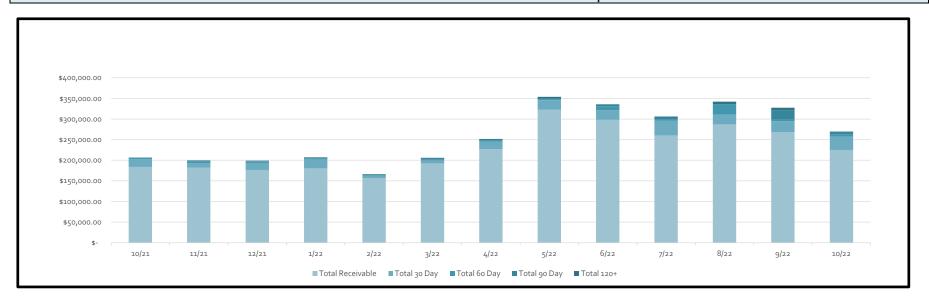
Billing Summary

Description	Nov-21	Nov-22
Number of Accounts Billed	1930	1940
Avg Water Use for Accounts Billed in gallon	11,218	14,398
Total Billed	\$ 173,984	\$ 20,886
Total Aged Receivables	\$ 9,757	\$ 16,313
Total Receivables	\$ 183,741	\$ 225,099





12 Month Accounts Receivable and Collections Report



Date	Total Receivable	Total 30 Day	Total 6o Day	Total 90 Day	Total 120+
10/21	\$ 183,740.97	\$ 18,647.17	\$ 3,159.68	\$ 565.85	\$ 815.29
11/21	\$ 181,941.06	\$ 11,037.50	\$ 4,643.37	\$ 812.90	\$ 1,256.31
12/21	\$ 176,598.20	\$ 16,948.01	\$ 3,156.66	\$ 1,108.38	\$ 1,020.46
1/22	\$ 180,421.54	\$ 21,596.49	\$ 2,986.42	\$ 740.14	\$ 1,246.80
2/22	\$ 156,160.62	\$ 6,017.91	\$ 1,750.41	\$ 1,084.32	\$ 1,536.14
3/22	\$ 192,473.63	\$ 7,205.33	\$ 3,305.18	\$ 1,000.62	\$ 2,072.28
4/22	\$ 226,969.93	\$ 17,952.56	\$ 2,588.04	\$ 2,089.32	\$ 2,296.91
5/22	\$ 323,344.07			\$ 1,600.40	\$ 3,740.43
6/22	\$ 298,018.91	\$ 23,393.81	\$ 9,693.69	\$ 1,869.64	\$ 2,623.96
7/22	\$ 260,407.34	\$ 36,144.76	\$ 3,347.07	\$ 3,858.11	\$ 2,373.06
8/22	\$ 287,224.72	\$ 24,032.20	\$ 23,078.89	\$ 2,203.78	\$ 5,816.61
9/22	\$ 268,345.93	\$ 26,421.06	\$ 4,508.82	\$ 22,174.29	\$ 5,874.63
10/22	\$ 225,099.36	\$ 31,981.64	\$ 6,400.34	\$ 3,300.67	\$ 2,873.28

\$0.00	
\$852.57	11/30/2022
101	11/7/2022
40	11/22/2022
16	11/28/2022
	\$852.57 101



Water Production and Quality

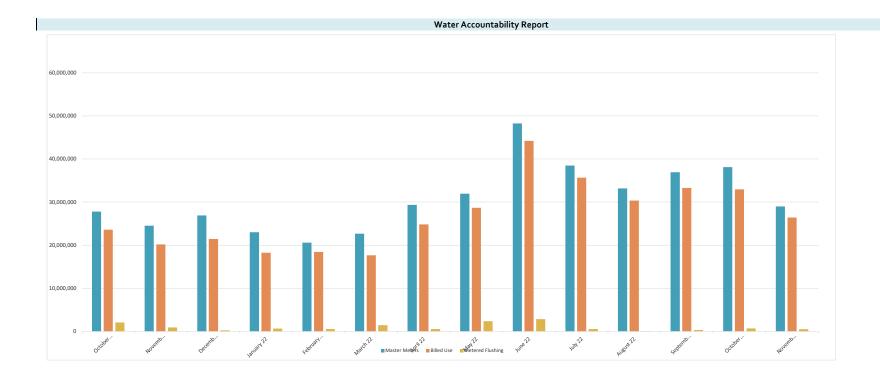
Water Quality Report - Disinfection Monitoring

Current Annual Avg

2.22

Date	CL ₂ Avq
	_
Oct-21	1.67
Nov-21	2.07
Dec-21	2.34
Jan-22	2.63
Feb-22	2.37
Mar-22	2.87
Apr-22	2.22
May-22	2.29
Jun-22	2.21
Jul-22	2.12
Aug-22	1.76
Sep-22	1.85
Oct-22	2.51





	Water Accountability Report Historical												
	Non Metered Water	Accounted For %	Gal.s Loss (-)	Metered Flushing	Master Meters - Billed Use / Billed Use, %	Master Meters - Billed Use,	Billed Use	Master Meters	Calendar Month Pumped	Number of Connections	Read Date	Month	
		92%	2,144,200	2,040,800	15.07%	4,185,000	23,591,000	27,776,000	31,172,000	1945	10/27/21	Oct-21	
*Begin Metered Flushing			3,456,000	893,000	17.74%	4,349,000	20,170,000		26,790,000	1946	11/24/21	Nov-21	
	1,818,000	87%	3,389,750	239,250	20.26%	5,447,000	21,437,000	26,884,000	26,732,000	1946	12/27/21	Dec-21	
	559,750	85%	3,531,250	656,000	20.65%	4,747,000	18,237,000	22,984,000	23,944,000	1946	1/26/22	Jan-22	
	994,500	97%	592,000	546,500	10.37%	2,133,000	18,438,000	20,571,000	20,956,000	1948	2/24/22	Feb-22	
	1,855,050	92%	1,733,200	1,406,750	22.05%	4,995,000	17,654,000	22,649,000	26,148,000	1949	3/25/22	Mar-22	
*Added 479,000 to billed for 132-0199	653,500	89%	3,349,500	540,000	15.48%	4,543,000	24,799,000	29,342,000	29,282,000	1950	4/26/22	Apr-22	
	102,000	97%	829,000	2,349,000	10.27%	3,280,000	28,667,000	31,947,000	35,163,000	1950	5/26/22	May-22	
	18,000	97%	1,216,000	2,817,000	8.40%	4,051,000	44,177,000	48,228,000	46,051,000	1950	6/28/22	Jun-22	
*Sold 60,000 gals to HC151 on 07/17/2	2,388,500	100%	(129,500)	549,000	7.30%	2,808,000	35,668,000	38,476,000	43,068,000	1950	7/27/22	Jul-22	
	233,000	92%	2,529,500	46,500	8.47%	2,809,000	30,345,000	33,154,000	35,237,000	1951	8/24/22	Aug-22	
	2,250	91%	3,316,750	324,000	9.87%	3,643,000	33,285,000	36,928,000	36,320,000	1953	9/27/22	Sep-22	
	2,400,000	94%	2,113,500	670,500	13.60%	5,184,000	32,933,000	38,117,000	38,346,000	1952	10/27/22	Oct-22	
	0	93%	2,086,000	493,000	8.90%	2,579,000	26,405,000	28,984,000	25,683,000	1952	11/30/22	Nov-22	

HC 132 Pymts for 11/1/21 - 11/30/21

Web - CC | CC ACH | CC Instapay | IVR - CC | Web - Eck | Instapay - Eck | Bank ACH | IVR - Eck | Uscan | Ureceivables

Men - CC	CCACH	cc ilistapa	IVK - CC	WED - ECK	ilistapay - ECK	Dalik ACH	IVK - ECK	Oscaii	Oreceivables
238	160	39	29	95	7	455	44	382	363
				HC 132	Pymts for 12/1	./21 - 12/31/21	Total Pa	yments	1812
Web - CC	CC ACH	CC Instapay	IVR - CC	Web - Eck	Instapay - Eck	Bank ACH	IVR - Eck	Uscan	Ureceivables
236	157	33	38	77	7	469	45	383	352
				HC 13	32 Pymts for 1/1	/22 - 1/31/22	Total Pa	yments	1797
Web - CC	CC ACH	CC Instapay	IVR - CC	Web - Eck	Instapay - Eck	Bank ACH	IVR - Eck	Uscan	Ureceivables
245	157	45	36	80	5	476	53	344	354
				HC 13	2 Pymts for 2/1	/22 - 2/28/22	Total Pa	yments	1795
Web - CC		CC Instapay	IVR - CC	Web - Eck	Instapay - Eck	Bank ACH	IVR - Eck	Uscan	Ureceivables
236	164	28	34	79	10	482	51	372	350
					2 Pymts for 3/1		Total Pa	yments	1806
Web - CC	CC ACH	CC Instapay	IVR - CC	Web - Eck	Instapay - Eck	Bank ACH	IVR - Eck	Uscan	Ureceivables
239	157	39	41	89	11	483	49	393	352
					2 Pymts for 4/1		Total Pa	yments	1853
Web - CC		CC Instapay	IVR - CC	+	Instapay - Eck	Bank ACH	IVR - Eck	Uscan	Ureceivables
225	161	31	31	88	6	484	48	349	343
				HC 13	2 Pymts for 5/1	/22 - 5/31/22	Total Pa	yments	1766
Web - CC	CC ACH	CC Instapay	IVR - CC	Web - Eck	Instapay - Eck	Bank ACH	IVR - Eck	Uscan	Ureceivables
231	164	39	26	85	9	490	49	361	342
				HC 13	2 Pymts for 6/1	/22 - 6/30/22	Total Pa	yments	1796
Web - CC	CC ACH	CC Instapay	IVR - CC	Web - Eck	Instapay - Eck	Bank ACH	IVR - Eck	Uscan	Ureceivables
252	161	44	48	107	6	492	50	333	359
				HC 13	32 Pymts for 7/1	/22 - 7/31/22	Total Pa	yments	1852
Web - CC	CC ACH	CC Instapay	IVR - CC	Web - Eck	Instapay - Eck	Bank ACH	IVR - Eck	Uscan	Ureceivables
280	169	40	35	90	10	494	49	336	353
				HC 13	2 Pymts for 8/1	./22 - 8/31/22	Total Pa	yments	1856
Web - CC	CC ACH	CC Instapay	IVR - CC		Instapay - Eck	Bank ACH	IVR - Eck	Uscan	Ureceivables
211	163	41	33	88	7	498	53	360	358
				HC 13	2 Pymts for 9/1	/22 - 9/30/22	Total Pa	yments	1812
Web - CC	CC ACH	CC Instapay	IVR - CC	Web - Eck	Instapay - Eck	Bank ACH	IVR - Eck	Uscan	Ureceivables
237	172	42	31	89	10	501	52	326	342
				HC 132	Pymts for 10/1	/22 - 10/31/22	Total Pa	yments	1802
Web - CC	CC ACH	CC Instapay	IVR - CC	Web - Eck	Instapay - Eck	Bank ACH	IVR - Eck	Uscan	Ureceivables
237	167	42	36	94	6	501	50	340	338
							T . ID		
				HC 132	Pymts for 11/1	/22 - 11/30/22	Total Pa	yments	1811
Web - CC	CC ACH	CC Instapay	IVR - CC		Pymts for 11/1	/22 - 11/30/22 Bank ACH	IVR - Eck	Uscan	1811 Ureceivables
Web - CC 211	CC ACH 166	CC Instapay 33	IVR - CC 35		,				

Ureceivables Customer has set up payment through their bank and it is a wire transfer

Walk-in = Customer came in to one of our payment offices and made payment with check, cashiers check or money order

IVR - Eck = Customer made a payment by check by phone
Uscan = Customer mailed in payment to PO Box on remit stub

Go Green! Think before you print.

							00 0166		
Sched#	District	Asset ID	Asset Description	Asset Address	Activity Code	Activity Description	Interval		
10344	HC132	HC132-	GREASE TRAP	6840 FM 1960 E	INGREASCO	Monthly Grease Trap	1-M	9/2/2022	1/1/2023
			BUFFALOWILDWINGS(LOSV		M	Inspections - Commercial		ļ ļ	
		OWILDWINGS(L	EGA)-					ļ ļ	
		OSVEGA)1	BUFFALOWILDWINGS(LOSV					ļ ļ	
			EGA)					2/2/222	
10332	HC132	HC132-	GREASE TRAP TINROOFBBQ-		INGREASCO	Monthly Grease Trap	3-M	9/6/2022	1/1/2023
		GRSTRPTINROO	TINROOFBBQ	Center Blvd	М	Inspections - Commercial		ļ ļ	
4070	HC132	FBBQ1	Harris County MUD # 132 - Lift	8411 Fm 1960 Rd	MATYCOCCAM	Cellular Communications	1-M	11/17/2022	1/1/2023
40/3	IIC 132	HC132-LS1		6411 FIII 1960 Ku	MIXCCCOM		I-IVI	11/11/2022	1/1/2023
7057	HC132	HC132-LS1	Station # 1 Harris County MUD # 132 - Lift	8411 Fm 1960 Rd	DMI SCI EAN	Monthly Service Fee Lift Station Cleanup	1-M	11/29/2022	1/1/2023
7037	IIC 132	HC 132-L31	Station # 1	6411 FIII 1900 Ku	PIVILOCLEAN	Lint Station Cleanup	I -IVI	11/29/2022	1/1/2023
7308	HC132	HC132-LS1	Harris County MUD # 132 - Lift	8411 Fm 1960 Rd	DM1MGENI D	One Month Generator	1-M	12/7/2022	1/1/2023
7300	110132	110132-231	Station # 1	E	FINITINGLIALD	Load Test PM	1-101	12/1/2022	1/1/2023
			Station # 1	_		(Mechanical) must verify		ļ ļ	
7309	HC132	HC132-LS2	Harris County MUD # 132 - Lift	7603 Kings River	PM1MGENLD	One Month Generator	1-M	12/2/2022	1/1/2023
<u></u>	1.0.02		Station # 2	Pt		Load Test PM		12/2/2022	17 172020
						(Mechanical) must verify		ļ ļ	
7310	HC132	HC132-LS3	Harris County MUD # 132 - Lift	21310 Atascocita	PM1MGENLD	One Month Generator	1-M	12/2/2022	1/1/2023
			Station # 3	Point Dr		Load Test PM			
						(Mechanical) must verify			
4676	HC132	HC132-WP1	Harris County MUD # 132 -	8502 Rebawood	MTXCCCOM	Cellular Communications	1-M	11/29/2022	1/1/2023
			Water Plant # 1	Dr		Monthly Service Fee			
7311	HC132	HC132-WP1	Harris County MUD # 132 -	8502 Rebawood	PM1MGENLD	One Month Generator	1-M	12/2/2022	1/1/2023
			Water Plant # 1	Dr		Load Test PM			
						(Mechanical) must verify			
<u>7312</u>	HC132	HC132-WP2	Harris County MUD # 132 -	19441 W Lake	PM1MGENLD	One Month Generator	1-M	12/5/2022	1/1/2023
			Water Plant # 2	Houston Pkwy		Load Test PM		ļ ļ	
						(Mechanical) must verify			
<u>7958</u>	HC132	HC132-WP1-	HC132-WP1-GST1 is Ground	8502 Rebawood	ENV1YWSIN	1Y Water Storage Unit	12-M	1/28/2022	1/26/2023
		GST1	Storage Tank # 1 (GST1) for	Dr	Р	Inspection			
			Water Treatment Plant # 1						
			(WP1) in Harris County MUD #					ļ ļ	
			132 (HC132)		=			. /2.2 /2.2.2	
<u>7959</u>	HC132	HC132-WP1-	HC132-WP1-GST2 is Ground	8502 Rebawood	ENV1YWSIN	1Y Water Storage Unit	12-M	1/28/2022	1/26/2023
		GST2	Storage Tank # 2 (GST2) for	Dr	Р	Inspection		ļ ļ	
			Water Treatment Plant # 1					ļ ļ	
			(WP1) in Harris County MUD #					ļ ļ	
7060	HC132	HC132-WP1-	132 (HC132) HC132-WP1-HPT1 is Hydro-	8502 Rebawood	ENV1YWSIN	1Y Water Storage Unit	12-M	1/27/2022	1/26/2023
<u>7960</u>	IIC 132				EINVITWSIIN		I∠-IVI	1/21/2022	1/26/2023
		HPT1	pneumatic Pressure Tank # 1	Dr	Р	Inspection			
			(HPT1) for Water Treatment						
			Plant # 1 (WP1) in Harris					ļ ļ	
7061	HC132	HC132-WP1-	County MUD # 132 (HC132) HC132-WP1-HPT2 is Hydro-	8502 Rebawood	ENV1YWSIN	1Y Water Storage Unit	12-M	1/28/2022	1/26/2023
7301	110132	HPT2	pneumatic Pressure Tank # 2	Dr	P	Inspection	12-101	1/20/2022	1/20/2023
		111 12	(HPT2) for Water Treatment	Di .	'	Inspection			
			Plant # 1 (WP1) in Harris						
			County MUD # 132 (HC132).					ļ ļ	
7962	HC132	HC132-WP1-	HC132-WP1-HPT3 is Hydro-	8502 Rebawood	ENV1YWSIN	1Y Water Storage Unit	12-M	1/28/2022	1/26/2023
		HPT3	pneumatic Pressure Tank # 3	Dr	P	Inspection			
			(HPT3) for Water Treatment		-				
			Plant # 1 (WP1) in Harris						
			County MUD # 132 (HC132).					ļ ļ	
7954	HC132	HC132-WP2-	HC132-WP2-GST1 is Ground	19441 W Lake	ENV1YWSIN	1Y Water Storage Unit	12-M	1/27/2022	1/26/2023
		GST1	Storage Tank # 1 (GST1) for	Houston Pkwy	P	Inspection		ļ ļ	
			Water Treatment Plant # 2	,		·			
I			(WP2) in Harris County MUD #					[
			132 (HC132)						
7956	HC132	HC132-WP2-	HC132-WP2-GST2 is Ground	19441 W Lake		1Y Water Storage Unit	12-M		1/26/2023
1	1	GST2	Storage Tank # 2 (GST2) for	Houston Pkwy	P	Inspection	1]	
1	1		Water Treatment Plant # 2	1			1	· '	
1	1		(WP2) in Harris County MUD #	1			1]	
			132 (HC132)					<u> </u>	
<u>7963</u>	HC132	HC132-WP2-	HC132-WP2-HPT1 is Hydro-	19441 W Lake	ENV1YWSIN	1Y Water Storage Unit	12-M	1/28/2022	1/26/2023
1	1	HPT1	pneumatic Pressure Tank # 1	Houston Pkwy	P	Inspection	1]	
I			(HPT1) for Water Treatment					[
1	1		Plant # 2 (WP2) in Harris	1			1]	
	110405	110405 :::==	County MUD # 132 (HC132)	10111::::::::::::::::::::::::::::::::::	END/1001	0/04 - 2: :::	40.1	410-1	41000
<u>7957</u>	HC132	HC132-WP2-	HC132-WP2-HPT2 is Hydro-	19441 W Lake	ENV1YWSIN	1Y Water Storage Unit	12-M	1/27/2022	1/26/2023
1	1	HPT2	pneumatic Pressure Tank # 2	Houston Pkwy	Р	Inspection	1	· '	
I			(HPT2) for Water Treatment					[
1	1		Plant # 2 (WP2) in Harris	1			1]	
4004	HC132	UC122 I C4	County MUD # 132 (HC132).	8411 Fm 1960 Rd	DMSMADLD	Three Month	3-M	11/8/2022	2/4/2022
1394	110132	HC132-LS1	Harris County MUD # 132 - Lift		FINISINIADEK		J-1VI	11/0/2022	2/1/2023
1	1		Station # 1	E		Communication & Alarm	1	· '	
5000	HC132	HC132-I S1	Harris County MUD # 132 - Lift	8411 Fm 1960 Rd	DM1VTD CW	System PM (Electrical)	12-M	2/7/2020	2/4/2022
5069	110132	HC132-LS1	Station # 1	0+11 FIII 1900 K0	FIVITIROW	Annual Transfer Switch PM (Electrical) must	12-M	2/7/2020	2/1/2023
			Giation # 1	-				[
6285	HC132	HC132-LS1	Harris County MUD # 132 - Lift	8411 Fm 1960 Rd	PM6MMCKI V	verify work type Six Month Check Valve	2-M	10/7/2022	2/1/2023
0200			Station # 1	E	. MONINGINEV	PM (Mechanical) must	- '''	10,772022	2,1/2023
	1		Cidion # 1	-		verify work type	1]	
7 <u>4</u> 78	HC132	HC132-LS1	Harris County MUD # 132 - Lift	8411 Fm 1960 Pd	PMLSCI FAN	Lift Station Cleanup	6-M	8/25/2022	2/1/2023
1-10	1		Station # 1	E			l	5,25,2022	_, ,,_020
			10:00:011 // 1						

HC132 - InfraSMART (Scheduled Maintenance Asset Reliability Tracker)

13 Dec 2022 08:27:51AM CST

Go Green! Think before you print.

Sched#	District	Asset ID	Asset Description	Asset Address	Activity Code	Activity Description	Interval	Last Comp	Next Sched
<u>1395</u>	HC132	HC132-LS2	Harris County MUD # 132 - Lift	7603 Kings River	PM3MADLR	Three Month	3-M	11/9/2022	2/1/2023
			Station # 2	Pt		Communication & Alarm			
						Svstem PM (Electrical)			
<u>5070</u>	HC132	HC132-LS2	Harris County MUD # 132 - Lift	3.	PM1YTRSW	Annual Transfer Switch	12-M	3/12/2021	2/1/2023
			Station # 2	Pt		PM (Electrical) must			
						verify work type			-///
<u>6286</u>	HC132	HC132-LS2	Harris County MUD # 132 - Lift	_	PM6MMCKLV	Six Month Check Valve	6-M	8/22/2022	2/1/2023
			Station # 2	Pt		PM (Mechanical) must			
						verify work type			-///
<u>1396</u>	HC132	HC132-LS3	Harris County MUD # 132 - Lift		PM3MADLR	Three Month	3-M	11/9/2022	2/1/2023
			Station # 3	Point Dr		Communication & Alarm			
5074	110400	110400 1 00	Hamis County MUD # 400 Life	04040	DMANTDOW	System PM (Electrical)	12-M	0/0/0000	0/4/0000
5071	HC132	HC132-LS3	Harris County MUD # 132 - Lift		PM1YTRSW	Annual Transfer Switch	12-IVI	2/2/2022	2/1/2023
			Station # 3	Point Dr		PM (Electrical) must			
1207	HC132	HC132-WP1	Harris County MIID # 122	8502 Rebawood	PM3MADLR	verify work type Three Month	3-M	11/10/2022	2/1/2023
1397	TC 132	HC132-WP1	Harris County MUD # 132 - Water Plant # 1		PIVISIVIADER	Communication & Alarm	3-IVI	11/10/2022	2/1/2023
			water Plant # 1	Dr					
5072	HC132	HC132-WP1	Harris County MUD # 132 -	8502 Rebawood	PM1YTRSW	System PM (Electrical) Annual Transfer Switch	12-M	2/2/2022	2/1/2023
3072	110132	110132-4411	Water Plant # 1	Dr	FWHITIKSW	PM (Electrical) must	12-101	2/2/2022	2/1/2023
			Water Flam # 1	DI		verify work type			
1308	HC132	HC132-WP2	Harris County MUD # 132 -	19441 W Lake	PM3MADLR	Three Month	3-M	11/10/2022	2/1/2023
1550	110102	110102 771 2	Water Plant # 2	Houston Pkwy	MONADER	Communication & Alarm	O 101	11/10/2022	2, 1/2023
			vvator riant // 2	i loudion i kwy		System PM (Electrical)			
5073	HC132	HC132-WP2	Harris County MUD # 132 -	19441 W Lake	PM1YTRSW	Annual Transfer Switch	12-M	2/2/2022	2/1/2023
			Water Plant # 2	Houston Pkwy		PM (Electrical) must			. ,
				,		verify work type			

Harris County Municipal Utility District No. 132				
DISPOSITION	NUMBER OF CALLS	PERCENTAGE		
Adjustment Requests	0	0.00%		
Billing Inquiries	55	38.73%		
Call Back no Answer	0	0.00%		
Current Resident/Pulled Meter	2	1.41%		
Delinquency	24	16.90%		
Escalation	1	0.70%		
General Account Inquiries	23	16.20%		
High Consumption	1	0.70%		
IVR/AVR Payment Inquiries	0	0.00%		
Misapplied Payment	0	0.00%		
Miscellaneous	1	0.70%		
MVI	11	7.75%		
MVI/MVO	0	0.00%		
MVO	6	4.23%		
New Service	5	3.52%		
No Water	4	2.82%		
Outbound call to Area Manager/ Other De	1	0.70%		
Password Reset	0	0.00%		
Payment Plan	1	0.70%		
Policy Dispute	0	0.00%		
Reread	3	2.11%		
Service Outages/Leaks	1	0.70%		
Smart Meter Inquiries	0	0.00%		
Tax Assessor	1	0.70%		
Trash Inquiry	0	0.00%		
Water Quality Concern	2	1.41%		

Sample	PWSID	PWS Name	Cample Cite	County	Collection	Collection	Collector	Analysis	System	Sample	Source	Chlorine	Total	E. coli
ID	PWSID	PW5 Name	Sample Site	County	Date	Time	Collector	Time	Туре	Туре	Source	mg/L	Coliform	E. COII
11220351	1010616	HC MUD 132	7722 Twelth Fairway	Harris	11/02/22	12:45	RD	18:30	Public	Distribution	Well	2.80	not found	not found
11220352	1010616	HC MUD 132	20327 Sunny Shore	Harris	11/02/22	12:52	RD	18:30	Public	Distribution	Well	2.30	not found	not found
11220353	1010616	HC MUD 132	20335 Atascocita Shores	Harris	11/02/22	12:59	RD	18:30	Public	Distribution	Well	3.00	not found	not found
11220354	1010616	HC MUD 132	8338 Bunker Bend	Harris	11/02/22	13:06	RD	18:30	Public	Distribution	Well	3.30	not found	not found
11220355	1010616	HC MUD 132	8702 Summit Pines	Harris	11/02/22	13:13	RD	18:30	Public	Distribution	Well	2.40	not found	not found
11222603	1010616	HC MUD 132	7722 Twelth Fairway	Harris	11/17/22	10:39	RD	19:00	Public	Distribution	Well	2.30	not found	not found
11222604	1010616	HC MUD 132	Woods on Fairway 16	Harris	11/17/22	10:46	RD	19:00	Public	Distribution	Well	1.92	not found	not found
11222605	1010616	HC MUD 132	8602 Pine Shores	Harris	11/17/22	10:53	RD	19:00	Public	Distribution	Well	2.00	not found	not found
11222606	1010616	HC MUD 132	8702 Summit Pines	Harris	11/17/22	11:02	RD	19:00	Public	Distribution	Well	2.40	not found	not found
11222616	1010616	HC MUD 132	7068 FM 1960 24 Fitness	Harris	11/17/22	12:18	RD	19:00	Public	Distribution	Well	1.64	not found	not found

ACCOUNT NUME	BENAME	SERVICE ADDRESS	MTR SIZE	STATUS
132-00001-03	KRP LP WALTERS WEDDING ESTATES	COUNTRY CLUB/SUNNY SHORES	'4"	Regular
132-00004-04	CURRENT TENANT	8913 FM 1960 EAST	'1"	Regular
132-00006-00	ATASCOCITA\BOONE JV	FM 1960 E	witz en de si	3 Regular
132-00006-00	-Compound-	FM 1960 E		3 Regular
132-00009-00	ATAS LUTHERAN CHURCH	7927 FM 1960 E	'2"	Regular
132-00017-00	SUNCHASE AMERICAN	19800 ATASCOCITA SHORES DR	'6"	Regular
132-00017-00	-Compound-	19800 ATASCOCITA SHORES DR	'6"	Regular
132-00019-02	PINEHURST CENTER LLC	8005 FM 1960 E SC	'2"	Regular
132-00022-03	ATASCOCITA PLAZA	7500 ATASCOCITA RD	'2"	Regular
132-00024-03	CSIM FM 1960 OPERATOR LLC	7132 FM 1960 E BLDG A	'2"	Regular
132-00025-01	99 CENT ONLY STORES TEXAS	7130 FM 1960 E BLDG B	'2"	Regular
132-00028-02	BK 1960 LTD	7132 FM 1960 E BLDG C	'2"	Regular
132-00031-03	13 FITNESS ECHO LANE LLN	7068 FM 1960 E	'2"	Regular
132-00034-03	ATASCOCITA PLAZA	6900 FM 1960 E	1 1/2	2 Regular
132-00043-01	LANDMARK INDUSTRIES ENERGY LLC	7435 FM 1960 EAST		2 Regular
132-00044-02	LA VILLA MEXICAN RESTAURAN	7920 FM 1960 E		2 Regular
132-00046-00	ATAS CIA	ENTRANCE SPRINKLERS	'2"	Regular
132-00047-00	ATAS CIA	1960 ATAS PINEHURST-SPR	'1 1/2"	Regular
132-00049-05	2 ML ATASCOCITA LLC	7500 ATASCOCITA/SEE A MANAGER	'2"	Regular
132-00049-05	-Compound-	7500 ATASCOCITA/SEE A MANAGER		Regular
132-00052-03	ATASCOCITA PLAZA	SPRINKLER METER	'1 1/2"	Regular
132-00057-01	WOODS ON THE FAIRWAY	8311 FM 1960 E	'4"	Regular
132-00064-01	KINGS RIVER TRAIL ASSO INC.	NE COR 1960/KINGS PKY		2 Regular
132-00065-00	HUMBLE I S D	KWD GLEN/KINGS PKWY	'4"	Regular
132-00066-01	HARRIS COUNTY AUDITOR	1960 PINEHURST TRAIL CIR	'2"	Regular
132-00068-01	CNR QSR HOLDINGS LLC	7417 FM 1960 E(SPK)	'1"	Regular
132-00075-02	NMP KINGWOOD GLEN LLC	19250 W LK HOU PKY/FM 1960	1 1/2	2 Regular
132-00076-01	KROGER 034-318	19250 W LK HOU PKY/FM 1960	'2"	Regular
132-00077-01	NMP KINGWOOD GLEN LLC	19250 W LK HOU/FM 1960 E	'1 1/2"	
132-00077-01 132-00083-01	NMP KINGWOOD GLEN LLC COMPASS BANK	19250 W LK HOU/FM 1960 E 7525 FM 1960 E-SPK	'1 1/2" 1 1/2	Regular
			600 C 100 B 1 1 1 1 1 1 1 1 1 1 1 1 1 1 1 1 1	Regular 2 Regular
132-00083-01	COMPASS BANK	7525 FM 1960 E-SPK	1 1/2	Regular 2 Regular Regular
132-00083-01 132-00084-01	COMPASS BANK VERANDA AT LAKE HOUSTON	7525 FM 1960 E-SPK 8300 FM 1960 E	1 1/2	Regular 2 Regular Regular 2 Regular
132-00083-01 132-00084-01 132-00085-01	COMPASS BANK VERANDA AT LAKE HOUSTON HOUSTON LAKEPOINTE APT-SPK	7525 FM 1960 E-SPK 8300 FM 1960 E 8300 FM 1960 E	1 1/2	Regular 2 Regular Regular 2 Regular 2 Regular 2 Regular
132-00083-01 132-00084-01 132-00085-01 132-00093-00	COMPASS BANK VERANDA AT LAKE HOUSTON HOUSTON LAKEPOINTE APT-SPK KINGS RIVER VILLAGE	7525 FM 1960 E-SPK 8300 FM 1960 E 8300 FM 1960 E 3 KINGS RVR CT/ATAS POINT	1 1/2	Regular 2 Regular Regular 2 Regular 2 Regular Regular Regular
132-00083-01 132-00084-01 132-00085-01 132-00093-00 132-00786-01	COMPASS BANK VERANDA AT LAKE HOUSTON HOUSTON LAKEPOINTE APT-SPK KINGS RIVER VILLAGE WHITEWATER EXPRESS CAR WASH	7525 FM 1960 E-SPK 8300 FM 1960 E 8300 FM 1960 E 3 KINGS RVR CT/ATAS POINT 8514 FM 1960 E	1 1/2 '4"	Regular 2 Regular Regular 2 Regular 2 Regular 2 Regular
132-00083-01 132-00084-01 132-00085-01 132-00093-00 132-00786-01 132-01662-00	COMPASS BANK VERANDA AT LAKE HOUSTON HOUSTON LAKEPOINTE APT-SPK KINGS RIVER VILLAGE WHITEWATER EXPRESS CAR WASH HEB #498 ATASCOCITA	7525 FM 1960 E-SPK 8300 FM 1960 E 8300 FM 1960 E 3 KINGS RVR CT/ATAS POINT 8514 FM 1960 E 7405 FM 1960 E-W LAKE HOUSTON	1 1/3 '4" '2 '3" '2"	Regular 2 Regular Regular 2 Regular 2 Regular Regular Regular Regular
132-00083-01 132-00084-01 132-00085-01 132-00093-00 132-00786-01 132-01662-00 132-01663-05	COMPASS BANK VERANDA AT LAKE HOUSTON HOUSTON LAKEPOINTE APT-SPK KINGS RIVER VILLAGE WHITEWATER EXPRESS CAR WASH HEB #498 ATASCOCITA W F LAKE HOUSTON LLC	7525 FM 1960 E-SPK 8300 FM 1960 E 8300 FM 1960 E 3 KINGS RVR CT/ATAS POINT 8514 FM 1960 E 7405 FM 1960 E-W LAKE HOUSTON 7405 FM 1960 E-W LAKE HOUSTON	1 1/3 '4" '2 '3" '2"	Regular 2 Regular Regular 2 Regular 2 Regular Regular Regular
132-00083-01 132-00084-01 132-00085-01 132-00093-00 132-00786-01 132-01662-00 132-01663-05 132-01690-04	COMPASS BANK VERANDA AT LAKE HOUSTON HOUSTON LAKEPOINTE APT-SPK KINGS RIVER VILLAGE WHITEWATER EXPRESS CAR WASH HEB #498 ATASCOCITA W F LAKE HOUSTON LLC KNS PROPERTIES LLC	7525 FM 1960 E-SPK 8300 FM 1960 E 8300 FM 1960 E 3 KINGS RVR CT/ATAS POINT 8514 FM 1960 E 7405 FM 1960 E-W LAKE HOUSTON 7405 FM 1960 E-W LAKE HOUSTON 8530 FM 1960 E 6626 FM 1960 E-FIRE LINE	1 1/3 '4" '2 '3" '2" 1 1/3	Regular
132-00083-01 132-00084-01 132-00085-01 132-00093-00 132-00786-01 132-01662-00 132-01663-05 132-01690-04 132-01691-00	COMPASS BANK VERANDA AT LAKE HOUSTON HOUSTON LAKEPOINTE APT-SPK KINGS RIVER VILLAGE WHITEWATER EXPRESS CAR WASH HEB #498 ATASCOCITA W F LAKE HOUSTON LLC KNS PROPERTIES LLC WALMART STORES INC	7525 FM 1960 E-SPK 8300 FM 1960 E 8300 FM 1960 E 3 KINGS RVR CT/ATAS POINT 8514 FM 1960 E 7405 FM 1960 E-W LAKE HOUSTON 7405 FM 1960 E-W LAKE HOUSTON 8530 FM 1960 E	1 1/2 '4" '2 '3" '2" 1 1/2 '8"	Regular
132-00083-01 132-00084-01 132-00085-01 132-00093-00 132-00786-01 132-01662-00 132-01663-05 132-01690-04 132-01691-00 132-01731-00	COMPASS BANK VERANDA AT LAKE HOUSTON HOUSTON LAKEPOINTE APT-SPK KINGS RIVER VILLAGE WHITEWATER EXPRESS CAR WASH HEB #498 ATASCOCITA W F LAKE HOUSTON LLC KNS PROPERTIES LLC WALMART STORES INC JACKSON PROPERTIES II	7525 FM 1960 E-SPK 8300 FM 1960 E 8300 FM 1960 E 3 KINGS RVR CT/ATAS POINT 8514 FM 1960 E 7405 FM 1960 E-W LAKE HOUSTON 7405 FM 1960 E-W LAKE HOUSTON 8530 FM 1960 E 6626 FM 1960 E-FIRE LINE 6300 FM 1960 E-RETAIL CNTR	1 1/3 '4" '2 '3" '2" 1 1/3 '8" '2"	Regular
132-00083-01 132-00084-01 132-00085-01 132-00093-00 132-01662-00 132-01663-05 132-01691-00 132-01731-00 132-01751-00	COMPASS BANK VERANDA AT LAKE HOUSTON HOUSTON LAKEPOINTE APT-SPK KINGS RIVER VILLAGE WHITEWATER EXPRESS CAR WASH HEB #498 ATASCOCITA W F LAKE HOUSTON LLC KNS PROPERTIES LLC WALMART STORES INC JACKSON PROPERTIES II LAKEFOREST APTS	7525 FM 1960 E-SPK 8300 FM 1960 E 8300 FM 1960 E 3 KINGS RVR CT/ATAS POINT 8514 FM 1960 E 7405 FM 1960 E-W LAKE HOUSTON 7405 FM 1960 E-W LAKE HOUSTON 8530 FM 1960 E 6626 FM 1960 E-FIRE LINE 6300 FM 1960 E-RETAIL CNTR 19780 ATASCOCITA SHORES DR	1 1/3 '4" '2 '3" '2" 1 1/3 '8" '2" '6" '6"	Regular
132-00083-01 132-00084-01 132-00085-01 132-00093-00 132-01662-00 132-01663-05 132-01691-00 132-01751-00 132-01751-00	COMPASS BANK VERANDA AT LAKE HOUSTON HOUSTON LAKEPOINTE APT-SPK KINGS RIVER VILLAGE WHITEWATER EXPRESS CAR WASH HEB #498 ATASCOCITA W F LAKE HOUSTON LLC KNS PROPERTIES LLC WALMART STORES INC JACKSON PROPERTIES II LAKEFOREST APTS -Compound-	7525 FM 1960 E-SPK 8300 FM 1960 E 8300 FM 1960 E 3 KINGS RVR CT/ATAS POINT 8514 FM 1960 E 7405 FM 1960 E-W LAKE HOUSTON 7405 FM 1960 E-W LAKE HOUSTON 8530 FM 1960 E 6626 FM 1960 E-FIRE LINE 6300 FM 1960 E-RETAIL CNTR 19780 ATASCOCITA SHORES DR 19780 ATASCOCITA SHORES DR	1 1/3 '4" '2 '3" '2" 1 1/3 '8" '2" '6" '6"	Regular
132-00083-01 132-00084-01 132-00085-01 132-00093-00 132-01662-00 132-01663-05 132-01691-00 132-01751-00 132-01751-00 132-01763-01	COMPASS BANK VERANDA AT LAKE HOUSTON HOUSTON LAKEPOINTE APT-SPK KINGS RIVER VILLAGE WHITEWATER EXPRESS CAR WASH HEB #498 ATASCOCITA W F LAKE HOUSTON LLC KNS PROPERTIES LLC WALMART STORES INC JACKSON PROPERTIES II LAKEFOREST APTS -Compound- HUMBLE WILLIS LP(COM)	7525 FM 1960 E-SPK 8300 FM 1960 E 8300 FM 1960 E 3 KINGS RVR CT/ATAS POINT 8514 FM 1960 E 7405 FM 1960 E-W LAKE HOUSTON 7405 FM 1960 E-W LAKE HOUSTON 8530 FM 1960 E 6626 FM 1960 E-FIRE LINE 6300 FM 1960 E-RETAIL CNTR 19780 ATASCOCITA SHORES DR 6400 FM 1960 E	1 1/3 '4" '2 '3" '2" 1 1/3 '8" '2" '6" '6"	Regular Regular 2 Regular 2 Regular 2 Regular
132-00083-01 132-00084-01 132-00085-01 132-0093-00 132-01662-00 132-01663-05 132-01690-04 132-01691-00 132-01731-00 132-01751-00 132-01763-01 132-01764-01	COMPASS BANK VERANDA AT LAKE HOUSTON HOUSTON LAKEPOINTE APT-SPK KINGS RIVER VILLAGE WHITEWATER EXPRESS CAR WASH HEB #498 ATASCOCITA W F LAKE HOUSTON LLC KNS PROPERTIES LLC WALMART STORES INC JACKSON PROPERTIES II LAKEFOREST APTS -Compound- HUMBLE WILLIS LP(COM) HUMBLE WILLIS LP	7525 FM 1960 E-SPK 8300 FM 1960 E 8300 FM 1960 E 3 KINGS RVR CT/ATAS POINT 8514 FM 1960 E 7405 FM 1960 E-W LAKE HOUSTON 7405 FM 1960 E-W LAKE HOUSTON 8530 FM 1960 E 6626 FM 1960 E-FIRE LINE 6300 FM 1960 E-RETAIL CNTR 19780 ATASCOCITA SHORES DR 19780 ATASCOCITA SHORES DR 6400 FM 1960 E 6400 FM 1960 E	1 1/2 '4" '2 '3" '2" 1 1/2 '8" '6" '6" '1 1/2"	Regular Regular 2 Regular 2 Regular 2 Regular
132-00083-01 132-00084-01 132-00085-01 132-00093-00 132-01662-00 132-01663-05 132-01690-04 132-01691-00 132-01751-00 132-01751-00 132-01763-01 132-01764-01 132-01788-01	COMPASS BANK VERANDA AT LAKE HOUSTON HOUSTON LAKEPOINTE APT-SPK KINGS RIVER VILLAGE WHITEWATER EXPRESS CAR WASH HEB #498 ATASCOCITA W F LAKE HOUSTON LLC KNS PROPERTIES LLC WALMART STORES INC JACKSON PROPERTIES II LAKEFOREST APTS -Compound- HUMBLE WILLIS LP(COM) HUMBLE WILLIS LP DESTINATON PET	7525 FM 1960 E-SPK 8300 FM 1960 E 8300 FM 1960 E 3 KINGS RVR CT/ATAS POINT 8514 FM 1960 E 7405 FM 1960 E-W LAKE HOUSTON 7405 FM 1960 E-W LAKE HOUSTON 8530 FM 1960 E 6626 FM 1960 E-FIRE LINE 6300 FM 1960 E-RETAIL CNTR 19780 ATASCOCITA SHORES DR 19780 ATASCOCITA SHORES DR 6400 FM 1960 E 6400 FM 1960 E 6400 FM 1960 E-IRRIGATION 7819 FM 1960 E	1 1/3 '4" '2 '3" '2" 1 1/3 '8" '2" '6" '6" '1 1/2" '1 1/2"	Regular
132-00083-01 132-00084-01 132-00085-01 132-00093-00 132-01662-00 132-01663-05 132-01690-04 132-01691-00 132-01751-00 132-01751-00 132-01763-01 132-01764-01 132-01788-01 132-01837-00	COMPASS BANK VERANDA AT LAKE HOUSTON HOUSTON LAKEPOINTE APT-SPK KINGS RIVER VILLAGE WHITEWATER EXPRESS CAR WASH HEB #498 ATASCOCITA W F LAKE HOUSTON LLC KNS PROPERTIES LLC WALMART STORES INC JACKSON PROPERTIES II LAKEFOREST APTS -Compound- HUMBLE WILLIS LP(COM) HUMBLE WILLIS LP DESTINATON PET PETCO ANIMAL SUPPLIES #1466	7525 FM 1960 E-SPK 8300 FM 1960 E 8300 FM 1960 E 3 KINGS RVR CT/ATAS POINT 8514 FM 1960 E 7405 FM 1960 E-W LAKE HOUSTON 7405 FM 1960 E-W LAKE HOUSTON 8530 FM 1960 E 6626 FM 1960 E-FIRE LINE 6300 FM 1960 E-RETAIL CNTR 19780 ATASCOCITA SHORES DR 19780 ATASCOCITA SHORES DR 6400 FM 1960 E 6400 FM 1960 E 6400 FM 1960 E 7067 FM 1960 E	1 1/3 '4" '2 '3" '2" 1 1/3 '8" '2" '6" '6" '1 1/2" '1 1/2" '2"	Regular
132-00083-01 132-00084-01 132-00085-01 132-00093-00 132-01662-00 132-01663-05 132-01691-00 132-01731-00 132-01751-00 132-01763-01 132-01764-01 132-01838-00 132-01838-00 132-01838-00 132-01868-00	COMPASS BANK VERANDA AT LAKE HOUSTON HOUSTON LAKEPOINTE APT-SPK KINGS RIVER VILLAGE WHITEWATER EXPRESS CAR WASH HEB #498 ATASCOCITA W F LAKE HOUSTON LLC KNS PROPERTIES LLC WALMART STORES INC JACKSON PROPERTIES II LAKEFOREST APTS -Compound- HUMBLE WILLIS LP(COM) HUMBLE WILLIS LP DESTINATON PET PETCO ANIMAL SUPPLIES #1466 OFFICE DEPOT #2661	7525 FM 1960 E-SPK 8300 FM 1960 E 8300 FM 1960 E 3 KINGS RVR CT/ATAS POINT 8514 FM 1960 E 7405 FM 1960 E-W LAKE HOUSTON 7405 FM 1960 E-W LAKE HOUSTON 8530 FM 1960 E 6626 FM 1960 E-FIRE LINE 6300 FM 1960 E-RETAIL CNTR 19780 ATASCOCITA SHORES DR 19780 ATASCOCITA SHORES DR 6400 FM 1960 E 6400 FM 1960 E 6400 FM 1960 E 7067 FM 1960 E 7065 FM 1960 E	1 1/3 '4" '2 '3" '2" 1 1/3 '8" '2" '6" '6" '1 1/2" '1 1/2" '2" '2"	Regular
132-00083-01 132-00084-01 132-00085-01 132-00093-00 132-01662-00 132-01663-05 132-01691-00 132-01751-00 132-01751-00 132-01763-01 132-01788-01 132-01838-00 132-01838-00 132-01838-00 132-01878-01	COMPASS BANK VERANDA AT LAKE HOUSTON HOUSTON LAKEPOINTE APT-SPK KINGS RIVER VILLAGE WHITEWATER EXPRESS CAR WASH HEB #498 ATASCOCITA W F LAKE HOUSTON LLC KNS PROPERTIES LLC WALMART STORES INC JACKSON PROPERTIES II LAKEFOREST APTS -Compound- HUMBLE WILLIS LP(COM) HUMBLE WILLIS LP DESTINATON PET PETCO ANIMAL SUPPLIES #1466 OFFICE DEPOT #2661 OVERSTOCK FURNITURE & MATTRESS	7525 FM 1960 E-SPK 8300 FM 1960 E 8300 FM 1960 E 3 KINGS RVR CT/ATAS POINT 8514 FM 1960 E 7405 FM 1960 E-W LAKE HOUSTON 7405 FM 1960 E-W LAKE HOUSTON 8530 FM 1960 E 6626 FM 1960 E-FIRE LINE 6300 FM 1960 E-RETAIL CNTR 19780 ATASCOCITA SHORES DR 6400 FM 1960 E 6400 FM 1960 E 6400 FM 1960 E 7067 FM 1960 E 7067 FM 1960 E 7065 FM 1960 E	1 1/3 '4" '2 '3" '2" 1 1/3 '8" '2" '6" '6" '1 1/2" '2" '2" '2" '2"	Regular
132-00083-01 132-00084-01 132-00085-01 132-00093-00 132-01662-00 132-01663-05 132-01691-00 132-01731-00 132-01751-00 132-01763-01 132-01764-01 132-01838-00 132-01838-00 132-01838-00 132-01868-00	COMPASS BANK VERANDA AT LAKE HOUSTON HOUSTON LAKEPOINTE APT-SPK KINGS RIVER VILLAGE WHITEWATER EXPRESS CAR WASH HEB #498 ATASCOCITA W F LAKE HOUSTON LLC KNS PROPERTIES LLC WALMART STORES INC JACKSON PROPERTIES II LAKEFOREST APTS -Compound- HUMBLE WILLIS LP(COM) HUMBLE WILLIS LP DESTINATON PET PETCO ANIMAL SUPPLIES #1466 OFFICE DEPOT #2661 OVERSTOCK FURNITURE & MATTRESS 706800 WELLS FARGO	7525 FM 1960 E-SPK 8300 FM 1960 E 8300 FM 1960 E 3 KINGS RVR CT/ATAS POINT 8514 FM 1960 E 7405 FM 1960 E-W LAKE HOUSTON 7405 FM 1960 E-W LAKE HOUSTON 8530 FM 1960 E 6626 FM 1960 E-FIRE LINE 6300 FM 1960 E-RETAIL CNTR 19780 ATASCOCITA SHORES DR 19780 ATASCOCITA SHORES DR 6400 FM 1960 E 6400 FM 1960 E 7067 FM 1960 E 7065 FM 1960 E 7063 FM 1960 E 7063 FM 1960 E	1 1/3 '4" '2 '3" '2" 1 1/3 '8" '2" '6" '6" '1 1/2" '2" '2" '2" '1"	Regular
132-00083-01 132-00084-01 132-00085-01 132-00093-00 132-01662-00 132-01663-05 132-01691-00 132-01751-00 132-01751-00 132-01763-01 132-01788-01 132-01838-00 132-01838-00 132-01838-00 132-01878-01	COMPASS BANK VERANDA AT LAKE HOUSTON HOUSTON LAKEPOINTE APT-SPK KINGS RIVER VILLAGE WHITEWATER EXPRESS CAR WASH HEB #498 ATASCOCITA W F LAKE HOUSTON LLC KNS PROPERTIES LLC WALMART STORES INC JACKSON PROPERTIES II LAKEFOREST APTS -Compound- HUMBLE WILLIS LP(COM) HUMBLE WILLIS LP DESTINATON PET PETCO ANIMAL SUPPLIES #1466 OFFICE DEPOT #2661 OVERSTOCK FURNITURE & MATTRESS 706800 WELLS FARGO TARGET STORE T2389 KOHLS DEPT STORE #11236	7525 FM 1960 E-SPK 8300 FM 1960 E 8300 FM 1960 E 3 KINGS RVR CT/ATAS POINT 8514 FM 1960 E 7405 FM 1960 E-W LAKE HOUSTON 7405 FM 1960 E-W LAKE HOUSTON 8530 FM 1960 E 6626 FM 1960 E-FIRE LINE 6300 FM 1960 E-RETAIL CNTR 19780 ATASCOCITA SHORES DR 19780 ATASCOCITA SHORES DR 6400 FM 1960 E 6400 FM 1960 E 7067 FM 1960 E 7063 FM 1960 E 7063 FM 1960 E 7411 FM 1960 E IRR 6931 FM 1960 E	1 1/3 '4" '2 '3" '2" 1 1/3 '8" '2" '6" '6" '1 1/2" '2 " '2" '2" '1" '2"	Regular
132-00083-01 132-00084-01 132-00085-01 132-00093-00 132-01662-00 132-01663-05 132-01691-00 132-01751-00 132-01751-00 132-01764-01 132-01788-01 132-01838-00 132-01888-00 132-01878-01 132-01879-01	COMPASS BANK VERANDA AT LAKE HOUSTON HOUSTON LAKEPOINTE APT-SPK KINGS RIVER VILLAGE WHITEWATER EXPRESS CAR WASH HEB #498 ATASCOCITA W F LAKE HOUSTON LLC KNS PROPERTIES LLC WALMART STORES INC JACKSON PROPERTIES II LAKEFOREST APTS -Compound- HUMBLE WILLIS LP(COM) HUMBLE WILLIS LP DESTINATON PET PETCO ANIMAL SUPPLIES #1466 OFFICE DEPOT #2661 OVERSTOCK FURNITURE & MATTRESS 706800 WELLS FARGO TARGET STORE T2389 TARGET STORE T2389	7525 FM 1960 E-SPK 8300 FM 1960 E 8300 FM 1960 E 3 KINGS RVR CT/ATAS POINT 8514 FM 1960 E 7405 FM 1960 E-W LAKE HOUSTON 7405 FM 1960 E-W LAKE HOUSTON 8530 FM 1960 E 6626 FM 1960 E-FIRE LINE 6300 FM 1960 E-RETAIL CNTR 19780 ATASCOCITA SHORES DR 19780 ATASCOCITA SHORES DR 6400 FM 1960 E 6400 FM 1960 E 7067 FM 1960 E 7067 FM 1960 E 7063 FM 1960 E 7063 FM 1960 E 7411 FM 1960 E IRR 6931 FM 1960 E 6931 FM 1960 E-IRRIGATION	1 1/3 '4" '2 '3" '2" 1 1/3 '8" '2" '6" '6" '1 1/2" '2" '2" '2" '1" '2" '2" '2"	Regular
132-00083-01 132-00084-01 132-00085-01 132-00093-00 132-01662-00 132-01663-05 132-01690-04 132-01691-00 132-01751-00 132-01751-00 132-01764-01 132-01788-01 132-01838-00 132-01838-00 132-01838-00 132-01878-01 132-01878-01 132-01878-01 132-01878-01	COMPASS BANK VERANDA AT LAKE HOUSTON HOUSTON LAKEPOINTE APT-SPK KINGS RIVER VILLAGE WHITEWATER EXPRESS CAR WASH HEB #498 ATASCOCITA W F LAKE HOUSTON LLC KNS PROPERTIES LLC WALMART STORES INC JACKSON PROPERTIES II LAKEFOREST APTS -Compound- HUMBLE WILLIS LP(COM) HUMBLE WILLIS LP DESTINATON PET PETCO ANIMAL SUPPLIES #1466 OFFICE DEPOT #2661 OVERSTOCK FURNITURE & MATTRESS 706800 WELLS FARGO TARGET STORE T2389 KOHLS DEPT STORE #11236	7525 FM 1960 E-SPK 8300 FM 1960 E 8300 FM 1960 E 3 KINGS RVR CT/ATAS POINT 8514 FM 1960 E 7405 FM 1960 E-W LAKE HOUSTON 7405 FM 1960 E-W LAKE HOUSTON 8530 FM 1960 E 6626 FM 1960 E-FIRE LINE 6300 FM 1960 E-FIRE LINE 19780 ATASCOCITA SHORES DR 19780 ATASCOCITA SHORES DR 6400 FM 1960 E 6400 FM 1960 E 7067 FM 1960 E 7067 FM 1960 E 7063 FM 1960 E 7063 FM 1960 E 7411 FM 1960 E IRR 6931 FM 1960 E 6931 FM 1960 E 6931 FM 1960 E	1 1/3 '4" '2 '3" '2" 1 1/3 '8" '2" '6" '6" '1 1/2" '1 1/2" '2" '2" '1" '2" '2" '1 1/2"	Regular
132-00083-01 132-00084-01 132-00085-01 132-00093-00 132-01662-00 132-01663-05 132-01690-04 132-01691-00 132-01751-00 132-01751-00 132-01764-01 132-01788-01 132-01838-00 132-01838-00 132-01838-00 132-01838-01 132-01888-01 132-01888-01 132-01888-01 132-01888-01 132-01888-01	COMPASS BANK VERANDA AT LAKE HOUSTON HOUSTON LAKEPOINTE APT-SPK KINGS RIVER VILLAGE WHITEWATER EXPRESS CAR WASH HEB #498 ATASCOCITA W F LAKE HOUSTON LLC KNS PROPERTIES LLC WALMART STORES INC JACKSON PROPERTIES II LAKEFOREST APTS -Compound- HUMBLE WILLIS LP(COM) HUMBLE WILLIS LP DESTINATON PET PETCO ANIMAL SUPPLIES #1466 OFFICE DEPOT #2661 OVERSTOCK FURNITURE & MATTRESS 706800 WELLS FARGO TARGET STORE T2389 TARGET STORE T2389 KOHLS DEPT STORE #11236 KOHLS DEPT STORE #11236	7525 FM 1960 E-SPK 8300 FM 1960 E 8300 FM 1960 E 3 KINGS RVR CT/ATAS POINT 8514 FM 1960 E 7405 FM 1960 E-W LAKE HOUSTON 7405 FM 1960 E-W LAKE HOUSTON 8530 FM 1960 E 6626 FM 1960 E-FIRE LINE 6300 FM 1960 E-RETAIL CNTR 19780 ATASCOCITA SHORES DR 19780 ATASCOCITA SHORES DR 6400 FM 1960 E 6400 FM 1960 E 7067 FM 1960 E 7067 FM 1960 E 7063 FM 1960 E 7063 FM 1960 E 7063 FM 1960 E 7411 FM 1960 E 6931 FM 1960 E 6931 FM 1960 E 7301 FM 1960 E 7301 FM 1960 E	1 1/3 '4" '2 '3" '2" 1 1/3 '8" '2" '6" '6" '1 1/2" '1 1/2" '2" '2" '1" '2" '1 1/2" '1 1/2" '1 1/2"	Regular
132-00083-01 132-00084-01 132-00085-01 132-00093-00 132-01662-00 132-01663-05 132-01691-00 132-01751-00 132-01751-00 132-01763-01 132-01788-01 132-01838-00 132-01838-00 132-01838-00 132-01886-00 132-01880-01 132-01881-01 132-01886-01	COMPASS BANK VERANDA AT LAKE HOUSTON HOUSTON LAKEPOINTE APT-SPK KINGS RIVER VILLAGE WHITEWATER EXPRESS CAR WASH HEB #498 ATASCOCITA W F LAKE HOUSTON LLC KNS PROPERTIES LLC WALMART STORES INC JACKSON PROPERTIES II LAKEFOREST APTS -Compound- HUMBLE WILLIS LP(COM) HUMBLE WILLIS LP DESTINATON PET PETCO ANIMAL SUPPLIES #1466 OFFICE DEPOT #2661 OVERSTOCK FURNITURE & MATTRESS 706800 WELLS FARGO TARGET STORE T2389 TARGET STORE T2389 KOHLS DEPT STORE #11236 KOHLS DEPT STORE #11236 GIL 7203 TEXAS LLC	7525 FM 1960 E-SPK 8300 FM 1960 E 8300 FM 1960 E 3 KINGS RVR CT/ATAS POINT 8514 FM 1960 E 7405 FM 1960 E-W LAKE HOUSTON 7405 FM 1960 E-W LAKE HOUSTON 8530 FM 1960 E 6626 FM 1960 E-FIRE LINE 6300 FM 1960 E-RETAIL CNTR 19780 ATASCOCITA SHORES DR 19780 ATASCOCITA SHORES DR 6400 FM 1960 E 6400 FM 1960 E 7067 FM 1960 E 7067 FM 1960 E 7063 FM 1960 E 7063 FM 1960 E 7411 FM 1960 E 6931 FM 1960 E 6931 FM 1960 E 7301 FM 1960 E-IRRIGATION	1 1/3 '4" '2 '3" '2" '6" '6" '1 1/2" '2" '2" '1" '2" '1 1/2" '1 1/2" '2" '1 1/2" '2" '1 1/2" '2"	Regular
132-00083-01 132-00084-01 132-00085-01 132-00093-00 132-01662-00 132-01663-05 132-01691-00 132-01751-00 132-01751-00 132-01763-01 132-01788-01 132-01838-00 132-01838-00 132-01838-00 132-01838-01 132-01881-01 132-01881-01 132-01886-01 132-01887-02	COMPASS BANK VERANDA AT LAKE HOUSTON HOUSTON LAKEPOINTE APT-SPK KINGS RIVER VILLAGE WHITEWATER EXPRESS CAR WASH HEB #498 ATASCOCITA W F LAKE HOUSTON LLC KNS PROPERTIES LLC WALMART STORES INC JACKSON PROPERTIES II LAKEFOREST APTS -Compound- HUMBLE WILLIS LP(COM) HUMBLE WILLIS LP DESTINATON PET PETCO ANIMAL SUPPLIES #1466 OFFICE DEPOT #2661 OVERSTOCK FURNITURE & MATTRESS 706800 WELLS FARGO TARGET STORE T2389 TARGET STORE T2389 KOHLS DEPT STORE #11236 KOHLS DEPT STORE #11236 GIL 7203 TEXAS LLC KRC PROPERTY MANAGEMENT I, INC	7525 FM 1960 E-SPK 8300 FM 1960 E 8300 FM 1960 E 3 KINGS RVR CT/ATAS POINT 8514 FM 1960 E 7405 FM 1960 E-W LAKE HOUSTON 7405 FM 1960 E-W LAKE HOUSTON 8530 FM 1960 E 6626 FM 1960 E-FIRE LINE 6300 FM 1960 E-RETAIL CNTR 19780 ATASCOCITA SHORES DR 19780 ATASCOCITA SHORES DR 6400 FM 1960 E 6400 FM 1960 E 7067 FM 1960 E 7067 FM 1960 E 7063 FM 1960 E 7063 FM 1960 E 7063 FM 1960 E 7301 FM 1960 E 6931 FM 1960 E 7301 FM 1960 E	1 1/3 '4" '2 '3" '2" '6" '6" '6" '1 1/2" '2" '2" '1" '2" '1 1/2" '1 1/2" '1 1/2" '1 1/2" '1 1/2" '1 1/2"	Regular

132-01914-00	XL PARTS	19525 PINEHURST TRL IRR	'1"	Regular
132-01921-00	LA QUINTA INN & SUITES	6909 ATASCOCITA RD	'3"	Regular
132-01921-00	-Compound-	6909 ATASCOCITA RD	'3"	Regular
132-01931-00	LIFETIME FITNESS INC	NW CRNR SUNNY SHORES DR	'2"	Regular
132-01964-01	UNITED RESTRAURANT HOLDING LLC	6840 FM 1960 E DOM1	'2"	Regular
132-01979-00	SCOTTISH INN AND SUITES	8602 FM 1960 E IRRI	'1"	Regular
132-01980-00	SCOTTISH INN AND SUITES	8602 FM 1960 E	'2"	Regular
132-01981-00	LODGE AT WESTLAKE	8710 FM 1960 E	'8"	Regular
132-01982-00	LODGE AT WESTLAKE	8710 FM 1960 E IRR 1	'2"	Regular
132-01985-00	STALLION TEXAS REAL ESTATE FD	8600 FM 1960 RD	'6	Regular
132-01985-00	-Compound-	8600 FM 1960 RD	house the American	Regular
132-01990-01	WHITEWATER EXPRESS CAR WASH	8514 FM 1960 E IRRG	'1	Regular

CERTIFICATE FOR ORDER AMENDING CONSOLIDATED RATE ORDER

§

COUNTY OF HARRIS HARRIS COUNTY MUNICIPAL UTILITY DISTRICT NO. 132	§ §
We, the undersigned officers of the Board of Directors (the "Board") of Harris Cour Municipal Utility District No. 132 (the "District") hereby certify as follows:	ıty
1. The Board convened in regular session, open to the public, on	
Tim Stine, President Don House, Vice President Gregg Mielke, Secretary Michael Whitaker, Assistant Secretary Joey Lopez, Assistant Secretary	
All members of the Board were present, except Whereupon amount other business, the following was transacted at such Meeting: A written	ng
ORDER AMENDING CONSOLIDATED RATE ORDER	
was duly introduced for the consideration of the Board and read in full. It was then duly move and seconded that such Order be adopted; and, after due discussion, such motion, carrying with the adoption of such Resolution, prevailed and carried by the following votes:	
AYES: NOES:	
2. A true, full, and correct copy of the aforesaid Order adopted at the Meeting described in the above and foregoing paragraph is attached to and follows this Certificate; sure Order has been duly recorded in the Board's minutes of such Meeting; the above and foregoing paragraph is a true, full, and correct excerpt from the Board's minutes of such Meeting pertaining to the adoption of such Resolution; the persons named in the above and foregoing paragraph are the duly chosen, qualified, and acting officers and members of the Board indicated therein; each of the officers and members of the Board was duly and sufficient notified officially and personally, in advance, of the time, place, and purpose of such Meeting and each of such officers and members consented, in advance, to the holding of such Meeting for surpurpose; and such Meeting was open to the public, and public notice of the time, place, and purpose of the time, place, and purpose of the time, place, and public notice of the time, place, and publi	ng ng as tly ng, ich

THE STATE OF TEXAS

purpose of such Meeting was given, all as required by Chapter 551, Texas Government Code, as

amended, and Section 49.063, Texas Water Code, as amended.

SIGNED AND SEALED this	day of	, 2022.
		HARRIS COUNTY MUNICIPAL UTILITY DISTRICT NO. 132
ATTEST:		President, Board of Directors
Secretary, Board of Directors		
(DISTRICT SEAL)		

ORDER AMENDING CONSOLIDATED RATE ORDER

THE STATE OF TEXAS	§
COUNTY OF HARRIS	§
HARRIS COUNTY MUNICIPAL UTILITY DISTRICT NO. 132	§

WHEREAS, the Board of Directors (the "Board") of Harris County Municipal Utility District No. 132 (the "District") has previously adopted rates, fees, rules, regulations, and policies with respect to the District's waterworks and sanitary sewer collection system; and

WHEREAS, from time to time the Board has amended such rates, fees, rules, regulations and policies; and

WHEREAS, the Board deems it appropriate and necessary to amend the rate order and to restate such Order, as so amended;

IT IS, THEREFORE, ORDERED BY THE BOARD OF DIRECTORS OF HARRIS COUNTY MUNICIPAL UTILITY DISTRICT NO. 132 THAT:

I. CONNECTIONS AND FEES.

- A. <u>Connections Made and Inspected by District Operator; Plans Reviewed by District's Engineer.</u>
 - 1. <u>Waterworks</u>. All connections to the waterworks of the District shall be made by the District's operator and shall be metered (except fire line connections). All fireline connections shall be made by the District's operator and (a) shall be metered or (b) shall have a flow detector (of the type specified by the District's engineer), or (c) the owner shall install a sprinkler system with a pressure sensitive and activated alarm system. The unmetered fireline shall include a backflow preventer (of the type specified by the District's engineer) immediately downstream of the fireline tap.
 - 2. <u>Temporary Meters</u>. All temporary connections to the waterworks of the District shall be made by the District's operator and shall be metered.
 - 3. <u>Sanitary Sewer</u>. All connections to the sanitary sewer system of the District (including the sanitary sewer lines up to the building slab) shall be inspected by the District's operator. The sanitary sewer line inspection shall be performed prior to back filling. Any line not inspected and not approved must be uncovered to permit such inspection or shall pass such alternate method of inspection as approved by the Board.
 - 4. <u>Storm Sewer</u>. All connections to the storm sewer system of the District shall be made as specified by the District's engineer and shall be inspected for compliance by the District's operator.
 - 5. <u>Home Slab Elevations</u>. All homes located within the District shall have adequate sanitary sewer backflow protection. This protection shall be provided by one of the four methods listed below. The District's operator must be notified regarding the

method selected. Such notification is mandatory as part of providing service to all homes. If option (b), (c), or (d) is selected, the plans for such option must be reviewed and approved by the District's engineer and a letter agreement in substantially the form attached hereto as **Exhibit A** must be executed by the homeowner.

- (a) The lowest floor elevation of the home is at least one foot above the nearest sanitary sewer manhole cover.
- (b) A system of check valves, the plans for which have been approved by the District's engineer, is existing on the home sanitary sewer line.
- (c) A home sanitary sewer pumping station, the plans for which have been approved by the District's engineer, is existing.
- (d) A private sanitary sewer manhole, the plans for which have been approved by the District's engineer, is existing, and the lowest floor elevation of the home is at least one foot above the cover of such manhole.

The District reserves the right, at the expense of the property owner, to inspect any sanitary sewer backflow protection facilities installed pursuant to options (b), (c) or (d). Such facilities will be maintained by and at the expense of the property owner.

- 6. <u>Inspections of unmetered facilities</u>. All underground piping downstream from the water connection for unmetered firelines shall be inspected by the District's operator prior to back filling and shall be pressure tested under the supervision of the District's operator.
- 7. Engineer's review of plans and specifications. Before any connection, other than a single family residential connection, is made to the District's water, sewer, or drainage system, the person requesting such connection shall submit, at least 14 days prior to applying for a tap into the lines of the District, to the District's engineer for review the water, sanitary sewer, and drainage plans and specifications for the property for which the connection is sought. Such plans shall clearly show the estimated volumes of water or effluent and the proposed points of connection to the District's system and, if required, the proposed grease, lint or sand trap. A copy of such plans, with the engineer's no objection letter, shall be submitted to the District's operator. Any modification of such plans shall be reviewed by the District's engineer and submitted to the District's operator with a supplemental no objection letter. The District reserves the right to require removal of any connection made in violation of this Section.
- 8. <u>Plat Requirement</u>. Notwithstanding anything herein to the contrary, the operator shall make no connection to the District's water or sanitary sewer collection system unless either
 - (a) the tract, parcel, or lot of land to be served by such connection is part of an area covered by a development plat duly approved pursuant to Section 212.045, Texas Local Government Code, as amended, or pursuant to an ordinance, rule, or regulation relating to such a development plat,

- (b) the operator has been presented with or otherwise holds a certificate applicable to such tract, parcel, or lot of land issued by or on behalf of the Planning Commission or City Council of the City of Houston, Texas, under Section 212.045, Texas Local Government Code, as amended, stating that a plan, plat, or replat of such tract, parcel, or lot, as applicable, is not required or has been revised and approved by such Commission or Council, or
- (c) such tract, parcel, or lot was first connected to such system prior to September 1, 1987.
- B. <u>Payment of Fees and Deposit</u>. Any party desiring a connection to the District's waterworks or sanitary sewer or storm sewer system shall complete and file with the District's operator an application therefor in such form as the District's operator may prescribe from time to time, and shall pay the water tap fee, sanitary sewer inspection fee, storm sewer inspection fee, and fee for engineer's review of plans and specifications, as the case may be, described in Paragraph I.C. hereof and the deposit described in Paragraph I.D. hereof prior to receiving such connection. No connection shall be made until such fees and deposit are paid.

Any party desiring a temporary connection to the District's waterworks system shall file an application with the District's operator and shall pay the installation fee prescribed in Paragraph I.C. hereof and the deposit prescribed in Paragraph I.D hereof prior to receiving such temporary meter and a flushing valve wrench.

C. <u>Tap and Inspection and Installation Fees</u>. The following tap fees are based on ultimate and full utilization of a given user's tract. The water tap fees shall be assessed based on the plans and specifications as approved by the District's engineer and shall be calculated as follows:

Commercial:

Cost to the District of installing the tap plus 100%, plus 3¢ times the number of square feet of land in the parcel served, but in no event more than three times the cost to the District. Tap fees for subsequent taps to the same parcel shall be the cost to the District of installing the tap plus \$5,000, but in no event more than three times the cost to the District.

For purposes of this Rate Order, a tap shall mean all physical components provided by the District and the labor necessary to install all such components to provide water to the parcel served by such tap.

Fireline tap fees:

Cost to the District of installing the tap.

Multi-family

Residential: (including apartments, townhomes, and condominiums)

Cost to the District of installing the tap, plus the greater of \$350 per unit or Commercial assessment described above, but in no event more than three times the cost to the

District.

Single-family Residential-3/4 x 5/8

inch meter: \$1,000.00 plus \$3.00 per foot over 40 feet

Single-family Residential-

1 inch meter: \$1,500.00 plus \$3.00 per foot over 40 feet

Sprinkler or Oversized Residential

meter: Cost to the District of installing the tap, plus 100% of such

cost.

Other: Fees for uses other than those described above shall be

determined by the Board on an individual basis.

The commercial or multi-family sanitary sewer inspection fee shall be 200% of the cost to the District. For each inspection that results in a rejection of the line inspected, an additional fee of \$25.00 will be assessed. The commercial or multi-family sanitary sewer tap fee shall be the cost to the District plus \$250.00, but in no event more than three times the cost to the District. The residential sanitary sewer tap and inspection fee shall be \$150.00.

The storm sewer inspection fee shall be the cost to the District of all necessary inspections plus \$250.00, but in no event more than three times the cost to the District.

The fee charged for the engineer's review of plans and specifications shall be \$500.00 plus \$50.00 per acre or any part thereof in the parcel served.

The installation fee for a temporary connection shall be \$50.00.

D. <u>Deposit</u>. Each person, other than a home builder who complies with the provisions of paragraph II.E below, requesting a water or sanitary sewer or storm sewer connection or a temporary connection shall establish with the District a deposit conditioned upon compliance with this Order and the District's Rules and Regulations adopted by this Order and payment in full of any damage to the District's waterworks, sanitary sewer, and storm sewer system caused by and water and sewer service charges assessed against such person. For permanent connections, such deposit shall be returned (less amounts owed the District) after the sanitary sewer and/or storm sewer service lines have been inspected and connected to the District's sanitary sewer and/or storm sewer system. For temporary connections, such deposit

shall be returned (less amounts owed the District) after the operator has removed the meter, on request of the owner. The amount of each such deposit shall be computed in accordance with the following schedule:

Meter Size (Inches)	<u>Deposit</u>
Temporary Meters	\$ 750.00
2 and smaller	1,000.00
3	1,600.00
4	2,500.00
6	3,500.00
8 and over	4,000.00

E. <u>Non-Sufficient Funds</u>. Each person or business that submits a check for payment and such check is returned due to "non-sufficient funds," shall be assessed a \$35.00 fee.

II. REQUIREMENTS OF HOMEBUILDERS.

- A. <u>Builder Deposit</u>. Each builder of homes within the District shall establish a deposit of \$1,000 with the District, which deposit shall be refunded without interest to each builder at the completion of the builder's homebuilding program within the District except to the extent such deposit has been applied as provided in Paragraph II.B. hereof; provided that, if such home builder violates any part of this Order, the amount of such builder's deposit shall be immediately doubled for each violation.
- B. <u>Use of Deposit</u>. The cost of any repairs to waterworks or sanitary or storm sewer lines necessitated by builder negligence shall be billed by the District's operator to the builder responsible therefor at the rate of cost plus 25% (representing the District's service handling charge). A \$25.00 administrative fee shall be added to the invoice to any builder delinquent in paying such bills for 30 days or more. At any time that a builder is delinquent in paying such bills for 60 days or more or is responsible for outstanding bills in the amount of \$1,000 or more, the District shall transfer the \$1,000 deposit or any part thereof to its operating fund to pay such bills and require that such deposit be replenished by such amount transferred or require that an additional \$1,000 or greater deposit be made by the builder before allowing the installation of additional water taps for such builder.
- C. Adjustments of Manholes, Fire Hydrants, Meter Boxes, and Clean Out Valves. Builders of homes within the District must contact the District's operator requesting the adjustment of manholes, fire hydrants, valve boxes, or clean out valves within thirty days following the closing of the purchase of the lot on which such manhole, fire hydrant, meter box, or clean out valve is located. Following such thirty-day period, the home builder will be responsible for the cost of such adjustment.
- D. <u>Damaged Meters and Meter Boxes</u>. Each customer shall be responsible for protecting any and all District meters and meter boxes located on property of such customer and shall be assessed the cost to the District of repairing or replacing such meters or meter boxes when damaged by any cause whatsoever, except by act of the District or its operator.

E. <u>Builder Damage Procedure</u>. When a builder improves a lot, reserve or other property, the builder may damage District facilities on the property. The builder may avoid responsibility for damages existing at the time the builder obtains control of the property by contacting the District, through the operator <u>prior</u> to the clearing of any lot, to do a survey of District facilities on the property. The fee for such inspection shall be \$35.00 to be paid by the Builder at the time the inspection is requested. Any damages noted at this time will be repaired at no expense to the builder.

To be released from or to limit the amount of any claim for damage to District facilities due to a builder's activities, the builder must contact the District, through the operator, to make a final inspection to determine any damages to facilities while under the control of the builder. This inspection will not be made until all work, including fences, landscaping and resodding, is complete. This inspection can be made even if the property has not been sold if the builder has completed all work. The fee for this inspection will be \$50.00, to be paid by the builder at the time the inspection is requested. A representative of the builder will be asked to sign the inspection, authorizing the repairs at his expense. The cost of any repairs to facilities damaged due to builder activities also may be deducted from the builder's deposit with the District. If, at the time of the final inspection, the builder has not completed all work, the inspection will be rejected and an additional inspection will be performed at an additional fee of \$50.00. A final inspection will not be made unless an approved sewer inspection is on file with the District.

All repairs, except for positioning or replacement of meter boxes, will be performed by the operator, regardless of with whom the financial responsibility for the repair resides. Positioning or replacement of meter boxes may be performed by the builder only before the final survey is made.

Damages are not limited to structural damages, but also may include problems arising from burying, covering up, restricting access to, or fencing over the top of facilities, causing land elevations adjacent to facilities to change, making facilities nonfunctional, and similar actions. Hidden damages not apparent at the time of a survey but discovered later will be back charged to those responsible if there is sufficient evidence to support a claim.

Regardless of the status of the lot or reserve or any property as indicated in the above procedure, the District is the owner of its assets and will take those actions it deems necessary to prevent damage to its property or injury to persons, with or without notice to others, and will also take those actions it deems necessary to recover the expense of those repairs from any party responsible for causing them.

III. INSPECTIONS.

A. <u>Inspection of Backflow Devices</u>.

1. All backflow prevention assemblies shall be tested by a recognized backflow prevention assembly tester upon installation and certified to be operating within specifications. This inspection shall be conducted prior to the time the operator makes a permanent water connection to the District's system and the District's operator shall be provided with a test report in substantially the form promulgated by the Texas Commission on Environmental Quality (the "Commission"). At the option of the

customer, the District's operator may perform the test, and the cost will be charged to the customer.

- 2. Backflow prevention assemblies which are installed to provide protection against high health hazards must also be tested and certified to be operating within specifications at least annually. A high health hazard is defined as a cross-connection, potential cross-connection, or other situation involving any substance that could cause death, illness, spread of disease, or has a high probability of causing such effects if introduced into the potable drinking water supply. A customer at an establishment which presents high health hazards must provide the District with a test report annually. In the event any establishment fails to provide such a report within thirty days after written notification by the District that such a report is required, the District's operator shall inspect the backflow prevention device and the cost will automatically be charged to the customer's account.
- 3. Any backflow prevention device required by these rules must be located on each potable or irrigation service between the meter and the building foundation or prior to the first branch in the service line and designed and constructed to facilitate maintenance of the installation and inspection. Before beginning construction of a backflow preventer, a commercial user shall submit plans to the District for review and approval to insure compliance with this section.
- 4. To be a recognized backflow prevention assembly tester, a person shall meet the standards promulgated by the Commission.
- 5. Gauges used in the testing of backflow prevention assemblies shall be tested for accuracy annually in accordance with the American Water Works Association Backflow Prevention and Cross-Connection Control: Recommended Practices. Testers shall include test gauge serial numbers on "Test and Maintenance" report forms.
- 6. A test report must be completed by the recognized backflow prevention assembly tester for each assembly tested. The signed and dated original must be submitted to the District for record keeping purposes.
- 7. The use of a backflow prevention device at the service connection shall be considered as additional backflow protection and shall not negate the use of backflow protection on internal hazards as outlined and enforced by local plumbing codes.

B. Customer Service Inspections.

1. A customer service inspection certification in substantially the form promulgated by the Commission must be completed and delivered to the District: (1) prior to the time the District's operator provides sanitary sewer service or permanent water service to a new connection in the District, (2) within 5 days after an existing customer receives notice from the District that it has reason to believe that cross-connections or other potential contamination hazards exist at his establishment, or (3) within 30 days after any material improvement, correction or addition is made to the private water distribution facilities of any connection.

- 2. Individuals with the following credentials shall be recognized as capable of conducting a customer service inspection certification.
 - (a) Plumbing Inspectors and Water Supply Protection Specialists holding license endorsement issued by the Texas State Board of Plumbing Examiners.
 - (b) Certified Waterworks Operators and members of other water related professional groups who have completed a training course, passed an examination administered by the Commission or its designated agent, and hold an endorsement granted by the Commission or its designated agent.
- 3. It is the responsibility of the customer to obtain the certification. The customer may ask the District's operator to complete sections 1-3 of the certification. The District's operator, at its discretion, may complete sections 1-3 of the certification if it can make such certification in connection with its normal inspections and at no additional cost to the District.
- 4. The existence of private water distribution facilities in violation of the District's rules is unacceptable. Upon discovery of any such condition, the District may immediately terminate water service to the connection to protect the integrity of its public water system. Service will be restored only when the source of potential contamination no longer exists or when sufficient additional safeguards have been taken.
- 5. The District will assess builders a charge of \$30.00 for each lot inspection or rejection; \$30.00 for each slab line inspection or rejection; \$30.00 for each wall line inspection or rejection and \$55.00 for each fixture inspection or rejection.
- C. <u>Firelines</u>. The District, from time to time as it deems necessary, may have its designated representative inspect any firelines, which inspection however shall be during the normal business hours of the establishment being inspected.
- D. <u>Customer Requests</u>. Whenever a customer asks the District to inspect its lines and facilities and the inspection shows that the customer's problem arises from his private sewer or water lines, and not the District's, the District shall charge the customer the cost of such inspection, and the customer shall promptly remit the charge to the District.

IV. CUSTOMER RATES, DEPOSITS, AND SERVICE AGREEMENTS.

A. <u>Rates for In-District Customers</u>. The following rates and charges for the sale of water and the collection and disposal of sewage shall be in effect for customers located within the District from the effective date of this Order.

MONTHLY WATER SERVICE RATES

Residential, Homeowner Associations, and Commercial (Per Meter Per Month)

<u>Gallons</u>	<u>Amount</u>
Minimum 10,000 gallons	\$ 10.00
10,001 gallons to 20,000 gallons	1.25 per 1,000 gallons;
20,001 gallons to 30,000 gallons	1.50 per 1,000 gallons;
30,001 gallons to 40,000 gallons	1.80 per 1,000 gallons; and
40,001 gallons and above	2.50 per 1,000 gallons

Apartment Connections (Per Month)

Total Water usage by an apartment complex will be divided by number of units in that apartment complex. The residential and commercial rate structure will be applied to such number and then that amount will be multiplied by the number of units in the apartment complex.

During the period of time when an apartment complex is under construction, the residential and commercial rate structure shall only be applied to the apartment units available for occupancy, provided that the apartment complex owner promptly notifies the District's Operator as each apartment unit becomes available for occupancy and if the apartment complex owner fails to so notify the District's Operator, the operator shall bill based on all units being available for occupancy.

WHCRWA ASSESSMENT

In addition to the District's water rates as set forth in this Rate Order, a pumpage fee per 1,000 gallons shall be assessed on each customer's water bill in an amount equal to the pumpage fee per 1,000 gallons assessed by the West Harris County Regional Water Authority. Such fee will be listed separately on the customer's water bill.

MONTHLY SEWER SERVICE RATE

Residential

Service Charge (Includes 30,000 gallons of water usage) Next 10,000 gallons of water usage

All over 40,000 gallons of water usage

\$ 16.00

\$ 1.00 per 1,000 gallons 1.20 per 1,000 gallons

Commercial

First and Minimum 10,000 gallons

water used

\$18.00

Each Additional 1,000 gallons

or portion thereof of water used

\$1.50

Apartment Connections

Service Charge \$16.00 per unit*

Home Owners Associations

Service Charge (Flat Fee)

\$20.00

REGULATORY ASSESSMENT

The regulatory assessment the District is required to charge each connection pursuant to Section 5.701(n)(1), Texas Water Code, is included within the base water and sewer charges and is not an additional charge.

OTHER FEES AND CHARGES

A. Rates for City of Houston and Other Out of District Customers. The rates and charges for the sale of water and collection and disposal of sewage for customers who are not located within the District's boundaries but are located within the city limits of the City of Houston shall be the same as the rates and charges charged by the District for such services to customers within the boundaries of the District. The rates and charges for other customers who are not located within the District's boundaries shall be 150% of the rates for customers located inside the District, as such rates may be amended by the District from time to time.

The District will also add a surcharge to the monthly water service rate equal to the well pumpage fee that is charged by the West Harris County Regional Water Authority. This will be a separate line item on the District's water bills.

- B. <u>Sprinkler System Connections</u>. Each sprinkler system connection shall be deemed to be a water supply service connection only, and shall not be charged for sanitary sewer service.
- C. <u>Adjustments to Bills</u>. In the event of an unusually high water bill caused by an "act of God", the District may, upon customer request and review of the circumstances, adjust such customer's bill to the customer's 12-month average water rate for water quantities in excess of such customer's 12-month average.

^{*} During the period of time when an apartment complex is under construction, the per unit rate shall only be applied to the apartment units available for occupancy, provided that the apartment complex owner promptly notifies the District's Operator as each apartment unit becomes available for occupancy and if the apartment complex owner fails to so notify the District's Operator, the operator shall bill based on all units being available for occupancy.

D. Returned Check Charge. In the event that a customer's check is returned unpaid by customer's bank for any cause other than a negligence on the part of the District, a charge of \$35.00 shall be added to such customer's bill to cover the District's cost of handling plus all current and delinquent charges. If such customer's account is also more than thirty (30) days delinquent, the account shall be scheduled for termination and notice therefor shall be given as provided herein. In such event, payment for the amount due on such account must be in the form of a cashier's check, money order, or credit card payment.

NEW ACCOUNT REQUESTS

- A. <u>New Customer Set-Up Fee.</u> There shall be a non-refundable application fee of \$55.00 for each new account set-up and service transfer (including reconnect/turn on) payable at the time of the application.
- B. <u>Deposits</u>. A security deposit shall be collected and maintained on all residential connections or reconnections in the District made after the effective date of this Order in the amount of \$75.00 for homeowners, and \$100.00 for renters, lessees or realty companies of residential property. A security deposit shall be collected and maintained on all commercial connections or reconnections in the District made after the effective date of this Order in an amount equal to twice the estimated average monthly usage, based on an estimate by the District's operator.

All deposits collected shall be accounted for on the District's books. At any time that a customer is delinquent in paying its bills for 30 days or more, the District may transfer the deposit or any part thereof to its operating fund to pay such bill. The deposit or balance of such deposit remaining after payment of delinquent bills shall be refunded when the customer moves from the District. The District shall not be required to pay interest on any deposit.

C. <u>Service Agreements with Customers</u>. Prior to receiving permanent water service upon initial completion of an improvement in the District, upon reinstatement of water service after a turn-off (if a service agreement is not on file), or upon transfer of water service to a new customer, the customer must execute and deliver to the District's operator a service agreement in substantially the form attached hereto as **Exhibit "B"**.

V. GREASE TRAP INSPECTION POLICY AND FEES.

- A. <u>Fee.</u> Each customer in the District with a grease or lint trap described in **Exhibit E or Exhibit F** (referred to herein as a "trap" or "grease trap") which is on a quarterly inspection schedule shall pay a monthly fee of \$35.00. Each customer in the District with a grease trap which is on a monthly inspection schedule shall pay a monthly fee of \$135.
- B. <u>Inspection Policy</u>. The District's operator will inspect all grease traps in the District at least once every three months. The operator will attempt to perform such inspections during normal working hours and on weekdays, unless it has reason to believe that an inspection at other hours is necessary to prevent an unlawful discharge of oil or grease into the District's system. If a trap fails an inspection or if the District, through use of in-line sampling probes, determines that it is likely that oil or grease is entering the District's system from a customer's grease trap, the District operator will notify the customer, and unless the customer can show to

the satisfaction of the Board that extenuating circumstances caused the discharge, grease trap inspections will be performed monthly for a minimum of six months.

- C. <u>Cleaning Traps</u>. All trap cleanings must be witnessed by the District's operator. The inspection of the trap cleaning must be scheduled with the District's operator no later than the day prior to the inspection. The cleanings must take place during normal working hours and on weekdays. A copy of each disposal manifest must be provided to the District's operator to show proof of proper waste disposal. The District's operator must receive copies of the manifests within 30 days of disposal.
- D. <u>Reinspection</u>. A trap which fails an inspection will be re-inspected on the third work day following the trap rejection to allow sufficient time for the trap owner to schedule the appropriate servicing. If the trap fails the reinspection it will be reinspected again on a consecutive work day. The customer will be charged \$135 for each reinspection. In addition, each failure to pass a grease trap inspection may result in a fine of \$200, which fine will be assessed under the procedures set for in Article VII D and VII E. Such reinspection costs and finally determined fines will be added to the customer's water bill.
- E. <u>Termination of Service</u>. In the event a trap fails an inspection and two reinspections, the District may terminate water service to the customer to prevent an abuse of its system in accordance with the procedures set forth in Article VII.A and VII.B. The District shall assess the customer \$75 for the administrative costs of providing notice of termination. In the event the customer schedules with the District's operator a reinspection of its grease trap prior to termination of water service and passes such inspection, the water service will not be terminated and the customer will pay an inspection fee of \$135. Water service will not be discontinued to accounts which provide water to more than one tenant if the account party resolves the problem to the satisfaction of the District's board. If a resolution cannot be obtained, service to the account may be discontinued.
- F. <u>Reversion to Quarterly Inspections</u>. In the event a trap passes all inspections during a six-month monthly inspection schedule, it will be returned to a quarterly schedule. If a trap fails more than one initial inspection during a six-month period, the customer will be required to submit an engineering study to the Board which addresses why the grease trap has failed inspections and what steps will be taken to insure that it meets all grease trap standards of the District in the future.
- G. <u>No Limitation.</u> Nothing herein shall be construed to limit lawful Board direction with respect to grease trap operation and maintenance.

VI. DELINQUENT ACCOUNTS.

The District shall bill each customer monthly and all bills shall become delinquent if not paid by the due date. A late payment charge, consisting of 10% of the unpaid balance plus a delinquent notice fee of \$20.00, will be added to all bills outstanding after the due date.

VII. DISCONTINUATION OF SERVICE.

A. <u>Termination for Delinquent Accounts</u>. The District reserves the right to terminate service to any customer whose account is delinquent. In such event, service shall be 9299308.17

disconnected only after sending written notice by first class United States mail to the customer at the address of the connection and providing the customer with an opportunity to contest, explain, or correct the charges, services, or disconnection. The written notice shall inform the customer of the amount of the delinquent payment, the date service will be disconnected if payment is not made, the name and telephone number of the billing company, the date, time, and place of the next scheduled meeting of the Board of Directors, and of the opportunity to contest, explain, or correct the charges, services, or disconnection by presenting in person or in writing such matter to the Board of Directors at the next scheduled meeting as shown on the notice. The date specified for disconnection shall be after the next scheduled Board of Directors meeting as shown in the notice. The notice shall be deposited, postpaid, in a post office or official depository under the care and custody of the United States Postal Service at least ten (10) days prior to the date of the scheduled meeting of the Board of Directors. A written statement by the District's operator that the notice was so mailed and a certificate of mailing by the United States Postal Service shall be prima facie evidence of delivery of same. Service shall be discontinued to any accounts that remain delinquent after the meeting date and for which arrangements for payment satisfactory to the Board of Directors of the District have not been made. If the customer appears before the Board of Directors or in writing, the Board shall hear and consider the matter and inform the customer of the Board's determination by sending written notice by first class United States mail to the customer at the address of the connection.

- B. <u>Termination for Rate Order Violations</u>. Any customer who violates any provision of this Rate Order, in addition to being subject to the penalties described herein, shall be subject to having water and sewer service terminated to prevent an abuse of the District's facilities; provided, however, that prior to disconnecting service for such violation, the District shall give written notice, by first class United States mail or otherwise, to such customer of the pending disconnection and shall give such customer the opportunity to contest, explain, or correct the violation of the Rate Order at a meeting of the Board of Directors of the District.
- C. <u>Charges for Disconnection</u>. A customer shall be charged a fee of \$30.00 for the District to disconnect their water service, whether such disconnection is at the customer's request or due to the customer's payment delinquency or violation of the Rate Order; provided, however, if a customer requests disconnection after 3:00 p.m., the fee will be \$75.00.
- D. <u>Charges for Reconnection</u>. A customer shall be charged a fee of \$30.00 for the District to restore their water service after a disconnection, provided the request is made before 3:00 p.m. In the event that the request for restoration of water service after a disconnection is made after 3:00 p.m., the customer will be charged a fee of \$75.00 for the reconnection. Any delinquency must be paid in full prior to restoration of water service. In addition, if such customer has not previously paid a security deposit as required by Paragraph IV.E. of this Order, the security deposit shall be collected before service is reconnected.
- E. <u>Charges for Removal and Reinstallation of Water Meter</u>. In the event the District is required to remove a water meter in order to enforce its rules and regulations regarding District facilities including payment of all amounts due hereunder, the District shall charge \$115.00 to remove such meter.
- F. <u>Procedures Related to Extreme Weather Emergency</u>. Notwithstanding any provisions of this Rate Order to the contrary, a customer may not be charged late fees nor have

service disconnected for nonpayment of a bill that is due during an extreme weather emergency until after the emergency is over. An "extreme weather emergency" means a period when the previous day's highest temperature in the area of the District did not exceed 28 degrees Fahrenheit and the temperature is predicted to remain at or below that level for the next 24 hours according to the nearest National Weather Service reports for that area. An "extreme weather emergency" is over on the second business day the temperature exceeds 28 degrees Fahrenheit.

A customer may, within thirty (30) days from the date the extreme weather emergency is over, request from the District a payment schedule for any unpaid bill that was due during an extreme weather emergency. Upon receipt of a timely request, the District shall provide a written payment schedule and a deadline for accepting the payment schedule. The District or the District's operator may, at the discretion of the District and/or the District's operator, determine the terms of the payment schedule described in this paragraph in accordance with applicable laws and regulations.

If a customer requests a payment schedule, the District shall not disconnect the customer from service for nonpayment of bills that were due during an extreme weather emergency unless the customer does not accept a payment schedule offered by the District in a timely manner or the customer violates the terms of the payment schedule. Any preexisting disconnection notices issued to a customer for nonpayment of bills due during an extreme weather emergency are suspended upon the timely request for a payment schedule; provided, however, a suspended disconnection may be reinstated if the customer does not accept a payment schedule offered by the District in a timely manner or violates the terms of the payment schedule. A customer who violates the terms of a payment schedule shall be subject to disconnection from service pursuant to the provisions of this Rate Order.

VIII. RULES AND REGULATIONS.

- A. <u>Rules and Regulations Governing Waterworks and Sanitary Sewer System</u>. The Board hereby adopts the Rules and Regulations Governing Waterworks and Sanitary Sewer System, which are described in **Exhibit** "C" attached hereto and incorporated herein for all purposes.
- B. <u>Rules and Regulations Governing Quality of Waste</u>. The Board hereby adopts the Rules and Regulations Governing Quality of Waste, which are described in **Exhibit "D"** attached hereto and incorporated herein for all purposes.
- C. <u>Rules and Regulations Governing Grease and Lint Trap</u>. The District hereby adopts the Rules and Regulations Governing Grease and Lint Trap which are described in **Exhibit "E"** attached hereto and incorporated herein for all purposes.
- D. <u>Penalties</u>. The Board hereby sets the following civil penalties for breach of any rule of the District: Unless the Board determines that there are extenuating circumstances warranting a lesser penalty, the violator shall pay the District twice the costs that the District has sustained due to the violation, up to \$5,000, but in no event will the penalty be less than \$200. A penalty under this section is in addition to any other penalty provided by the law of this state. For purposes hereof, each day's violation shall be considered a separate violation.

IX. REIMBURSEMENT OF NON-SCHEDULED COSTS.

Whenever the District incurs any non-scheduled out-of-pocket cost (including any such cost billed to the District by its operator, attorneys, or engineers) arising out of (1) the failure of a customer to comply with the District's rules and regulations, as stated in this Rate Order or as otherwise announced, or (2) the request of a customer for an inspection or other service call when the problem is determined to be within the customer's own private facilities or due to the customer's improper maintenance, or (3) efforts to collect amounts due and owing to the District and not paid to the District on a timely basis, or (4) any other negligent or improper action on the part of the customer, the District may bill the customer, and the customer shall promptly reimburse the District for such cost.

X. GENERAL POLICIES.

A. <u>Definitions</u>.

- 1. "Residential Connection" shall mean any user of the District's water and sewer system that consists of one residence designed for use and occupancy by a single family unit.
- 2. "Commercial Connection" shall mean any user of the District's water and sewer system that is not a Residential Connection including, but not limited to, commercial establishments, churches and schools.
- B. <u>All Services Charged</u>. At no time shall the District render water and/or sewer services without charge to any person, firm, corporation or organization.
- C. <u>Other Utilities</u>. Prior to installing underground cables in the area of District water supply and sanitary sewer collection lines, representatives of utility companies shall contact the District's operator to file such companies' construction plan and schedule and to review the engineering plans illustrating the location of District lines.
- D. <u>No Guarantee of Specific Quantity or Pressure of Water</u>. The District does not guarantee any user any specific quantity or pressure of water for any purpose whatsoever, and all users understand and agree that the District is not liable for failure or refusal to furnish any particular amount or pressure of water to any user at any time.
- E. <u>Future Adjustments</u>. The District reserves the right to increase rates and fees from time to time when, in the opinion of the Board of Directors, such increases are required to cover the costs of administration, efficient operation, and adequate maintenance of the District's facilities.
- F. <u>Implementation of Order</u>. This Order takes effect immediately upon adoption by the Board. The President and Vice President of the Board of Directors of the District, or either of them, and the Secretary or Assistant Secretary of the Board, or either of them, are authorized to evidence adoption of this Order on behalf of the Board and to do all things proper and necessary to carry out the intent hereof.

* * *

Harris County Municipal Utility District No. 132 1301 McKinney, Suite 5100 Houston, Texas 77010-3095

[date]
Re: [address]
Dear:
It is our understanding that you wish to construct a home at this address and that the topography will not allow for the home slab to be constructed at least 12" above the nearest sanitary sewer manhole, as required by the rate order of Harris County Municipal Utility District No. 132. The District's rate order offers three alternatives for sanitary sewer backflow protection for topography issues of this nature. The option that you have selected is and the plans for such option have been reviewed and approved by the District's engineer.
Utilizing this option requires that you comply with the following provisions:
a) This option is for the referenced address only and has been considered and approved based on the specific technical aspects of service to this property.
b) Each owner of the referenced property will, at his or her expense, maintain the and all lines and facilities outside the existing District sanitary sewer manhole and system at those times when they own the property. [The will function as an emergency overflow point to prevent wastewater from flowing back into the home and will be maintained as such.]
c) The homeowner/occupant and all future homeowners/occupants acknowledge by way of this document that wastewater may overflow [as a result of using an alternative sanitary sewer backflow protection method.]
d) The homeowner/occupant and all future homeowners/occupants agree that the District may inspect, at the expense of such homeowner/occupant, the sanitary sewer backflow protection system on an annual basis.
e) The homeowner/occupant and all future homeowners/occupants agree that no landscaping or other structures will be located in a manner that would impede access to the sanitary sewer backflow protection system.

and successor owner of the proper	ty of this agreement and provisions within.
any sanitary sewer back flows wh	scupant of the property agrees and assumes all responsibility for hich occur at the referenced property at those times when they releases the District from any liability resulting from sanitary he referenced property.
records for the referenced proper	will be notarized and recorded as part of the real property ty. Please sign below acknowledging your acceptance of this to the District. Please contact at if neerning this agreement.
Sincerely,	
President, H.C.M.U.D. 132	
Accepted and agreed to:	
Date	
Subscribed and sworn to before m	ne this day of, 20
Signed	My commission expires
Notary Public in and for	County, Texas

It is the responsibility of each owner of the property to notify the owner's tenants

f)

Sample Service Agreement

- I. Purpose. The Name of Water System is responsible for protecting the drinking water supply from contamination or pollution which could result from improper system construction or configuration on the retail connection owner's side of the meter. The purpose of this service agreement is to notify each customer of the restrictions which are in place to provide this protection. The public water system enforces these restrictions to ensure the public health and welfare. Each retail customer must sign this agreement before the Name of Water System will begin service. In addition, when service to an existing connection has been suspended or terminated, the water system will not re-establish service unless it has a signed copy of this agreement.
- II. **RESTRICTIONS**. The following unacceptable practices are prohibited by State regulations.
 - A. No direct connection between the public drinking water supply and a potential source of contamination is permitted. Potential sources of contamination shall be isolated from the public water system by an air-gap or an appropriate backflow prevention device.
 - B. No cross-connection between the public drinking water supply and a potential source of contamination is permitted. Potential sources of contamination shall be isolated from the public water system by an air-gap or an appropriate backflow prevention device.
 - C. No connection which allows water to be returned to the public drinking water supply is permitted.
 - D. No pipe or pipe fitting which contains more than 0.25% lead may be used for the installation or repair of plumbing at any connection which provides water for human use.
 - E. No solder or flux which contains more than 0.2% lead can be used for the installation or repair of plumbing at any connection which provides water for human use.
- III. **SERVICE AGREEMENT**. The following are the terms of the service agreement between the **Name of Water System** (the "Water System") and **Name of Customer** (the "Customer").
 - A. The Water System will maintain a copy of this agreement as long as the Customer and/or the premises is connected to the Water System.
 - B. The Customer shall allow his property to be inspected for possible cross-connections and other potential contamination hazards. These inspections shall be conducted by the Water System or its designated agent prior to initiating new water service; when there is reason to believe that cross-connections or other potential contamination hazards exist; or after any major changes to the private water distribution facilities. The inspections shall be conducted during the Water System's normal business hours.

- C. The Water System shall notify the Customer in writing of any cross-connection or other undesirable potential contamination hazard which has been identified during the initial inspection or the periodic reinspection.
- D. The Customer shall immediately remove or adequately isolate any potential cross-connections or other potential contamination hazards on his premises.
- E. The Customer shall, at his expense, properly install, test, and maintain any backflow prevention device required by the Water System. Copies of all testing and maintenance records shall be provided to the Water System.
- IV. **ENFORCEMENT**. If the Customer fails to comply with the terms of the Service Agreement, the Water System shall, at its option, either terminate service or properly install, test, and maintain an appropriate backflow prevention device at the service connection. Any expenses associated with the enforcement of this agreement shall be billed to the Customer.

Customer's Signature	
Date:	
Address:	
*Phone:	
*Email:	

* not required

HARRIS COUNTY MUNICIPAL UTILITY DISTRICT NO. 132 RULES AND REGULATIONS GOVERNING WATERWORKS AND SANITARY SEWER SYSTEM

The following Rules and Regulations (the "Rules and Regulations") shall govern the installation of connections or taps to the District's waterworks and sanitary sewer system, the limitations on flow of waste into the sanitary sewer system, protection of all facilities which are part of the District's waterworks and sanitary sewer system, and prohibited practices:

I. INSTALLATION OF CONNECTIONS TO DISTRICT'S WATERWORKS SYSTEM

A. <u>Water Service Lines and Water Taps</u>

- 1. A "Water Service Line" is defined herein as the water line from the meter location of the property to be served with water to the District's waterworks system.
- 2. A "Residential Water Tap" is defined herein as the connection of either of the following to a District water line: (a) a 1" Water Service Line to serve two (2) single-family residences, which is known as a "Double Tap"; or (b) a 3/4" Water Service Line to serve one (1) single-family residence, which is known as a "Single Tap." All Residential Water will be installed by the standard City of Houston "long" or short" residential water service line connection, including a 3/4" x 5/8" meter and box complete in place.
- 3. A "Commercial Water Tap" is defined herein as the connection of a 3/4" or larger Water Service Line to a District water line to serve one (1) or more structures other than a single-family residence.
- B. <u>Water Tap Materials</u> Only the following types of pipe and fitting materials shall be approved for the installation of Water Taps, including Residential Water Taps and Commercial Water Taps:
 - 1. Meters approved for use in the City of Houston
 - 2. Brass curb stops, corp stops, and U-branch and related fittings approved for use in the City of Houston
 - 3. Polyethylene water service pipe, 3/4" to 2"
 - 4. Cast iron or vinyl iron (C-900) water service pipe, larger than 2"

- 5. Water main pipe of the type originally installed
- 6. Plastic meter box up to 2" meter
- 7. Concrete meter box up to 2" meter
- 8. Concrete meter box, where traffic use is specified
- 9. Concrete meter vault per City of Houston Specifications for 3" and larger meter.

II. INSTALLATION OF CONNECTIONS TO DISTRICT'S SANITARY SEWER SYSTEM

A. Sewer Service Lines and Sewer Taps

- 1. A "Sewer Service Line" is defined herein as the sewer line from the foundation of a building, including houses and commercial structures, to the District's sanitary sewer system.
- 2. A "Sewer Tap" is defined herein as the physical connection of a Sewer Service Line to the District's sanitary sewer system. Without the written consent of the District's Board of Directors, only one Sewer Tap shall be permitted for each building.
- 3. The following types of pipe and fitting materials shall be approved for the construction of Sewer Service Lines. Pipe and fittings in each individual Sewer Service Line must consist of the following material or other material approved by the District's engineer:
 - a. Cast iron soil pipe, standard wright, conforming to ASTM Specification A74 with rubber gasket joint coupling conforming to ASTM Specification C564.
 - b. Poly-vinyl-chloride ("PVC") pipe conforming to ASTM Specification D3034 or ASTM Specification F789 (with UL Listing) and installed according to ASTM D2321.
 - c. Ductile-iron Pipe conforming to ANSI A21.51 with rubber gasket joints conforming to ANSI A21.11, and installed according to manufacturer's recommendations.
- 4. The minimum sizes of Sewer Service Lines shall be as follows:

Residential - 4-inches in diameter Commercial - 6-inches in diameter A four inch line can serve no more than one single family residential lot and a six inch line can serve no more than two single family residential lots

- 5. The minimum grades for Sewer Service Lines shall be as follows:
 - a. 4-inch pipe one-foot drop per hundred feet (1%)
 - b. 6-inch pipe 0.70 foot drop per hundred feet (0.70%)
 - c. 8-inch pipe 0.70 foot drop per hundred feet (0.70%)
- 6. The maximum grades for Sewer Service Lines shall be as follows:
 - a. 4-inch pipe two and one-half feet drop per hundred feet (2.5%)
 - b. 6-inch pipe one and one-half feet drop per hundred feet (1.5%)
 - c. 8-inch pipe one foot drop per hundred feet (1%)
- 7. All Sewer Service lines shall be constructed to true alignment and grade. Warped and sagging Sewer Service Lines will not be permitted.

B. <u>Connections of Building Sewer Outlets to Service Lines</u>

- 1. On all building waste outlets, the building tie-on connections shall be made directly to the stub-out from the building plumbing at the foundation.
- 2. Water-tight adapters of a type compatible with the materials being joined shall be used at the point of connection of a Sewer Service Line to the building plumbing. No cement grout materials shall be permitted.
- 3. Unless an exception is permitted by the District's Operator, existing "wye" and stack connections must be utilized for connection of a Sewer Service Line to the District's sanitary sewer system.

C. <u>Fittings and Cleanouts</u>

- 1. No bends or turns at any point will be greater that 45 degrees.
- 2. Each horizontal Sewer Service Line will be provided with a cleanout at its upper terminal, and each such run of piping which is

- more than 90 feet in length will be provided with a cleanout for each 90 feet, or fraction thereof, in the length of such piping.
- 3. Each cleanout will be installed so that it opens in a direction opposite to the flow of the waste and, except in the case of "wye" branch and end-of-the-line cleanouts, cleanouts will be installed vertically above the flow line of the pipe.
- 4. Cleanout will be fitted with an airtight mechanical plug.

III. INSTALLATION AND REPAIR OF WATER TAPS

- A. All Water Taps to the District's waterworks system shall be installed only by the District's Operator.
- B. The District's Operator shall install Water Taps and set meters at a location on adjoining property lines, whenever possible, and as designated by the District's Operator, with the meter box being located in the easement adjacent to the property line and with two (2) meters per box, where necessary.
- C. The District's Operator shall be responsible for all repairs to the maintenance of all Water Taps, pursuant to the terms and provisions of the Contract between the District and the District's Operator.

IV. INSTALLATION OF SEWER TAPS AND PERMITS

A. Sewer Service Line

- 1. When a Sewer Service Line is complete, and prior to backfilling such Sewer Service Line trench, the applicant for sewer service shall request (a) a Sewer Tap and (b) an inspection of the installation of the Sewer Service Line. Requests for Sewer Taps and inspections shall be made to the District's Operator at least 24 hours in advance of the connections and inspections.
- 2. The Sewer Tap shall be made <u>only</u> by the District's Operator by use of an adapter of a type compatible with materials being joined. The Sewer Tap shall be water-tight. No cement grout materials shall be permitted.
- 3. Backfilling of a Sewer Service Line trench must be accomplished within 24 hours of inspection and approval by the District's Operator. No debris shall be permitted in a Sewer Service Line trench.
- 4. After the Sewer Tap is made and the inspection performed, the District's Operator shall issue a Sewer Tap Permit to the applicant,

confirming that all requirements of these Rules and Regulations have been met.

V. FEES AND CHARGES

The District's fees and charges shall be established by its Order Amending Consolidated Rate Order, and all amendments thereto.

VI. LIMITATIONS ON FLOW OF WASTE

- A. No waste material which is not biologically degradable will be permitted to be discharged into the District's sanitary sewer system, including mud and debris accumulated during Sewer Service Line installation.
- B. No downspouts, yard or street drains or gutters will be permitted to be connected into the District's sanitary sewer facilities.
- C. Swimming pool connections will not be made to the District's sanitary sewer system.

VII. PROTECTION OF DISTRICT'S WATERWORKS AND SANITARY SEWER SYSTEM.

- A. It shall be unlawful for any person, unless authorized in writing by the District's Operator, to tamper or interfere with, obstruct access to, or injure, deface, or destroy any facilities that are a part of the District's waterworks and sanitary sewer system, including, with respect to the waterworks system, water plants, flushing valves, valve boxes, and water lines up to the meter box and including meters; provided, however, that duly authorized members of the Atascocita Volunteer Fire Department shall have the right to use such flushing valve for fire protection purposes.
- B. It shall be unlawful for any person to connect any building to the waterworks system without a meter or to have a straight line connection to a building without being metered. It shall also be unlawful to draw water from the waterworks system without being metered, including the unauthorized use of a flushing valve or unmetered water taps.
- C. It shall be unlawful for any person to deposit, throw, drain, discharge, or otherwise cause to be injected into any sewer, manhole, catch basin, flush tank, or other facility that is a part of the District's waterworks and sewer system any debris or foreign substance that would interfere with the proper and routine functioning thereof. Each such discharge shall constitute a separate violation, and in the event a discharge is continuous, each day such discharge continues shall constitute a separate violation.

VIII. PROHIBITION ON USE OF LEAD

- A. The use of pipes and pipe fittings that contain more than 0.25 percent lead or solders and flux that contain more than 0.2 percent lead is prohibited for installation or repair of the District's water system and for installation or repair of any plumbing in a residential or nonresidential facility providing water for human consumption and connected to the District's water system.
- B. This requirement may be waived for lead joints that are necessary for repairs to cast iron pipe.

IX. PROHIBITION ON DIRECT OR CROSS CONNECTIONS

- A. No establishment in the District shall contain an actual or potential contamination or system hazard without an air gap separation between the drinking water supply and the source of potential contamination. Where the containment air gap is impractical, reliance may be placed on individual "internal" air gaps or mechanical backflow prevention devices. Under these conditions, additional protection shall be required at the meter in the form of a correctly operating backflow prevention device (in accordance with AWWA Standards C510 and C511, and AWWA Manual M14) on those establishments handling substances deleterious or hazardous to the public health. Such backflow prevention devices must be tested and repaired as necessary, as specified in the Order.
- B. Water from a condensing, cooling or industrial process or any other system of nonpotable usage over which the District does not have sanitary control cannot be returned to the District's potable water supply.
- C. Overhead bulk water dispensing stations must be provided with an air gap between the filling outlet hose and the receiving tank to protect against back siphonage and cross-contamination.

X. ACCESS EASEMENTS.

Before service is begun to any user, or before any reconnection is made, the person requesting such service or reconnection shall be deemed to have granted and hereby grants an easement of free ingress and egress to the District and its agents and contractors for purposes of repair, maintenance or operation of District facilities, including water meters, flushing valves, valve boxes, and water and sewer lines as the District may deem necessary, in its sole and absolute judgment.

REGULATION OF QUALITY OF SEWAGE

The Board of Directors of the District hereby establishes and promulgates the following policies, rules and regulations concerning domestic and industrial wastes:

- I. <u>Domestic Waste</u>. Only ordinary liquid and water-carried waste from domestic activities that is amenable to biological treatment and that is discharged from sanitary conveniences of buildings connected to a public sanitary sewer system shall be discharged into the District's sanitary sewer lines. Waste resulting from any process of commerce or industry may not be discharged into the District's sanitary sewer lines except as authorized pursuant to Section II below.
- II. <u>Commercial and Industrial Waste</u>. All discharges other than waste described in Section I above are prohibited unless the user has applied to and received written authorization from the District for such discharge. The applicant must file a statement with the District containing the following information:
 - (1) Name and address of applicant;
 - (2) Type of industry, business, activity, or other waste-creative process;
 - (3) Quantity of waste to be discharged;
 - (4) Typical analysis of the waste;
 - (5) Type of pretreatment proposed; and
 - (6) Such other information as the District may request in writing.

The District shall have the right to reject any application for discharge of non-domestic waste into the District's sanitary sewer lines if the District determines in its sole discretion that the proposed discharge may be harmful to the District's sanitary sewer system or the environment. The District also shall have the right in approving any application for the discharge of non-domestic waste to impose any limitations on such discharge that the District determines in its sole discretion to be necessary to protect the District's sanitary sewer system or the environment.

- III. <u>National Categorical Pretreatment Standard</u>. If a user is subject to a national categorical pretreatment standard pursuant to regulations promulgated by the Environmental Protection Agency under Section 307 of the federal Clean Water Act, the user is prohibited from discharging pollutants into the District's sanitary sewer system in violation of applicable categorical pretreatment standards.
- IV. <u>District Testing; Pretreatment</u>. The District shall have the right to sample and test any user's discharge at the discretion of the District's operator, with no limit as to the frequency of the tests, and to charge the user for the District's cost of such sampling and testing. The

District also shall have the right to require pretreatment, at the user's expense, of any discharge of non-domestic waste if the District determines in its sole discretion that pretreatment of such waste is necessary to protect the District's sanitary sewer system or the environment, even if pretreatment is not otherwise required pursuant to Section III.

V. <u>AJOB Waste Standards</u>. Any District waste discharge shall further be subject to the terms and provisions of a waste control order or such code of rules or regulations governing the discharge of waste that may be promulgated by the Atascocita Joint Operations Board, pursuant to the Amended and Restated Waste Disposal Contract among Harris County Municipal Utility Districts No. 46, 106, 109, 151, 152, 153, 494, and the District.

RULES AND REGULATIONS GOVERNING GREASE AND LINT TRAPS IN FOOD HANDLING ESTABLISHMENTS, PUBLIC CAR WASHES, AUTOMOTIVE SERVICING AND/OR REPAIR ESTABLISHMENTS, PUBLIC WASHATERIAS AND HAIR CUTTING SHOPS

Section 1. "Establishment" means any business within the District which shall process, prepare or serve food and which processing, preparing or serving results in a discharge of water into the sewer system of the District during any part of such operation or service, and shall also mean public car washes, automotive servicing and/or repair establishments, public washaterias and hair cutting shops which discharge water into the sewer system of the District during any of said operations.

Section 2. Each Establishment shall be required to have a grease and/or lint trap ("Trap") which shall be in compliance with the City of Houston Amendments to the 2012 Uniform Plumbing Code, as the same may be amended or revised from time to time.

Section 3. No Establishment subject to these Rules and Regulations shall allow a discharge into the sewer system, when such discharge shall consist of more than two hundred (200) milliliters of grease or oil per one (1) liter of discharged water.

RULES AND REGULATIONS GOVERNING GREASE TRAPS IN MULTIFAMILY HOUSING

- Section 1. Due to the recurrent problem of sewer stoppages on lines serving multifamily developments due to an abundance of grease and the costs associated with maintenance and repair of such lines, the Board has determined that all new multifamily housing developments with more than 20 units (a "Development") shall be subject to the rules and regulations found in this Exhibit F, effective on the earliest date following their adoption permitted by law.
- Section 2. Each Development shall be required to install and maintain two (2) separate wastewater collection systems, each culminating in a trunk sanitary sewer line with a connection to the District's sanitary sewer. One system shall service areas of the Development with food preparation activities (e.g. kitchens in apartment units or club house), and the other shall service all other areas of the Development (e.g. bathrooms, laundry facilities, and swimming pools).
- Section 3. Each Development shall be required to install and maintain a grease trap meeting the standards specified in Section 4 ("Trap") on the trunk sanitary sewer line which collects wastewater from the areas of the Development with food preparation activities, such Trap to be located upstream of the connection to the District's sanitary sewer system.
- Section 4. Each Trap installed pursuant to this Exhibit F shall be in compliance with the then-current City of Houston standards for the design of grease traps.
- Section 5. No Development subject to these Rules and Regulations shall allow a discharge into the sewer system, when such discharge shall consist of more than two hundred (200) milliliters of grease or oil per one (1) liter of discharged water.

NOTICE TO CUSTOMER REGARDING EXTREME WEATHER EMERGENCY

The Public Utility Commission's rule in Title 16, Chapter 24 Texas Admin. Code § 24.173(d) prohibits your water and sewer provider from imposing a late fee or from disconnecting your retail water or sewer service for nonpayment of bills that are due during an extreme weather emergency until after the emergency is over.

An extreme weather emergency is defined as a period beginning when the previous day's highest temperature in your area did not exceed 28 degrees Fahrenheit, and the temperature is predicted to remain at or below that level for the next 24 hours according to the nearest National Weather Service reports for your area. For purposes of these requirements, an extreme weather emergency is over on the second business day the temperature exceeds 28 degrees Fahrenheit.

Your water and sewer provider is required to offer a payment schedule if you timely request a payment schedule. If you are affected by an extreme weather emergency, you may request a payment schedule from your water and sewer provider for unpaid bills that are due during the extreme weather emergency.

If you timely request a payment schedule, your water and sewer provider is prohibited from disconnecting service for nonpayment of bills that are due during an extreme weather emergency. However, once a payment schedule is offered, disconnections may resume if you (1) decline to accept the payment schedule in a timely manner, or (2) violate the terms of the payment schedule.

If you have a bill from your water and sewer provider due during an extreme weather emergency, then you qualify to request a payment schedule by contacting our office at:

(insert utility contact information for how to request a payment schedule here)



Myrtle Cruz, Inc.

3401 Louisiana St, STE 400 .Houston, Tx 77002-9552 . (713)759-1368 . fax 759-1264 . email first_last@mcruz.com

HARRIS CO. MUD # 132	1
Cash Report for Meeting of December 15th, 2022	
GENERAL OPERATING FUND (1620P) : CENTRAL BANK 6009166	
Previous cash balance, November 17th, 2022	1,003,303.78
plus: 1150: water & sewer revenue plus: 2161: customer meter deposits plus: 4202: inspection fees plus: 4300: reg wtr auth revenue plus: 4330: penalties & interest-svc accts. plus: 10/31 interest plus: 11/21 City of Houston SPA ck 21029613. plus: 11/21 HC151 LS1 share ck 1461. plus: 11/28 HC153 LS share ck 10690.	4,040.49 1,702.13
Total Deposits :	315,625.88
less: 11/02 dep ret	158.45 539.50 184.24 40.00
less checks completed at or after last meeting: 1320 WHCRWA; 10/1-10/31 billing	149,409.70
6328 reg wtr auth assessm 75,417.10 1321 Hudson Energy; 5 acts 9/21-10/28	11,414.05 0.00 0.00 215.39
Beginning cash balance, December 15th, 2022	1,156,968.33
less checks to be presented at this meeting: 1347 Tim Stine; 11/17,10/18,11/15 director fees	415.57
1348 Don House; 11/17 director fees	138.52
1349 Michael Whitaker; 11/17 director fees	138.52
1350 Gregg Mielke; 11/17 director fees	138.52
1351 Joey Lopez; 11/17 Director fees/exp	138.52
1352 Norton Rose Fulbright US LLP; 9495404960 thr 11/30 1353 Myrtle Cruz, Inc.; Nov bookkeeping/exp	8,215.00 2,000.00 15,251.77

HARRIS CO. MUD # 132

Cash Report for Meeting of December 15th, 2022 Page: 2	
6332 844 commerl eq 2,110.00 6340 office expenses 3,640.62 6332 fuel surcharge 48.65	
1355 Inframark LLC; 1142058 billing operations	52,412.59
1356 ATASCOCITA JOINT OPERATIONS BOARD; NOV SCH B & C 6201 schedule B cost 20,675.91 6201 schedule C cost 17.894.22	
1357 BGE Inc; 11220166/8/71/4/900/01	
1358 STUCKEY'S LLC; 3688	
1360 McDonald & Wessendorff; Insur inv70719 eff 1/24/23 1361 TCEQ; ACCT#91010616 PHS0208663 water system fee FY23 1362 Storm Water Solutions LLC; PayEst1-Final Kings Rvr drainage. 1363 Kelly Foresman; 8222 Amber Cove, pymt ref	
1365 Malaya Rice; 20511 Atascocita Shores, dep ref	
1366 Mynd Management Inc; 8614 Pines Place dr, dep ref	56.10
1367 Emily Barker; 8610 Timbers View dr, dep ref	19.00
1368 Lakeforest APTS; 19780 Atascocita Shores, dep ref	5,583.44
1369 TCEQ; ann rev/reg.assmnt, Acct#POO38 FY23	
previous cash balance 1,003,303.78 11/02-11/30 11 receipts 315,625.88	876,261.34
TIME DEPOSIT INVESTMENTS: Lone Star Capital Bank; 12/27/21 due 12/27/22 @.35% Independent Bank; 1/6/2022 due 1/6/2023 @.10% Allegiance Bank; 1/08/22 due 1/08/23 @.45% Wallis State Bank; 3/8/22 due 3/8/23 @.12% Veritex Bank; 8/20/2022 due 8/20/2023 @3.10%	240,000.00 240,841.11 247,297.10 240,600.63 240,000.00

HARRIS CO. MUD # 132

Cash Report for Meeting of December 15th, 2022 Page: 3	
Bank of Brenham; 9/9/22 due 9/9/23 @2.50%	225,340.52
DEMAND DEPOSIT INVESTMENTS: Logic (Texstar); xxxxxxx2001	6,161,663.77
previous investments 7,579,515.5 interest 16,227.5 ending investments	7 6 7,595,743.13
GENERAL OPERATING FUNDS AVAILABLE December 15th, 2022	\$8,472,004.47

HARRIS COUNTY M.U.D. # 132

Operating Budget for Fiscal Year Ending 5/31/2023 Comparison as of 12/15/2022 Recap of Revenues and Expenditures

December 15, 2022 report

November 2022

	No	vember 2022				6 months	
				Appuel	Ficos	l Year-to-Date	
		rent Period	\/!	Annual	Actual	Budget	Variance
REVENUES	Actual	Budget	Variance	Budget	Actual	Buuget	Variance
Operating Revenue	316,791.65	413,700	(96,908)	4,957,300	2,532,789.15	2,362,500	170,289
Water Revenue	-34,013.92	60,000	(94,014)	660,000	313,209.82	360,000	(46,790)
Sewer Revenue	52,588.16	55,000	(2,412)	660,000	338,226.24	330,000	8,226
Surface Water Conversion	115,332.04	96,200	19,132	1,051,300	743,791.61	623,500	120,292
Shared LS(#1)	32,063.24	6,500	25,563	78,000	63,497.25	39,000	24,497
Penalty & Interest	4,040.49	6,000	(1,960)	72,000	34,088.63	36,000	(1,911)
Maintenance Taxes	0.00	15,000	(15,000)	520,000	35,000.00	30,000	5,000
Strategic Partnership Rev	146,781.64	175,000	(28,218)	1,916,000	1,004,975.60	944,000	60,976
Miscellaneous	0.00	0	0	0	0.00	0	0
Non-Operating Revenue	20,236.29	3,000	17,236	156,000	80,004.44	78,000	2,004
Taps & Inspections	2,306.60	2,500	(193)	150,000	15,255.27	75,000	(59,745)
Interest Income	17,929.69	500	17,430	- 6,000 .	64,749.17	3,000	61,749
Miscellaneous	0.00	0	0	0	0.00	0	0
TOTAL REVENUES	337,027.94	416,700	(79,672)	5,113,300	2,612,793.59	2,440,500	172,294
	C.,,	want David		Appual	Ciooo	al Year-to-Date	
	1	rent Period	\/i	Annual			
EXPENDITURES	Actual	Budget	Variance	Budget	Actual	Budget	Variance
Operating	339,770.14	343,370	3,600	3,551,667	2,041,609.29	1,860,715	(180,894)
District Management	46,693.65	48,300	1,606	69,147	53,246.08	58,295	5,049
District Consultants	29,901.00	27,000	(2,901)	350,000	261,581.50	188,000	(73,582)
District Operations	263,175.49	268,070	4,895	3,132,520	1,726,781.71	1,614,420	(112,362)
Non-Operating	96,112.68	281,500	185,387	3,099,500	642,072.03	1,403,000	760,928
TOTAL EXPENDITURES	435,882.82	624,870	188,987	6,651,167	2,683,681.32	3,263,715	580,034
SURPLUS OR (DEFICIT)	(98,854.88)	(208,170)	109,315	(1,537,867)	(70,887.73)	(823,215)	752,327
Net Operating Income	(22,978.49)	70,330	(93,308)	1,405,633	491,179.86	501,785	(10,605)
Net Non-Operating Income	(75,876.39)	(278,500)	202,624	(2,943,500)	(562,067.59)	(1,325,000)	762,932
		0	indicates an unfa	vorable variance			
Beginning Balance	8,582,819.35				8,550,737.56		
Net Surplus or (Deficit)	(98,854.88)				(70,887.73)		
Deposits Received	865.00				22,925.00		
Deposits Refunded	(12,825.00)				(15,536.00)		
Prior mo corr to wtr rev					(40,248.36)		
	0.00			-	8,472,004.47	•	
Ending Balance	8,472,004.47	0.00	0.00		6,472,004.47		
Cash Report Balance	8,472,004.47	0.00	0.00				
Customer Deposits	211,788.09					0.00	OR
Operating Reserve	2,000,000.00					8,472,004.47	
	4,000,000.00					8,472,004.47	01
Capital Projects Reserve						0,712,004.41	
Debt Service Reserve	0.00						
Net Funds Available	2,260,216.38						

HARRIS COUNTY M.U.D. # 132

Operating Budget for Fiscal Year Ending 5/31/2023 Comparison as of 12/15/2022 Breakout of Expenditures

_						6 months	
	Cu	rrent Period		Annual		Fiscal `	Year-to-Dat∈
	Actual	Budget	Variance	Budget	Actual	Budget	Variance
EXPENDITURES							
DISTRICT MANAGEMENT	46,693.65	48,300.00	1,606	69,147	53,246.08	58,295	5,049
Director Fees	1,050.00	900.00	(150)	13,050	6,000.00	6,900	900
Payroll Tax	-80.35	200.00	280	397	332.08	195	(137)
Election Expense	0.00	0.00	0	0	0.00	0	0
Travel Expenses/Registration	860.00	1,500.00	640	10,000	2,050.00	5,500	3,450
Membership Dues	0.00	700.00	700	700	0.00	700	700
Insurance & Bonds	44,864.00	45,000.00	136	45,000	44,864.00	45,000	/36
DISTRICT CONSULTANTS	29,901.00	27,000.00	(2,901)	350,000	261,581.50	188,000	(73,582)
Legal Fees	8,215.00	6,500.00	(1,715)	78,000	107,546.80	39,000	(68,547)
Auditing Fees	0.00	0.00	0	18,000	18,500.00	18,000	(500)
Engineering - General	7,884.51	7,000.00	(885)	92,000	49,955.91	50,000	44
Accounting Fees	2,000.00	2,000.00	0	24,000	12,807.50	12,000	(808)
Operator	11,801.49	11,500.00	(301)	138,000	72,771.29	69,000.00	(3,771)
Operator Fees - General	11,801.49	11,500.00	(301)	138,000	72,771.29	69,000	(3,771)
Operator Fees - Special	0.00	0.00	0	0	0.00	0	0
DISTRICT OPERATIONS	263,175.49	268,070.00	4,895	3,132,520	1,726,781.71	1,614,420	(112,362)
Repairs and Maintenance	42,958.81	85,000.00	42,041	1,020,000	472,224.89	510,000	37,775
R&M - Water Plant	7,607.96	15,000.00	7,392	180,000	70,180.94	90,000	19,819
R&M - Water Distribution	14,507.77	40,000.00	25,492	480,000	287,336.25	240,000	(47,336)
R&M - Wastewater Collection	20,843.08	25,000.00	4,157	300,000	114,707.70	150,000	35,292
R&M - Storm Water Collection	0.00	5,000.00	5,000	60,000	0.00	30,000	30,000
R&M - General	0.00	0.00	0	0	0.00	0	0
Atascocita Central Plant	38,570.13	38,670.00	100	409,040	182,063.71	177,020	(5,044)
Purchased Sewer Service "B"	20,675.91	20,676.00	0	248,111	124,055.46	124,056	1
Purchased Sewer Service "C"	17,894.22	17,994.00	100	215,929	109,400.09	107,964	(1,436)
Major Repairs / Adjustments	0.00	0.00	0	-55,000	-51,391.84	(55,000)	(3,608)
R&M - Shared Lift Stations **	0.00	3,100.00	3,100	37,200	12,304.21	18,600	6,296
Laboratory Fees	374.00	600.00	226	7,200	3,929.01	3,600	(329)
Chemicals	7,629.44	3,500.00	(4,129)	42,000	38,392.90	21,000	(17,393)
Permits & Assessments	7,308.35	7,000.00	(308)	13,400	7,308.35	7,000	(308)
WHCRWA	149,409.70	110,000.00	(39,410)	1,350,000	866,014.60	747,000	(119,015)
Utilities	11,629.44	9,700.00	(1,929)	124,400	67,077.82	66,200	(878)
Office Expense, Postage	3,680.62	4,000.00	319	50,500	26,272.22	25,000	(1,272)
District Communications	0.00	0.00	0	780	0.00	0	0
Drainage Channel Maint(Stuckey's)	1,615.00	6,500.00	4,885	78,000	46,519.00	39,000	(7,519)
Miscellaneous	0.00	0.00	0	0	4,675.00	0	(4,675)
NON-OPERATING	96,112.68	281,500	185,387	3,099,500	642,072	1,403,000	754,296
Cost of Taps and Inspections	1,260.00	1,500.00	240	58,000	7,413.79	29,000	21,586
Major Projects	62,004.00	250,000.00	187,996	2,661,000	430,220.29	1,161,000	724,148
Waterline Replacement Ph. 2	0.00	0.00	0	190,000	198,848.44	190,000	(8,848)
Waterline Replacement Ph. 3	0.00	250,000.00	250,000	2,050,000	0.00	550,000	550,000
Kings River Drainage Improvements	62,004.00	0.00	(62,004)	40,000	62,004.00	40,000	(22,004)
San. Swr. Repair (Pine Green Lane)	0.00	0.00	0	120,000	0.00	120,000	120,000
Point Hole 2 Drainage Channel Repair	0.00	0.00	0	85,000	0.00	85,000	85,000
Lift Station No. 1 Driveway	0.00	0.00	0	45,000	32,656.15	45,000	12,344
Lift Station Nos. 2 & 3 Rehab	0.00	0.00	0	0	103,886.87	0	(103,887)
Water Plant Rehabilitation	0.00	0.00	0	0	0.00	0	0
FM 1960 Utility Relocation	0.00 0.00	0.00 0.00	0	0 131,000	32,824.83 0.00	0 131,000	(32,825)
Smart Meters Point Holes 8 and 9 Drain. Imp	0.00	0.00	<i>o</i> O	131,000	0.00	131,000	/31,000 O
Engineering on Major Projects	32,848.68	30,000.00		380,500	204,437.95	213,000	
Waterline Replacement Ph. 2	0.00	0.00	<i>(2,849)</i> 0	0	1,500.00	213,000	8,562
Waterline Replacement Ph. 3	1,500.00	10.000.00	8,500	77,500	3,000.00	30,000	(1,500) 27,000
Waterline Replacement Ph. 4	20,360.00	20,000.00	(360)	230,000	118,860.00	110,000	(8,860)
Kings River Drainage Improvements	2,445.96	0.00	(2,446)	11,000	20,458.99	11,000	(9,459)
San. Swr. Repair (Pine Green Lane)	0.00	0.00	(2,440)	25,000	16,270.54	25,000	8,729
Point Hole 2 Drainage Channel Repair	5,863.34	0.00	(5,863)	17,000	20,663.80	17,000	(3,664)
Lift Station No. 1 Driveway	2,679.38	0.00	(2,679)	20,000	23,684.62	20,000	(3,685)
Lift Station Nos. 2 & 3 Rehab	0.00	0.00	(2,079)	20,000	0.00	20,000	(3,063)
Water Plant Rehabilitation	0.00	0.00	0	0	0.00	0	0
FM 1960 Utility Relocation	0.00	0.00	0	0	0.00	0	0
Legal-FM 1960 Utility Reloc	0.00	0.00	0	0	0.00	0	0
TOTAL EXPENDITURES	435,882.82	624,870.00	188,987	6,651,167	2,683,681.32	3,263,715	573,402

HARRIS COUNTY M.U.D. # 132
Total Actuals for year end 5/31/2023
Recap of Revenues and Expenditures

Cash Report Balance Customer Deposits On File Operating Reserve Capital Projects Reserve Debt Service Reserve Net Funds Available	Beginning Balance SURPLUS OR (DEFICIT) Deposits Received Deposits Refunded TxDOT Reimbursement Prior mo corr to wtr rev Ending Cash Report Balance	Taps & Inspections Interest Income Miscellaneous TOTAL REVENUES TOTAL EXPENDITURES	Operating Revenue Water Revenue Sewer Revenue Surface Water Conversion Shared Lift Station (#1) Penalty & Interest Maintenance Taxes Strategic Partnership Rev Miscellaneous
8,556,513 213,707 2,000,000 4,000,000 0 2,342,806	8,575,752 20,975 1,310 (1,275) 0 (40,248) 8,556,513	2,641 10,639 0 406,793 385,818	Actuals June 393,512 38,736 55,530 105,353 0 6,667 0 187,228 0
8,380,180 213,162 2,000,000 4,000,000 0 2,167,018	8,556,513 (178,821) 2,488 0 0 0 0 8,380,180	2,925 583.18 0 527,386 706,207	Actuals July 523,877 107,207 59,981 155,129 11,529 6,255 20,000 163,777 0
8,426,642 214,801 2,000,000 4,000,000 0 2,211,841	8,380,180 43,948 3,475 (961) 0 0 8,426,642	2,407 10,015 0 447,056 403,108	
8,297,955 214,801 2,000,000 4,000,000 0 2,083,153	8,426,642 (142,405) 13,717 0 0 0 8,297,955	2,380 12,220 0 426,743 569,148	Actuals September 412,142 51,062 52,674 107,760 10,436 5,119 0 185,092 0
8,582,820 223,758 2,000,000 4,000,000 0 2,359,062	8,297,955 284,270 1,070 (475) 0 0 8,582,820	2,595 13,362 0 467,789 183,518	Actuals October 451,832 81,189 60,951 124,842 8,858 3,955 15,000 157,038 0
8,472,005 211,788 2,000,000 4,000,000 0 2,260,217	8,582,820 -98,855 865 (12,825) 0 0 8,472,005	2,307 17,930 0 337,028 435,883	Actuals November 316,792 (34,014) 52,588 115,332 32,063 4,040 0 146,782 0 176,732
8,472,005 227,085 2,000,000 4,000,000 0 2,244,920	8,472,005 0 0 0 0 0 0 0 0 0 0 0 0 0	0000	Actuals December 0 0 0 0 0 0 0 0 0 0 0 0 0 0 0 0 0 0 0
8,472,005 227,085 2,000,000 4,000,000 0 2,244,920	8,472,005 0 0 0 0 0 0 0 0 0 0 0 0 0	0000	Actuals January 0
8,472,005 227,085 2,000,000 4,000,000 0 2,244,920	8,472,005 0 0 0 0 0 0 0 0 8,472,005	0 0 0 0	Actuals February 0 0 0 0 0 0 0 0 0 0 0 0 0 0 0 0 0 0 0
8,472,005 227,085 2,000,000 4,000,000 0 2,244,920	8,472,005 0 0 0 0 0 0 0 8,472,005	0 0 0 0	Actuals March 0 0 0 0 0 0 0 0 0 0 0 0 0 0 0 0 0 0 0
8,472,005 227,085 2,000,000 4,000,000 0 2,244,920	8,472,005 0 0 0 0 0 0 0 0 8,472,005	0 0 0 0	Actuals April 0 0 0 0 0 0 0 0 0 0 0 0 0 0 0 0 0 0 0
8,472,005 227,085 2,000,000 4,000,000 0 2,244,920	8,472,005 0 0 0 0 0 0 0 0 0 0 0 0 0	000	Forecast May 0 0 0 0 0 0 0 0 0 0 0 0 0 0 0 0 0 0 0
8,472,005 227,085 2,000,000 4,000,000 0 2,244,920	8,575,752 (70,888) 22,925 (15,536) 0 -40,248 8,472,005	15,255 64,749 0 0 2,612,794 2,683,681	Total Actuals 2,532,789 313,210 338,226 743,792 63,497 34,089 35,000 1,004,976 0

0	enenace 24,174	0	Office Expense, Postage 5,432		_	ASSESSMENTS	0,000	3 385	489	0	0	18,287	rvice "B" 20,676	Plant 38,962	0	R&M - Storm Water Collection 0	ction 25,008		15,176	Repairs and Maintenance 98,448		,	, D	tor Fees - General 13,029	13,029	2,000	ees 7,818	es 0	33,759		Insurance & Bonds 0	Membership Dues 0	Travel Expenses/Registration 0	Election Expense	Payroll Tax 483	Director Fees 600	DISTRICT MANAGEMENT 1,083	EXPENDITURES June	Actuals Ac
0	10,175	0	3,859	10,584	170,267) 	0,00	15.054	1,597	8,567	0	19,746	20,676	40,422	0	0	18,943	39,818	6,272	65,033	25,557	•)	11,830	11,830	2,070	7,143	14,500	31,707	67,250	0	0	760		(104)	900	1,556	July	Actuals
0	2,300	0	5,191	23,051	158,601	2	0 100,0	5 562	779	0	0	17,680	20,676	38,356	0	0	14,856	64,457	16,231	95,543	329,381	,	0	12,000	12,000	2,038	8,817	0	11,344	34,198	0	0	0		(26)	750	658	August	Actuals
4,675	8,255	0	4,230	10,938	258,556	0	, O I	4 102	691	3,737	0	17,732	20,676	38,408	0	0	21,241	54,555	17,958	93,753	427,345		0	11,930	11,930	2,000	7,455	4,000	14,439	39,824	0	0	· c	o c	677	1,800	2,029	September	Actuals
0	0	0	3,880	216) (<u>ا</u> د د	2.661	0	0	(51,392)	18,062	20,676	(12,654)	0	0	13,817	55,735	6,937	76,489	70,591		0	12,181	12,181	2,700	10,837	0	8,083	33,801	0	C	430) C	(104)	900	1,226	October	Actuals
0	1,615	0	3,681	11,629	149,410	,,,,,,,,,,,,,,,,,,,,,,,,,,,,,,,,,,,,,,,	7 308	7.629	374	0	0	17,894	20,676	38,570	0	0	20,843	14,508	7,608	42,959	263,175		0	11,801	11,801	2,000	7,885	0	8,215	29,901	44,864	C	860	3	(00)	1,050	46,694	November	Actuals
0	0	0	0	c	o C	> 0	o '	0	0	0	0	0	0	0	0	0	0	0		. 0	0	•	0	0	0	0	0	0	0	0	0	· c	o C	o c	o c) C	C	December	Actuals
0	0	0	0		o C	.	0	0	0	0	0	0	0	0	0	· C	0			0	0	•	0	0	0	0	0	0	0	0	C		o c	o c	o c	o c	0	January	Actuals
0	0	0	0		o c	> 0	0	0	0	0	0	0	0	0	C	0 0		o C	o C	o c	0	•	0	0	0	0	0	0	0	0	c	· c	o c	.	.	o c		February	Actuals
0	0	0		o c	, c	، د	0	0	0	0			0	0	· C	o C	o C	o C	o c	o c	0	,	0	0	0	0	0	0	0	0	c	o C	.	S (ى د	o c	o	March	Actuals
0	0	· C	· c	o C	o c	o '	0	0	0	C		o C	o 0	. 0		> C	o C	o c	o c	o c	0	,	0	0	0	0	0	C	0	0	c	s C	s c	5 (ى د	o c		April	Actuals
0	0	0	o C	s c	>	5	0	0	0			0 0	0	. 0		o c	o C	o C	o 0	o c	0	5	0	0	0	0	0	0	0	0	c	.	S C	5 (٥ (5 9	0 0	May	Forecast
4,675	46,519		20,2/2	07,070	67 078	866 015	7,308	38,393	3,929	12,304	-51,392	74,200	124,055	182,064		o c	114,/00	201,330	70,101	70 181	1,120,102	226 702	. 0	72,771	72,771	12,808	49,956	18,500	107,547	261,582	44,004		000,4	2 050	0 1	333	33,240	Actuals	Total

HARRIS COUNTY M.U.D. # 132
Total Actuals for year end 5/31/2022
Breakout of Expenditures

Legal-FM 1960 Utility Reloc TOTAL EXPENDITURES	FM 1960 Utility Relocation	Water Plant Rehabilitation	Lift Station Nos. 2 & 3 Rehab	Lift Station No. 1 Driveway	Point Hole 2 Drainage Channel R	San. Swr. Repair (Pine Green Lar	Kings River Drainage Improvemen	Waterline Replacement Ph. 4	Waterline Replacement Ph. 3	Waterline Replacement Ph. 2	Engineering on Major Projects	Point Holes 8 and 9 Drain. Imp	Smart Meters	FM 1960 Utility Relocation	Water Plant Rehabilitation	Lift Station Nos. 2 & 3 Rehab	Lift Station No. 1 Driveway	Point Hole 2 Drainage Channel R	San. Swr. Repair (Pine Green Lar	Kings River Drainage Improveme	Waterline Replacement Ph. 3	Waterline Replacement Ph. 2	Major Projects	Cost of Taps and Inspections	NON-OPERATING	EXPENDITURES	
0 385,818	0	0	0	2,521	741	4,278	2,859	0	0	0	10,398	0	0	0	0	0	0	0	0	0	0	5,080	5,080	1,919	17,397	June	Actuals
0 706,207	0	0	0	2,915	6,059	3,418	1,702	0	0	0	14,093	0	0	0	0	103,887	0	0	0	0	0	193,769	297,655	95	311,844	July	Actuals
0 403,108	0	0	0	3,847	2,083	3,081	3,359	23,750	0	1,500	37,620	0	0	0	0	0	0	0	0	0	0	0	0	1,250	38,870	August	Actuals
0 569,148	0	0	0	8,635	4,634	0	5,935	46,750	1,500	0	67,453	0	0	0	0	0	30,385	0	0	0	0	0	30,385	2,110	99,949	September	Actuals
0 183,518	0	0	0	3,088	1,284	5,494	4,158	28,000	0	0	42,024	0	0	32,825	0	0	2,271	0	0	0	0	0	35,096	780	77,900	October	Actuals
0 435,883	0	0	0	2,679	5,863	0	2,446	20,360	1,500	0	32,849	0	0	0	0	0	0	0	0	62,004	0	0	62,004	1,260	96,113	November	Actuals
o 0	0	0	0	0	0	0	0	0	0	0	0	0	0	0	0	0	0	0	0	0	0	0	0	0	0	December	Actuals
o 0	0	0	0	0	0	0	0	0	0	0	0	0	0	0	0	0	0	0	0	0	0	0	0	0	0	January	Actuals
o o	0	0	0	0	0	0	0	0	0	0	0	0	0	0	0	0	0	0	0	0	0	0	0	0	0	February	Actuals
0 0	0	0	0	0	0	0	0	0	0	0	0	0	0	0	0	0	0	C	0	0	0	0	0	0	0	March	Actuals
o c	0	0	0	0	0	0	0	0	0	0	0	0	0	0	0	0	0	·c	0	0	0	0	. 0	0	0	April	Actuals
0	0	0	0	0	0	0	0	0	0	0	0	0	0	0	0	0	0			0	0	0	0	0	0	May	Forecast
0 2,683,681	0	0	. 0	23,685	20,664	16,271	20,459	118,860	3,000	1,500	204,438	0		32,825	-	103,887	32,656			62,004	0	198,848	430,220	7,414	642,072	Actuals	Total

HC MUD 132 - City of Houston SPA Revenue

2013-2014	\$1,474,848.66
2014-2015	\$1,371,303.15
2015-2016	\$1,662,643.30
2016-2017	\$1,689,937.27
2017-2018	\$1,789,328.31
2018-2019	\$1,744,214.82

2019-2020				2020-2021			
Report date	Chck date	SPA date	<u>Amount</u>	Report date	Chck date	SPA date	<u>Amount</u>
7/18/2019	6/7/19	Mar 2019	152,017.84	7/16/2020	7/10/20	Mar 2020	147,691.11
8/15/2019	7/15/19	Apr 2019	139,490.52	8/20/2020	7/10/20	Apr 2020	122,005.57
9/19/2019	8/8/19	May 2019	138,741.56	9/17/2020	8/7/20	May 2020	148,029.99
10/17/2019	9/16/19	June 2019	161,104.01	10/15/2020	9/10/20	Jun 2020	169,937.67
11/21/2019	10/10/19	July 2019	136,418.68	11/19/2020	10/14/20	Jul 2020	138,251.12
12/19/2019	11/13/19	Aug 2019	133,792.89	12/17/2020	11/6/20	Aug 2020	138,697.72
1/16/2020	12/6/19	Sep 2019	155,461.86	1/21/2021	12/7/20	Sept 2020	164,238.83
2/20/2020	1/13/20	Oct 2019	137,557.60	2/18/2021	1/8/21	Oct 2020	141,481.17
3/19/2020	2/7/20	Nov 2019	149,539.09	3/18/2021	2/5/21	Nov 2020	147,791.40
4/16/2020	3/7/20	Dec 2019	205,115.59	4/15/2021	3/5/21	Dec 2020	205,706.02
5/21/2020	4/14/20	Jan 2020	125,736.55	5/20/2021	4/8/21	Jan 2021	130,554.68
6/18/2020	5/8/20	Feb 2020	113,811.76	6/16/2021	5/7/21	Feb 2021	128,503.35
	Total		\$1,748,787.95		Total		\$1,782,888.63

2021-2022				2022-2023			
Report date	Chck date	SPA date	<u>Amount</u>	Report date	Chck date	SPA date	<u>Amount</u>
7/15/2021	6/8/21	Mar 2021	211,645.44	7/21/2022	6/21/22	Mar 2022	187,227.61
8/19/2021	7/12/21	Apr 2021	149,631.07	8/18/2022	7/25/22	Apr 2022	163,776.77
9/16/2021	8/9/21	May 2021	165,594.24	9/15/2022	8/16/22	May 2022	165,059.90
10/21/2021	9/9/21	Jun 2021	192,436.73	10/20/2022	9/20/22	Jun 2022	185,091.56
11/18/2021	10/11/21	Jul 2021	158,767.15	11/17/2022	10/17/22	Jul 2022	157,038.12
12/16/2021	11/3/21	Aug 2021	154,121.05	12/15/2022	11/21/22	Aug 2022	146,781.64
1/20/2022	12/9/21	Sept 2021	185,353.35				
2/17/2022	1/7/22	Oct 2021	146,207.46				
3/17/2022	2/9/22	Nov 2021	169,434.08				
3/17/2022	3/8/22	Dec 2021	223,561.46				
4/21/2022	4/7/22	Jan 2022	136,107.46				
6/16/2022	5/27/22	Feb 2022	140,032.35				
	Total		\$2,032,891.84		Total		\$1,004,975.60

\$16,301,819.53

Total Collected



Water District Bookkeeping

12/15/2022

Billing NOVEMBER 2022

HARRIS COUNTY MUNICIPAL UTILITY DISTRICT # 132

PRORATA SHARE OF COSTS FOR 8411 FM 1960 E LIFT STATION #1

Billing for invoices p	aid through cash reports for:	HC #132	HC #151	HC #153	Total	
NOVEMBER 2022						•
End of Fiscal Year 5	5/31/23	2,058	380	1,292	3,729	Connections
		55.18%	10.18%	34.64%	100.00%	
	<u>UTILITIES</u>					CK#
9/21-10/28	Hudson Energy @8411 FM1960E	1,396.61	257.66	876.74	2,531.00	1321
	Hudson Energy @8411 FM1960E	0.00	0.00	0.00	0.00	
10/19-11/21	CenterPoint @8411 FM1960E 6989363-4	28.68	5.29	18.01	51.98	1346
	CenterPoint @8411 FM1960E 6989363-4	0.00	0.00	0.00	0.00	
	OPERATIONS					
NOV	Repairs and Maintenance LS1/ST	6,170.58	1,138.39	3,873.67	11,182.64	1355
	Repairs and Maintenance LS1/ST	0.00	0.00	0.00	0.00	
	Mowing LS1 Stuckeys inv	0.00	0.00	0.00	0.00	
	LIFT STATION 1 SITE IMPR PROJECT					
	Ninyo & Moore	0.00	0.00	0.00	0.00	
11220900	BGE Inc - Engineering	1,478.48	272.76	928.14	2,679.38	1357
		0.00	0.00	0.00	0.00	
	CURRENT BALANCE DUE	9,074.35	1,674.10	5,696.55	16,445.00	-
	PRIOR BALANCE DUE		0.00	0.00		=
	FRIOR BALANCE DUE		0.00	0.00		
	TOTAL BALANCE DUE		1,674.10	5,696.55		

Please make your check payable to: Harris County MUD #132 c/o Myrtle Cruz, Inc 3401 Louisiana Street Ste 400 Houston, TX 77002-9552

If you have any questions, please don't hesitate to call or email: Karrie Kay, bookkeeper for the district 713-759-1368 x125 kay@mcruz.com

HC MUD 132 TexStar Logic Rate Sheet

		1 CAG tu 1	Logio riaco onico	•		
Rate	Net Asset Value	Interest	Denosits	Withdrawals	Account Balance	Market Balance
						\$1,779,492,27
		•				\$3,908,750.12
				•		\$7,314,575.40
		•			\$8,322,665,16	\$8,323,214,46
		•			\$6,367,611.91	\$6,369,719.59
	1.000075	\$0.00	\$3,883.21	-\$1,260,000.00	\$5,111,495.12	\$5,111,878.48
0.0875	0.999688	\$341.14	\$460,720.00	\$0.00	\$5,572,556.26	\$5,570,817.62
0.1080	0.999131	\$406.84	\$190,000.00	-\$225,000.00	\$5,537,963.10	\$5,533,150.61
0.2493	0.999587	\$469.84	\$25,000.00	\$0.00	\$5,563,432.94	\$5,561,135.24
0.4195	0.999481	\$1,183.01	\$10,000.00	\$0.00	\$5,574,615.95	\$5,571,722.72
0.8113	0.999515	\$1,920.16	\$0.00	\$0.00	\$5,576,536.11	\$5,573,831.49
1.1797	0,999335	\$9,253.35	\$242,653.94	\$0.00	\$5,828,443.40	\$5,824,567.49
1.6538	0.999566	\$0.00	\$20,000.00	\$0.00	\$5,848,443.40	\$5,845,905.18
2.1619	0.999736	\$8,094.63	\$250,606.96	\$0.00	\$6,107,144.99	\$6,105,532.70
2.4756	0.999660	\$10,842.47	\$0.00	\$0.00	\$6,117,987.46	\$6,115,907.34
3.1167	0.999686	\$12,448.75	\$15,000.00	\$0.00	\$6,145,436.21	\$6,143,506.54
3.9291	1.000007	\$16,227.56	\$0.00	\$0.00	\$6,161,663.77	\$6,161,706.90
	0.1080 0.2493 0.4195 0.8113 1.1797 1.6538 2.1619 2.4756 3.1167	0.6951 1.000280 1.1643 1.020593 2.0575 1.275583 2.3387 1.150061 0.7475 1.000779 0.0570 1.000075 0.0875 0.999688 0.1080 0.999131 0.2493 0.999587 0.4195 0.999481 0.8113 0.999515 1.1797 0.999335 1.6538 0.999566 2.1619 0.999736 2.4756 0.999660 3.1167 0.999686	Rate Net.Asset.Value. Interest 0.6951 1.000280 \$0.00 1.1643 1.020593 \$0.00 2.0575 1.275583 \$0.00 2.3387 1.150061 \$0.00 0.7475 1.000779 \$0.00 0.0570 1.000075 \$0.00 0.0875 0.999688 \$341.14 0.1080 0.999131 \$406.84 0.2493 0.999587 \$469.84 0.4195 0.999481 \$1,183.01 0.8113 0.999515 \$1,920.16 1.1797 0.999335 \$9,253.35 1.6538 0.999566 \$0.00 2.1619 0.999736 \$8,094.63 2.4756 0.999660 \$10,842.47 3.1167 0.999686 \$12,448.75	Rate Net.Asset.Value. Interest Deposits 0.6951 1.000280 \$0.00 \$2,157,027.62 1.1643 1.020593 \$0.00 \$1,544,156.21 2.0575 1.275583 \$0.00 \$2,303,394.52 2.3387 1.150061 \$0.00 \$1,149,687.06 0.7475 1.000779 \$0.00 \$569,625.62 0.0570 1.000075 \$0.00 \$3,883.21 0.0875 0.999688 \$341.14 \$460,720.00 0.1080 0.999131 \$406.84 \$190,000.00 0.2493 0.999587 \$469.84 \$25,000.00 0.4195 0.999481 \$1,183.01 \$10,000.00 0.8113 0.999515 \$1,920.16 \$0.00 1.1797 0.999335 \$9,253.35 \$242,653.94 1.6538 0.999566 \$0.00 \$20,000.00 2.1619 0.999736 \$8,094.63 \$250,606.96 2.4756 0.999660 \$10,842.47 \$0.00 3.1167 0.999686 \$12,448.75 <td>0.6951 1.000280 \$0.00 \$2,157,027.62 -\$377,981.89 1.1643 1.020593 \$0.00 \$1,544,156.21 \$0.00 2.0575 1.275583 \$0.00 \$2,303,394.52 \$0.00 2.3387 1.150061 \$0.00 \$1,149,687.06 \$1,546,381.64 0.7475 1.000779 \$0.00 \$569,625.62 -\$2,524,678.87 0.0570 1.000075 \$0.00 \$3,883.21 -\$1,260,000.00 0.1080 0.999131 \$406.84 \$190,000.00 -\$225,000.00 0.2493 0.999587 \$469.84 \$25,000.00 \$0.00 0.4195 0.999481 \$1,183.01 \$10,000.00 \$0.00 0.8113 0.999515 \$1,920.16 \$0.00 \$0.00 1.1797 0.999335 \$9,253.35 \$242,653.94 \$0.00 1.6638 0.999566 \$0.00 \$20,000.00 \$0.00 2.4756 0.999660 \$10,842.47 \$0.00 \$0.00 3.1167 0.999686 \$12,448.75 \$15,000.00</td> <td>Rate Net,Asset,Value. Interest Deposits Withdrawals Account Balance 0.6951 1.000280 \$0.00 \$2,157,027.62 -\$377,981.89 \$1,779,045.73 1.1643 1.020593 \$0.00 \$1,544,156.21 \$0.00 \$3,323,201.94 2.0575 1.275583 \$0.00 \$2,303,394.52 \$0.00 \$5,626,596.46 2.3387 1.150061 \$0.00 \$1,149,687.06 \$1,546,381.64 \$8,322,665.16 0.7475 1.000779 \$0.00 \$569,625.62 -\$2,524,678.87 \$6,367,611.91 0.0570 1.000075 \$0.00 \$3,883.21 -\$1,260,000.00 \$5,572,556.26 0.1080 0.999131 \$406.84 \$190,000.00 \$0.00 \$5,572,556.26 0.1080 0.999481 \$1,183.01 \$10,000.00 \$0.00 \$5,572,556.26 0.8113 0.999515 \$1,920.16 \$0.00 \$0.00 \$5,574,615.95 0.8113 0.999566 \$0.00 \$20,000.00 \$0.00 \$5,5828,443.40 1.6538 0.999566</td>	0.6951 1.000280 \$0.00 \$2,157,027.62 -\$377,981.89 1.1643 1.020593 \$0.00 \$1,544,156.21 \$0.00 2.0575 1.275583 \$0.00 \$2,303,394.52 \$0.00 2.3387 1.150061 \$0.00 \$1,149,687.06 \$1,546,381.64 0.7475 1.000779 \$0.00 \$569,625.62 -\$2,524,678.87 0.0570 1.000075 \$0.00 \$3,883.21 -\$1,260,000.00 0.1080 0.999131 \$406.84 \$190,000.00 -\$225,000.00 0.2493 0.999587 \$469.84 \$25,000.00 \$0.00 0.4195 0.999481 \$1,183.01 \$10,000.00 \$0.00 0.8113 0.999515 \$1,920.16 \$0.00 \$0.00 1.1797 0.999335 \$9,253.35 \$242,653.94 \$0.00 1.6638 0.999566 \$0.00 \$20,000.00 \$0.00 2.4756 0.999660 \$10,842.47 \$0.00 \$0.00 3.1167 0.999686 \$12,448.75 \$15,000.00	Rate Net,Asset,Value. Interest Deposits Withdrawals Account Balance 0.6951 1.000280 \$0.00 \$2,157,027.62 -\$377,981.89 \$1,779,045.73 1.1643 1.020593 \$0.00 \$1,544,156.21 \$0.00 \$3,323,201.94 2.0575 1.275583 \$0.00 \$2,303,394.52 \$0.00 \$5,626,596.46 2.3387 1.150061 \$0.00 \$1,149,687.06 \$1,546,381.64 \$8,322,665.16 0.7475 1.000779 \$0.00 \$569,625.62 -\$2,524,678.87 \$6,367,611.91 0.0570 1.000075 \$0.00 \$3,883.21 -\$1,260,000.00 \$5,572,556.26 0.1080 0.999131 \$406.84 \$190,000.00 \$0.00 \$5,572,556.26 0.1080 0.999481 \$1,183.01 \$10,000.00 \$0.00 \$5,572,556.26 0.8113 0.999515 \$1,920.16 \$0.00 \$0.00 \$5,574,615.95 0.8113 0.999566 \$0.00 \$20,000.00 \$0.00 \$5,5828,443.40 1.6538 0.999566

INVESTMENT REPORT, AUTHORIZATION AND REVIEW

			DO INCIN		INVESTIGATION AND REVIEW	LAILAA			
Report for			•				•		
Harris County MUD #132 AAAm		Prepared for the reporting period ("Period") from	eporting per	iod ("Period") fro	m	11/1/2022	to	11/30/2022	
Investment Pools	Rate	Beginnii	Beginning Value for Period	Period	Gain (Loss) to	Deposits or	Endir	Ending Value for Period	eriod
fund		Book	N.A.V.	Market	Market Value	(Withdrawals)	Book	N.A.V.	Market
OP Logic (TexStar)	3.9291%	6,145,436.21	0.99969	6,143,506.54	0.00	16,227.56	6,161,663.77	1.000007	6,161,706.90
	3.9291%	6,145,436.21		6,143,506.54	0.00	16,227.56	6,161,663.77		6,161,706.90
Certificates of Deposits		Purchase	Term in	Begin Value	Interest accrued	Deposits or	Ending Value	Date of	Date of
fund		Value	Days	for Period	this period	(Withdrawals)	for Period	Purchase	Maturity
OA Veritex Bank	3.10%	240,000.00	365	241,488.00	611.51	0.00	242,099.51	8/20/2022	8/20/2023
OA Bank of Brenham	2.50%	225,340.52	365	226,158.54	463.03	0.00	226,621.57	9/9/2022	9/9/2023
OA Wallis State Bank	0.12%	240,600.63	365	240,788.89	23.73	0.00	240,812.62	3/8/2022	3/8/2023
OA Lone Star Capital Bank	0.35%	240,000.00	365	240,711.12	71.62	0.00	240,782.74	12/27/2021	12/27/2022
OA Independent Bank	0.10%	240,841.11	365	241,038.40	22.38	0.00	241,060.78	1/6/2022	1/6/2023
OA Allegiance Bank	0.45%	247,297.10	365	248,202.61	112.81	0.00	248,315.42	1/8/2022	1/8/2023
	1.0847%	1,434,079.36	365	1,438,387.57	1,305.07	0.00	1,439,692.64		123

Compliance Statement.

total investments

3.3921%

7,579,515.57

365

7,581,894.11

1,305.07

16,227.56

7,601,356.41

wam:

24

The investments (reported on above) for the Period are in compliance with the investment strategy expressed

thereto as determined by the Board to be necessary and prudent for the management of District funds.

This report and the District's Investment Policy are submitted to the Board for its review and to make any changes

in the District's Investment Policy and the Public Funds Investment Act.

(please sign & date)
Mary Jarmon - Recent PFIA Training Date: 10/20/21

Myrtle Cruz, Inc. Vinvest.xls version 2.4

Signatures.

Review.

Bookkeeper (Myrtle Cruz, Ind.) Karrie Kay

-12-

CERTIFICATE FOR ORDER

THE STATE OF TEXAS \$
\$
COUNTY OF HARRIS \$

I, the undersigned officer of the Board of Directors of Harris County Municipal Utility District No. 132, hereby certify as follows:

1. The Board of Directors of Harris County Municipal Utility District No. 132 convened in regular session on the <u>Market</u> day of <u>Recember</u>, 20<u>2</u>, and the roll was called of the members of the Board:

Tim Stine	President
Don House	Vice President
Gregg Mielke	Secretary
Michael Whitaker	Assistant Secretary
Joey Lopez	Assistant Secretary

and all of said persons were present except Director(s) ______, thus constituting a quorum. Whereupon, among other business, the following was transacted at the meeting: a written

ORDER ADOPTING SECTION 49.2731 ELECTRONIC BIDDING RULES

was introduced for the consideration of the Board. It was then duly moved and seconded that the order be adopted, and, after due discussion, the motion, carrying with it the adoption of the order, prevailed and carried unanimously.

2. A true, full, and correct copy of the aforesaid order adopted at the meeting described in the above and foregoing paragraph is attached to and follows this certificate; the action approving the order has been duly recorded in the Board's minutes of the meeting; the persons named in the above and foregoing paragraph are the duly chosen, qualified, and acting officers and members of the Board as indicated therein; each of the officers and members of the Board was duly and sufficiently notified officially and personally, in advance, of the time, place, and purpose of the aforesaid meeting, and that the order would be introduced and considered for adoption at the meeting, and each of the officers and members consented, in advance, to the holding of the meeting for such purpose; the meeting was open to the public as required by law; and public notice of the time, place, and subject of the meeting was given as required by Chapter 551, Texas Government Code, and Section 49.063, Texas Water Code.

SIGNED AND SEALED on December 15, 2022.

Secretary, Board of Directors

(SEAL)

ORDER ADOPTING SECTION 49.2731 ELECTRONIC BIDDING RULES

WHEREAS, Section 49.2731 of the Texas Water Code permits a district to receive bids under Section 49.273 of the Texas Water Code through electronic transmission, provided that the district adopts rules to ensure the identification, security, and confidentiality of electronic bids and to ensure that the electronic bids remain effectively unopened until the scheduled bid opening; and

WHEREAS, the Board of Directors (the "Board") of Harris County Municipal Utility District No. 132 (the "District") has considered the District's operations and activities and has determined that the adoption of the Section 49.2731 Electronic Bidding Rules set forth in Appendix "A" to this Order (the "Rules") will benefit the District; and

WHEREAS, the Board desires to evidence its approval of the Rules and to adopt the Rules; Now, Therefore,

BE IT ORDERED BY THE BOARD OF DIRECTORS OF THE DISTRICT THAT:

Section 1. Approval and Adoption of the Rules. The Board of the District hereby approves and adopts the Rules set forth in Appendix "A" to this Order, to be effective on the date below and to remain in force and affect until an express contrary action of the Board.

Section 2. Declaration of Policy, Purpose and Intent. The policy, purpose and intent of the Rules is to ensure the identification, security, and confidentiality of electronic bids, to ensure that the electronic bids remain effectively unopened until the proper time, and to ensure that an electronic bid received pursuant to the Rules is treated as a sealed bid as required by Texas Water Code Section 49.2731.

PASSED AND APPROVED on December 17, 2022.

President, Board of Directors

ATTEST:

Secretary, Board of Directors

(SEAL)



APPENDIX "A"

SECTION 49.2731 ELECTRONIC BIDDING RULES

Section 1. Policy, Purpose and Intent. The Board of Directors ("Board") of Harris County Municipal Utility District No. 132 ("District") has developed these Electronic Bidding Rules ("Rules") as allowed by Section 49.2731 of the Texas Water Code ("TWC Section 49.2731") to permit the receipt of bids under Section 49.273 of the Texas Water Code ("TWC Section 49.2731" and together with TWC Section 49.2731, the "Applicable Electronic Bidding Statutes") through electronic transmission. The Board has determined that adoption of the Rules is a benefit to the District and that the Rules are sufficient to ensure (1) the identification, security, and confidentiality of electronic bids; (2) that the electronic bids remain effectively unopened until the proper time; and (3) that any provision of Chapter 49 of the Texas Water Code that applies to a sealed bid applies to electronic bids.

<u>Section 2.</u> <u>Definitions.</u> Unless otherwise noted, the following definitions apply throughout these Rules:

- A. "Bid" means any bid tendered to the District pursuant to the Applicable Electronic Bidding Statutes.
- B. "Bid Invitation" means the bidding documents, plans, specifications, and other data, prepared in connection with inviting potential Bids by the Procurement Officer pursuant to the Applicable Electronic Bidding Statutes.
- C. "Electronic Signature" has the meaning ascribed to such term in the Texas Uniform Electronic Transactions Act, Tex. Bus. & Com. Code Ann. Section 322.002(8), as amended from time to time, which as of the date of the adoption of this Order reads as follows: an electronic sound, symbol, or process attached to or logically associated with a record and executed or adopted by a person with the intent to sign the record.
- D. "Electronic Bid" means a Bid submitted to the District's Procurement Officer via the internet or other permitted electronic means.
- E. "Procurement Officer" means the District's engineer or landscape architect, or their respective designees.

Section 3. <u>Bid Invitation</u>. If Electronic Bids are to be accepted for a project, the Procurement Officer is responsible for including in the Bid Invitation proper notice to potential bidders of the option to submit an Electronic Bid. Although the Bid Invitation shall be prepared and implemented by the Procurement Officer as an independent contractor, at a minimum such notice shall advise prospective bidders that:

• Electronic bidding is available and the address or point of electronic receipt to which the Electronic Bid must be sent.

- Electronic Bids shall be considered only if the electronic commerce method was specifically stipulated or permitted by the solicitation or an addendum.
- Electronic Bids and related bid security(ies) shall contain all required Bid information and certifications, in each case in accordance with all applicable competitive bidding requirements.
- If, upon being opened, an Electronic Bid is unreadable to the degree that material conformance to the requirements of the Bid Invitation cannot be ascertained, such Electronic Bid will be rejected without liability to the District or the Procurement Officer, unless such bidder provides clear and convincing evidence (a) of the content of the Electronic Bid as originally submitted and (b) that the unreadable condition of the Electronic Bid was caused solely by error or malfunction of the District's or the Procurement Officer's software or hardware, or by other District or Procurement Officer mishandling.
- Electronic Bid submission is subject to electronic interface latency, which can result in transmission delays; and bidders assume the risk of late transmission/submission; and neither the District nor the Procurement Officer shall be held liable if an interested bidder is unable to submit a complete Electronic Bid prior to the published deadline due to technical issues or obstructions.
- Any tampering with the electronic bidding system, the electronic bidding process or Electronic Bid documents by an interested bidder shall result in the bid of such bidder being rejected.

<u>Section 4.</u> <u>Electronic Bid Acceptance Program</u>. Prior to accepting Electronic Bids, the Procurement Officer shall establish a program (an "Electronic Bid Acceptance Program") that ensures: (1) the identification, security, and confidentiality of Electronic Bids, (2) that Electronic Bids remain effectively unopened until the proper time, and (3) that any provision of Chapter 49 of the Texas Water Code that applies to a sealed bid applies to an Electronic Bid. Although the Electronic Bid Acceptance Program shall be designed and implemented by the Procurement Officer as an independent contractor to achieve these goals, it shall in any event meet the following minimum criteria:

- Each bidder must be able to transmit an Electronic Bid and bid securities securely and confidentially through bid encryption or other protection measures.
- If the District has adopted an Order Adopting Electronic Signature Rules for Construction Contracts, the Electronic Bid Acceptance Program must provide bidders with the ability to submit Electronic Signatures on bid securities.
- Establish a process for interested bidders to electronically certify their identity and the validity of their submitted Bid.

- Procurement Officer shall include notice of the availability of electronic bidding in any legal notice or advertisement of the project or an addendum and shall include any registration deadlines.
- Each bidder must receive prompt confirmation of the timely electronic filing of the bidder's Electronic Bid, including securities.
- Each bidder must be able to submit, resubmit, replace and/or withdraw the bidder's filed Electronic Bid and securities prior to the time Bids are opened.
- Each Electronic Bid must be inaccessible or unreadable to all others except for the bidder prior to the time Bids are opened.
- The portal for filing Electronic Bids must have a mechanism to block any additional Bids or modifications to Bids at and after the time at which Bids are scheduled to be opened.
- Procurement Officer must have full and immediate access to the Bids and bid bonds at the time Bids are designated to be opened, but not prior to that time.
- Only Bids (Electronic Bids or otherwise) received prior to the published deadline shall be considered.
- All modifications to the Invitation to Bid shall be announced in an addendum published through the applicable electronic bidding system.
- Electronic Bids and modifications shall be opened publicly, in the presence of one or more witnesses, at the time and place designated in the Invitation for Bids.
- Procurement Officer must be able to verify when Bid information and other relevant data are received in order to address any bid protests due to technical issues encountered in submitting Electronic Bids.

Section 5. Procurement Officer's Certification. If Electronic Bids are submitted for a project, the Procurement Officer shall include a certification in his/her recommendation of award that the Rules and Section 49.2731 of the Texas Water Code have been followed in soliciting, opening, reviewing and recommending award of the winning Bid. The certification shall be in substantially the same form as Exhibit 1 attached hereto.

<u>Section 6.</u> <u>Reports and Updates.</u> The Rules shall be evaluated by the Procurement Officer as necessary from time to time and the Procurement Officer shall recommend changes to the Rules to the Board as appropriate. If presented with proposed changes by the Procurement Officer, the Board will determine whether to accept, modify or reject such changes.

EXHIBIT 1 TO SECTION 49.2731 ELECTRONIC BIDDING RULES

ENGINEER'S OR LANDSCAPE ARCHITECT'S CERTIFICATE: TEXAS WATER CODE SECTION 49.2731 ELECTRONIC BIDDING RULES COMPLIANCE

	I, the	unders	signed,	, a di	uly reg	ister	red profe	essiona	al engine	er or	landscap	e archi	tect
under	the	laws	of	the	State	of	Texas,	and	author	ized	represen	ntative	of
					, th	ne d	uly app	ointed	and act	ing c	onsulting	g engine	er or
landsca	ape ar	chitect	for Ha	arris (County	Mur	nicipal Ut	ility D	istrict No	. 132	("District	") do h	ereby
certify	that:						-	•				,	,
J													
	I am f	familiar	with	and h	nave ex	amiı	ned Texa	as Wat	er Code	Sectio	ns 49.273	3 and 49	.2731,
the Dis	strict's	Electro	onic Bi	idding	g Rule	s ("F	Rules"), a	and th	e softwa	re un	der whic	h the D	<mark>istr</mark> ict)
<mark>receive</mark>	d bid	s for th	e follo	wing	projec	t thi	rough el	ectroni	ic transm	issior	n: [INSEF	RT IDEN	JTITY
OF PRO	OJECT	Γ].											
		2	2 ()	_					Code Sec				
` '					_				designed				
-				-				that e	lectronic	ally s	ubmitted	l bids re	emain
effectiv	ely ur	nopeneo	d until	the p	roper t	ime.							
	147TTN	IECC M	3 / TTA	NID /	A NIDA D	DOE	EECCIONI	AT CE	AT this	.1	£		
	VVIIIV	NESS IVI	І ПА.	ND F	AND P	KOF	ESSION	AL SE	EAL this	u	ay or		
20													
						-							
						-			, Re	gister	ea		
							Professio		0				
						_	Kegistrai	10n IN	D				
	(CEAI												
	(SEAI	- J											

CERTIFICATE FOR ORDER

THE STATE OF TEXAS \$

\$
COUNTY OF HARRIS \$

I, the undersigned officer of the Board of Directors of Harris County Municipal Utility District No. 132, hereby certify as follows:

1. The Board of Directors of Harris County Municipal Utility District No. 132 convened in regular session on the state of the members of the Board:

Tim Stine	President
Don House	Vice President
Gregg Mielke	Secretary
Michael Whitaker	Assistant Secretary
Joey Lopez	Assistant Secretary

and all of said persons were present except Director(s) ________, thus constituting a quorum. Whereupon, among other business, the following was transacted at the meeting: a written

ORDER ADOPTING ELECTRONIC SIGNATURE RULES FOR CONSTRUCTION CONTRACTS

was introduced for the consideration of the Board. It was then duly moved and seconded that the order be adopted, and, after due discussion, the motion, carrying with it the adoption of the order, prevailed and carried unanimously.

2. A true, full, and correct copy of the aforesaid order adopted at the meeting described in the above and foregoing paragraph is attached to and follows this certificate; the action approving the order has been duly recorded in the Board's minutes of the meeting; the persons named in the above and foregoing paragraph are the duly chosen, qualified, and acting officers and members of the Board as indicated therein; each of the officers and members of the Board was duly and sufficiently notified officially and personally, in advance, of the time, place, and purpose of the aforesaid meeting, and that the order would be introduced and considered for adoption at the meeting, and each of the officers and members consented, in advance, to the holding of the meeting for such purpose; the meeting was open to the public as required by law; and public notice of the time, place, and subject of the meeting was given as required by Chapter 551, Texas Government Code, and Section 49.063, Texas Water Code.

SIGNED AND SEALED on Necewber 15, 2022.

(SEAL)

Secretary, Board of Directors

ORDER ADOPTING ELECTRONIC SIGNATURE RULES FOR CONSTRUCTION CONTRACTS

WHEREAS, the Texas Uniform Electronic Transactions Act, Texas Business and Commerce Code, Chapter 322 (as amended from time to time, the "Texas UETA") states that the use of an electronic signature on a contract, including one of a governmental entity, may not be denied legal effect or enforceability solely because it is in electronic form; and

WHEREAS, the Board of Directors (the "Board") of Harris County Municipal Utility District No. 132 (the "District") desires to increase the efficiency of the execution of documentation to be entered into in connection with its construction contract documents by expressly accepting electronic signatures for such documentation; and

WHEREAS, the District desires to adopt rules regarding acceptance of electronic signatures as permitted by the Texas UETA and other applicable law; and

WHEREAS, the Board has considered the District's operations and activities and has determined that the express adoption of rules for the acceptance of electronic signatures as set forth in Appendix "A" to this Order (the "Rules") will benefit the District; and

WHEREAS, the Board desires to both evidence its approval of the Rules and also adopt the Rules; Now, Therefore,

BE IT ORDERED BY THE BOARD OF DIRECTORS OF THE DISTRICT THAT:

<u>Section 1.</u> <u>Approval and Adoption of the Rules</u>. The Board hereby approves and adopts the Rules, to be effective on the date below, to remain in force and effect until an express contrary action of the Board.

<u>Section 2.</u> <u>Declaration of Policy, Purpose, and Intent</u>. The purpose, policy and intent of the Rules is to increase the efficiency of the execution of documentation to be entered into in connection with its construction contract documents by expressly accepting electronic signatures for such documentation, as permitted by the Texas UETA and other applicable law.

[EXECUTION PAGE FOLLOWS]

PASSED AND APPROVED this day of Necember, 2022.

President, Board of Directors

ATTEST:

Secretary, Board of Directors

(SEAL)



APPENDIX "A"

ELECTRONIC SIGNATURE RULES FOR CONSTRUCTION CONTRACTS

Section 1. Policy, Purpose and Intent. The Board of Directors ("Board") of Harris County Municipal Utility District No. 132 (the "District") has developed these Electronic Signature Rules for Construction Contracts (the "Rules"), as permitted by the Texas Uniform Electronic Transactions Act, Texas Business and Commerce Code, Chapter 322 (as amended from time to time, the "Texas UETA"), in order to increase the efficiency of the execution of documentation to be entered into in connection with its Construction Contracts (as defined in Section 2 hereof) by expressly accepting electronic signatures for such documentation. The Board approved and adopted these Rules by its Order dated December 15, 2022 (the "Order").

<u>Section 2.</u> <u>Definitions.</u> Unless otherwise noted, the following definitions apply throughout these Rules:

- A. "Electronic Signature" has the meaning ascribed to such term in the Texas UETA, which as of the date of the Order reads as follows: An electronic sound, symbol, or process attached to or logically associated with a record and executed or adopted by a person with the intent to sign the record.
- B. "Construction Contract" means a contract for construction work entered into by the District, which shall include the bonds, change orders, addenda, exhibits, attachments, riders and pay applications entered into among its various contract documents.
- C. "Procurement Officer" means the District's engineer or landscape architect, or their respective designees.

Section 3. Bid Invitation and other Contract Documents. If Electronic Signatures are to be accepted in connection with a Construction Contract, the Procurement Officer shall be responsible for including in the applicable bid invitations (each such document, a "Bid Invitation"), and other any other applicable documentation, proper notice to potential bidders of the option to utilize Electronic Signatures. Although the Bid Invitations and their related documentation shall be prepared and implemented by the Procurement Officer as an independent contractor, such notice shall at a minimum comply in substance with the following directions:

- A. The Procurement Officer shall include the following language in all Bid Invitations: "By submitting a Bid, bidder acknowledges and agrees that the Contract Documents may be accepted, executed or agreed to through the use of an Electronic Signature, as defined by and in accordance with Owner's Electronic Signature Rules for Construction Contracts."
- B. The Procurement Officer shall include the following language in the General Conditions of the Construction Contract: "ELECTRONIC

COUNTERPARTS; FORM OF BONDS TO BE PROVIDED TO OWNER. The Contract Documents may be executed and delivered in any number of counterparts, each of which so executed and delivered shall be deemed to be an original and all of which shall constitute one and the same instrument. Electronic Signatures, as defined by and in accordance with the Owner's Order Adopting Electronic Signature Rules for Construction Contracts, shall be deemed original signatures for purposes of the Contract Documents and all matters related thereto, with such Electronic Signatures having the same legal effect as physical, wet-ink signatures. Owner, Engineer and Contractor agree that the Contract Documents may be accepted, executed or agreed to through the use of an Electronic Signature. Any document accepted, executed or agreed to in conformity with such Order shall be binding on both Owner and Contractor the same as if it were physically executed, and Owner and Contractor each hereby consent to the use of any third-party electronic signature capture service provider that may be chosen by Owner or Engineer. Notwithstanding the foregoing, any Bond must be provided to Owner either as a physical, wet-ink original, or in the form of a certified and complete copy of such Bond, which may be provided to Owner in electronic form, such as a .pdf file."

<u>Section 4.</u> <u>Electronic Signature Acceptance Program</u>. Prior to accepting Electronic Signatures, the Procurement Officer shall establish a program (an "Electronic Signature Acceptance Program") that ensures compliance with the Rules, which shall at a minimum meet the following criteria:

- Procurement Officer's electronic signature capture software program, if such a program is being utilized, must provide authentication and integrity protection in a manner in accordance with nationally recognized electronic signature capture service providers, such as DocuSign and Adobe.
- Procurement Officer must keep and maintain a record of the executed Construction Contract and also provide an executed and complete copy of the Construction Contract to the District to allow for record retention in accordance with the District's adopted policy.
- Procurement Officer shall include notice of the availability of submitting Electronic Signatures in any legal notice or advertisement for the applicable project, as specified by Section 3 hereof or otherwise.

<u>Section 5.</u> <u>Reports and Updates.</u> The Rules shall be evaluated by the Procurement Officer as necessary from time to time and the Procurement Officer shall recommend changes to the Rules to the Board as appropriate. If presented with proposed changes by the Procurement Officer, the Board will determine whether to accept, modify or reject such changes.



ENGINEER'S REPORT

Date: December 15, 2022

To: Harris County MUD No. 132 Board of Directors

From: Nicholas N. Bailey, P.E.

BGE, Inc.

9. Approve Engineer's Report:

a. Annual Tank Evaluations: Update

Tank	Next	Age/Last	Comments
	Evaluation	Recoat	
WP2 welded GST	Mar-23	2011/2022	2022: Full rehab completed in early 2022.
WP1 HPT1	Aug-23	1997/2018	2022: Exterior only. Good overall condition.
WP1 HPT3	Aug-23	2010/2018	2022: Exterior only. Good overall condition.
WP1 bolted GST	Aug-23	1996/2018	2022: Exterior and interior. Fair overall condition.
			No corrective action recommended at this time.
WP2 HPT1	Oct-23	2014	2022: Exterior only. Fair overall condition. No
			corrective action recommended at this time.
WP1 HPT2	Mar-23	1998/2022	2022: Full rehab completed in early 2022.
WP2 bolted GST	Oct-23	1994/Unknown	2022: Overall fair exterior condition with mild
			corrosion present. Exterior inspection only.
WP1 welded GST	Sept-23	2010	2022: Exterior and interior. Fair overall condition.
			No corrective action recommended at this time.
WP2 HPT2	May-23	2019	2022: Exterior only. Good overall condition.

We are now complete with the 2022 tank inspections.

Engineer's Report Harris County MUD No. 132 December 15, 2022 Page 2 of 4

b. Capital Improvement Projects:

i. Waterline Replacement, Phase 3: ACTION ITEM

We received four bid proposals for this project on Tuesday, December 6. The lowest bid was submitted by G&A Boring Direccional, LLC, Inc. in the amount of \$2,421,293.15. Attached is the bid tab with Recommendation of Award letter. We have also received the revised proposal from Ninyo & Moore in the amount of \$39,400 for construction phase materials testing services (see attached).

The scope of Phase 3 includes Pinehurst of Atascocita Section 1, Pinehurst of Atascocita Section 9, and Golf Villas of Atascocita (Pinehurst of Atascocita Section 3, Reserve A). We have revised the construction plans to remove the two waterline interconnect tie-ins with HCMUD151 in Pinehurst of Atascocita Section 1 as discussed previously.

ii. Waterline Replacement, Phase 4: Update

We are finishing up the design work for the Phase 4 waterline replacement project and are anticipating being able to make the submittals for agency review in early January. Phase 4 will fill in the remaining areas between the first three phases and will have a similar quantity of waterline replacement as Phase 3.

The scope of Phase 4 includes Pinehurst of Atascocita Section 7, Pinehurst of Atascocita Section 11, Atascocita Shores Section 3, and Atascocita Shores Section 5.

iii. Lift Station No. 1 Site Improvements: Update

The contractor, C3 Constructors, LLC, has finished pouring the new concrete pavement and expects to begin work on the areas of new brick fence in early January. We do not have a pay estimate to present this month.

We've been told that TxDOT will begin work on the new driveway into the facility next week.

iv. Kings River Road Drainage: ACTION ITEM

The contractor, Storm Water Solutions, LLC, is complete with the work on the project. We are presenting and recommending approval of Pay Estimate No. 1 & Final in the amount of \$62,004.00 (copy attached).

Engineer's Report Harris County MUD No. 132 December 15, 2022 Page 3 of 4

v. Drainage Channel Culvert Crossing near Point Hole 2: **ACTION ITEM**

The Notice to Proceed was issued to the contractor, Specialty Construction TX, LLC on December 5. They have now mobilized to begin construction. They have submitted requests for change orders in the amount of \$2,600 for removal of two trees in the drainage channel near Rebawood and in the amount of \$1,950 for removal and replacement of an existing 4" irrigation water line that's in conflict with the proposed new drainage culvert.

The scope of the project consists of removing the existing 66" culvert and replacing it with a 7'x4' RCB culvert at the existing cart path crossing just east of the Point Hole 2 green. The scope of work also includes daylighting the channel upstream of the culvert crossing to help reduce the amount of standing water.

vi. Pine Green Lane Sanitary Sewer Replacement: ACTION ITEM

We received six bid proposals for this project on Tuesday, December 13. The lowest bid was submitted by Texas Dewatering, LLC, but they subsequently withdrew their bid due to a substantial error in the bid. The second lowest bid was submitted by Bull-G Construction, LLC in the amount of \$199,691.00. Attached is the bid tab with Recommendation of Award letter.

The purpose of the project is to address multiple sags in the back-of-lot sanitary sewer line, which over time are causing clogs. The design includes a new, deeper sanitary sewer line in this area that can be installed via trenchless construction, with relatively minor impact on the surface.

Additional Drainage Areas: Update

Below is our list of areas of potential drainage improvements:

1. Drainage Channel Outfall to Atascocita Shores – I have had additional correspondence with Bert Keller of Harris County Precinct 3 in the hopes of trying to move forward with partnering on making improvements to the drainage channel between the bulkhead/weir and the outfall at Atascocita Shores Drive. My understanding is that they're still discussing the issue with Harris County Flood Control District. I will continue to follow up with them on the matter.

Engineer's Report Harris County MUD No. 132 December 15, 2022 Page 4 of 4

c. Atascocita Joint Operations Board: Update

The board meets next week. The WWTP rehabilitation project is under construction.

- d. Development Plan Reviews: No Update
- e. Review and Authorize Capacity Commitments: No Update

ACTION ITEMS:

- 1. Review bid results for Waterline Replacement, Phase 3 and consider awarding the contract to G&A Boring Direccional, LLC.
- 2. Approve proposal from Ninyo & Moore for construction materials testing services for Waterline Replacement, Phase 3.
- 3. Approve Pay Estimate No. 1 & Final for Kings River Road Drainage Improvements.
- 4. Approve Change Order requests in the amounts of \$2,600 and \$1,950 for Point Hole 2 Drainage Channel Culvert Crossing.
- 5. Review bid results for Pine Green Lane Sanitary Sewer Replacement and consider awarding the contract to Bull-G Construction, LLC.



December 7, 2022

Harris County Municipal Utility District No. 132 c/o Norton Rose Fulbright US LLP 1301 McKinney, Suite 5100 Houston, TX 77010

Re:

Recommendation of Award Waterline Replacement Phase 3 BGE Job No. 8552-00

Dear Board of Directors:

On Tuesday, December 6, 2022, four bid proposals were received on the above referenced project. G&A Boring Direccional, LLC submitted the lowest total bid in the amount of \$2,421,293.15.

The contractor has successfully completed numerous similar projects for developments in Houston and the surrounding areas. Based on the bid submitted, it is recommended that G&A Boring Directional, LLC be authorized to perform this work for the proposed amount of \$2,421,293.15, contingent upon approved construction plans and verification of their bonds and insurance coverage.

Upon your approval, we will begin immediately to prepare and circulate the appropriate contract documents for execution. Should you have any questions or require any additional information, please call me at 281-558-8700. Please find attached a copy of the bid tabulation.

Sincerely.

Nicholas N. Bailey, PE Senior Project Manager

cc:

Ms. Kathleen Ellison – Norton Rose Fulbright US LLP Ms. Jane Maher – Norton Rose Fulbright US LLP Mr. Kyle Adams – BGE, Inc. BGE CM – Houston TCEQ – Houston

Waterline Replacement Phase 3

Bid Tabulation Bid Date: Tuesday, December 6, 2022 BGE Job No. 8552-00

BIDDERS	Unit A: Base Bid Items	Unit B: Supplemental Bid Items	TOTAL BID
G&A Boring Direccional	\$2,387,993.15	\$33,300.00	\$2,421,293.15
McKinney Construction	\$2,492,920.00	\$36,500.00	\$2,529,420.00
R Construction Civil	\$2,802,771.00	\$37,600.00	\$2,840,371.00
Texkota Enterprises	\$2,862,980.00	\$31,300.00	\$2,894,280.00

Harris County Municipal Utility District No. 132

Waterline Replacement Phase 3

Bid Tabulation Bid Date: Tuesday, December 6, 2022 BGE Job No. 8552-00

G:\TXHNProjects\Districts\HCMUD132\8552-00-WL_Replacement_PH3\LD\03_Constr01_Bid_Phase\2022-12-06_WL_BIDTAB_AA (Waterline Replacement Phase 3).xixx\SUMMARY

	Denotes Mathemalical Errors		GRA Borin	RA Boring Directional	McKinno	Construction		The Charles		
L		VTITNALIO	TINI	I DIECCIOII I	FINIT	INCAMINE CONSTITUTION	R COUS	R Construction CIVII	Гехкота	lexkota Enterprises
듸	ITEM	& UNIT	COST	TOTAL	COST	TOTAL	COST	TOTAL	COST	TOTAL
_5 _	UNIT A: BASE BID ITEMS									
<u></u>	Mobilization; Demobilization; Bonds; Insurance	1 LS	\$ 114,390.15	\$ 114,390.15	\$ 90,000.00	\$ 90,000.00	\$ 21,000.00	\$ 21,000.00	\$ 80,000.00	\$ 80,000.00
7	Furnish, Install and Maintain Traffic Control Devices and appurtenances, in accordance with the Texas Manual on Uniform Traffic Control Devices (Latest Edition)	11.8	\$ 5,000.00	\$ 5,000.00	\$ 40,000.00	\$ 40,000.00	\$ 35,000.00	\$ 35,000.00	\$ 15,000.00	\$ 15,000.00
ო _	Site Restoration Including Replacement of Traffic Signs, Irrigation Systems, Remove and Replace Fence, etc.	1 LS	\$ 12,000.00	\$ 12,000.00	\$ 85,000.00	\$ 85,000.00	\$ 37,500.00	\$ 37,500.00	\$ 50,000.00	\$ 50,000.00
4.	C900-DR18 (class 235) Restrained Joint P.V.C. Water Line (all depths), Trenchless Installation, (including, bends, wyes, crosses, plugs and clamps, reducers and tees):									
	a. 4" Pipe	1,058 LF	\$ 30.00	\$ 31,740.00	\$ 25.00	\$ 26,450.00	\$ 45.00	\$ 47,610.00	\$ 56.00	\$ 59,248.00
	b. 6" Pipe	3,296 LF	\$ 38.00	\$ 125,248.00	\$ 42.00	\$ 138,432.00	\$ 58.00	\$ 191,168.00	\$ 67.00	\$ 220,832.00
	c. 8" Pipe	10,740 LF	\$ 65.00	\$ 698,100.00	\$ 58.00	\$ 622,920.00	\$ 84.00	\$ 902,160.00	\$ 75.00	\$ 805,500.00
	d. 12" Pipe	5,361 LF	\$ 95.00	\$ 509,295.00	\$ 88.00	\$ 471,768.00	\$ 133.00	\$ 713,013.00	\$ 120.00	\$ 643,320.00
	e. 16" Steel Casing (not including pipe)	322 LF	\$ 160.00	\$ 51,520.00	\$ 125.00	\$ 40,250.00	\$ 41.00	\$ 13,202.00	\$ 150.00	\$ 48,300.00
	f. 18" Steel Casing (not including pipe)	862 LF	\$ 180.00	\$ 155,160.00	\$ 175.00	\$ 150,850.00	\$ 71.00	\$ 61,202.00	\$ 165.00	\$ 142,230.00
	g. 20" Steel Casing (not including pipe)	554 LF	\$ 210.00	\$ 116,340.00	\$ 250.00	\$ 138,500.00	\$ 104.00	\$ 57,616.00	\$ 200.00	\$ 110,800.00
က်	Gate Valve and Box: a. 6" Pipe	46 EA	\$ 1,200.00	\$ 55,200.00	\$ 1,800.00	\$ 82,800.00	\$ 1,600.00	\$ 73,600.00	\$ 1,500.00	\$ 69,000.00
	b. 8" Pipe	27 EA	\$ 1,800.00	\$ 48,600.00	\$ 2,650.00	\$ 71,550.00	\$ 2,300.00	\$ 62,100.00	\$ 2,000.00	\$ 54,000.00
	c. 12" Pipe	19 EA	\$ 2,900.00	\$ 55,100.00	\$ 4,500.00	\$ 85,500.00	\$ 4,000.00	\$ 76,000.00	\$ 3,500.00	\$ 66,500.00

Harris County Municipal Utility District No. 132

Waterline Replacement Phase 3

Bid Tabulation Bid Date: Tuesday, December 6, 2022 BGE Job No. 8552-00

G:ITXH/Projects/Districts/HCMUD/132/8552-00-WL_Replacement_PH3\LD\03_Constr\01_Bid_Phase\(\2022-12-06_WL_BIDTAB_AA\)(Waterline Replacement Phase 3), xisx)SUMMARY

Denotes Mathematical Errors			G&A Borii	3&A Boring Direccional	McKinne	McKinney Construction	200	R Construction Civil	Civil	Toylots Enterprises	Entorn	000
		QUANTITY	UNIT	ITEM	TINO	ITEM	TIND		ITEM	LINO		ITEM
ITEM		& UNIT	COST	TOTAL	COST	TOTAL	COST		TOTAL	COST	Ē	TOTAL
6. Fire Hydrant (including cut-open leads; all depths):	III depths):	37 EA	\$ 3,800.00	\$ 140,600.00	\$ 4,950.00	\$ 183,150.00	\$ 5,500.00	⇔	203,500.00	\$ 5,600.00	\$ 20	207,200.00
7. Cut, Plug and Abandon Existing 12" Waterline, Complete-in-Place, In Accordance with the Plans and Specifications	terline, Completend Ind Specifications	4 EA	\$ 700.00	\$ 2,800.00	\$ 1,000.00	\$ 4,000.00	\$ 800.00	∞	3,200.00	\$ 1,500.00	ь	6,000.00
8. 12" Wet Connection, Complete-in-Place, In Accordance with the Plans and Specifications	In Accordance	4 EA	\$ 2,500.00	\$ 10,000.00	\$ 2,200.00	\$ 8,800.00	\$ 800.00	₽	3,200.00	\$ 2,000.00	ь	8,000.00
9. Remove and Dispose of Existing Fire Hydrant	drant	28 EA	\$ 300.00	\$ 8,400.00	\$ 150.00	\$ 4,200.00	\$ 900.00	ь	25,200.00	\$ 200.00	↔	5,600.00
10. Cut Ex. Valve Risers to be Abandoned Below Grade and Bury	elow Grade and	53 EA	\$ 300.00	\$ 15,900.00	\$ 250.00	\$ 13,250.00	\$ 200.00	69	10,600.00	\$ 100.00	ь	5,300.00
11. 2-inch Blow-Off Valve with Box, Complete-in-Place, In Accordance with the Plans and Specifications	e-in-Place, In itions	5 EA	\$ 1,200.00	\$ 6,000.00	\$ 500.00	\$ 2,500.00	\$ 800.00	اھ ج	4,000.00	\$ 2,250.00	₩	11,250.00
12. Plug and Clamp Proposed 4" Waterline, Complete-in-Place, In Accordance with the Plans and Specifications	Complete-in- Specifications	5 EA	\$ 400.00	\$ 2,000.00	\$ 300.00	\$ 1,500.00	\$ 500.00	69	2,500.00	\$ 200.00	ь	1,000.00
13. Single Short Service Replacement Incl. Reconnect To Meter, Complete-in-Place, In Accordance with the Plans and Specifications	Reconnect To with the Plans	102 EA	\$ 800.00	\$ 81,600.00	\$ 850.00	\$ 86,700.00	\$ 800.00	€9	81,600.00	\$ 850.00	es	86,700.00
14. Long Service Replacement Incl. Reconnect To Meter, Complete-in-Place, In Accordance with the Plans and Specifications	ect To Meter, he Plans and	118 EA	\$ 1,200.00	\$ 141,600.00	\$ 1,100.00	\$ 129,800.00	\$ 1,500.00	ь	177,000.00	\$ 1,400.00	\$ 16	165,200.00
15. Reconnection to Existing 1" Golf Course Meter at 8139 1/2 17th Green. Complete-in-Place, In Accordance with the Plans and Specifications	Meter at 8139 1/2 rdance with the	1 EA	\$ 1,400.00	\$ 1,400.00	\$ 15,000.00	\$ 15,000.00	\$ 800.00	8	800.00	\$ 2,000.00	S	2,000.00
TOTAL, UNIT A		i i		\$ 2,387,993.15	10	\$ 2,492,920.00		\$ 2,8	\$ 2,802,771.00		\$ 2,86	\$ 2,862,980.00

Harris County Municipal Utility District No. 132

Naterline Replacement Phase 3

Bid Tabulation

Bid Date: Tuesday, December 6, 2022 BGE Job No. 8552-00

G/IXH/Projects/Districts/HCMUD132)8552-00-WL_Replacement_PH3\LD\03_Constrt01_Bid_Phase\(2022-12-06_WL_BIDTAB_AA \Waterline Replacement)

\$ 2,862,980.00 7,000.00 6,000.00 7,500.00 5,000.00 500.00 2,800.00 1,000.00 1,500.00 31,300.00 31,300.00 \$ 2,894,280.00 Texkota Enterprises
UNIT ITEM
COST TOTAL S ₩ es ↔ 63 69 ь H 70.00 60.00 80.00 10.00 15.00 5.00 \$ 5,000.00 7,500.00 COST ↔ 63 69 G 63 H 500.00 7,000.00 8,000.00 10,800.00 6,000.00 1,000.00 \$ 2,802,771.00 \$ 2,840,371.00 1,500.00 37,600.00 37,600.00 2,800.00 ITEM TOTAL R Construction Civil es υ () 69 49 ь 49 69 မာ 80.00 70.00 5.00 10.00 15.00 80.00 \$ 10,800.00 6,000.00 UNIT w 6 63 4 49 Ø 500.00 9,500.00 9,500.00 7,200.00 4,500.00 1,000.00 \$ 2,492,920.00 \$ 2,529,420.00 2,800.00 1,500.00 36,500.00 36,500.00 Construction ITEM TOTAL G w t) w (f) S B McKinney 95.00 15.00 95.00 10.00 \$ 4,500.00 5.00 80.00 \$ 7,200.00 COST 6 S 63 69 500.00 6,000.00 7,000.00 7,500.00 7,000.00 1,000.00 1,500.00 \$ 2,387,993.15 33,300.00 \$ 2,421,293.15 2,800.00 33,300.00 G&A Boring Direccional
UNIT ITEM
COST TOTAL Ø w S Ø w 60.00 15.00 70.00 5.00 80.00 10.00 7,500.00 7,000.00 (A) Ø Ø Ø QUANTITY 1 EA င် 100 SY 100 SY Ä A 100 CY 100 SY & UNIT 9 35 12"x12" TS&V, Complete-in-Place, In Accordance with the Plans and Specifications 8"x8" TS&V, Complete-in-Place, In Accordance with the Plans and Specifications Remove, Dispose and Replace Reinforced Concrete Pavement (6-inch), with or without asphalt overaly, Incl. Stage II Inlet Protection Barrier (Minimum Bid \$80/EA) Extra Machine Excavation as Directed by the Engineer Complete-in-Place, In Accordance with the Plans and Specifications (Minimum Bid \$10/CY) Complete-in-Place, In Accordance with the Plans and Remove, Dispose and Replace Reinforced Concrete Sidewalk (4-inch) (Minimum Bid \$60/SY) Cement Stabilized Subgrade (6-inch) (Minimum Bid \$70/SY) Extra Hand Excavation as Directed by the Engineer, Specifications (Minimum Bid \$15/CY) Block Sodding (Minimum Bid \$5/SY) UNIT B: SUPPLEMENTAL BID ITEMS Unit B: Supplemental Bid Items Unit A: Base Bid Items Denotes Mathematical Errors TOTAL, UNIT B TOTAL BID SUMMARY Ę





November 29, 2022 Project No. 700806008

Harris County Municipal Utility District No. 132 c/o Mr. Nicholas Bailey, PE BGE, Inc. 1450 Lake Robbins Drive, Suite 310 The Woodlands, Texas 77380

Subject:

Construction Materials Testing and Observation Services Harris County MUD No. 132 Waterline Replacement Phase 3

Pinehurst Trail Drive from Sweetgum Forest Drive to 12th Fairway Lane

Humble, Texas

Dear Mr. Bailey:

We are pleased to present this proposal to provide materials testing services at the subject site. In preparation of this proposal, we have reviewed the provided plans and specifications. The project will consist of the installation of a new waterline. This proposal was prepared without the benefit of a construction schedule and is based on our assumptions as to the needed materials testing.

Ninyo & Moore's Houston laboratory is supervised by registered civil engineers and meets the requirements of the ASTM E329, ASTM C1077, and ASTM D3740. Ninyo & Moore's testing equipment is calibrated annually by representatives utilizing equipment traceable to the National Institute of Standards and Technology, and regularly participates in Cement and Concrete Reference Laboratory (CCRL) and AASHTO's Material Reference Laboratory (AMRL) reference testing. In addition, we are accredited by the American Association for Laboratory Accreditation (A2LA). A list of our scope of accreditation can be found at the A2LA website (www.a2la.org).

SCOPE OF SERVICES

- Perform field compaction testing of the bore pit backfill.
- Perform cast-in-place concrete sampling/testing for paving and sidewalk.
- Perform laboratory testing of soil materials such as Moisture-Density Relationships (Proctor), Atterberg Limits (PI), and 200 Wash.
- Perform laboratory testing to evaluate the compressive strength of cement treated sand and concrete samples.
- Consultation and project management.

ESTIMATED FEE

We propose to provide our services on a time-and-materials basis accrued in accordance with the attached cost estimate. We estimate the fee for our services to be approximately \$39,400 (Thirty-Nine Thousand Four Hundred Dollars). Our estimated fee does not include weekend work, overtime, stand-by time or costs associated with retesting or re-inspecting materials that were found not to be in compliance with the project plans or specifications. Any additional services requested and not part of the cost estimate will be charged in accordance with our attached Schedule of Fees. A breakdown of our fee is presented in the attached Table 1.

To authorize our services, please sign and return the attached Work Authorization and Agreement. We look forward to working with you.

Respectfully submitted, NINYO & MOORE

Philip Nekoranec

Senior Project Manager

PMN/JTS/ls

Attachments: Table 1 - Breakdown of Estimated Fee

Schedule of Fees

Work Authorization and Agreement

Pay 1. Sundenala

Jay Sunderwala, PE

Managing Principal Engineer

Table 1 - Breakdown of Estimated Fed	е					į				
Earthwork										
Engineering Technician										
Waterline	30 days	@	8	hours/day	@	\$	60.00	/hour	\$	14,400.00
Sample Pick Ups	4 days	@	4	hours/day	@	\$	90.00	/hour	\$	1,440.00
Vehicle Usage Charge			256	hours	@	\$	15.00	/hour	\$	3,840.00
Nuclear Density Gauge			240	hours	@	\$	15.00	/hour	\$	3,600.00
Laboratory Testing										
Standard Proctor Density, D 698			5	samples	@	\$	230.00	/sample	\$	1,150.00
Standard Proctor Density Treated Soils, D	698		1	sample	@	\$	255.00	/sample	\$	255.00
200 Wash			5	samples	@	\$	60.00	/sample	\$	300.00
CSS Compressives			16	samples	@	\$	80.00	/sample	\$	1,280.00
Atterberg Limits			5	samples	@	\$	70.00	/sample	\$	350.00
						Sı	ubtotal		\$	26,615.00
Concrete										
Engineering Technician	10 days	@	6	hours/day	@	\$	60.00	/hour	\$	3,600.00
Cylinder Pick Ups (no charge if already										
onsite for other services)	10 days	@	4	hours/day	@	\$	60.00		\$	2,400.00
Vehicle Usage Charge			100	hours	@	\$	15.00		\$	1,500.00
Compression Tests of Cylinders	10 sets	@	4	samples/set	@	\$	80.00	/set	\$	800.00
						Sı	ıbtotal		\$	8,300.00
Engineering Review, Consultation, and Da	ata Proce	ssir	ıg		, Ay		n di ka		÷	
Principal Engineer			4	hours	@	\$	180.00	/hour	\$	720.00
Project Manager			30	hours	@	\$	105.00	/hour	\$	3,150.00
Data Processor			12	hours	@	\$	55.00	/hour	\$	660.00
						Sı	ıbtotal		\$	4,530.00
TOTAL ESTIMATED FEE							10	T _a P	\$	39,445.00

Schedule of Fees

Hourly Charges for Personnel

Professional Staff			
Principal Engineer/Geologist/Environmental Scientist/Certified Industrial Hygienist		\$	180
Senior Engineer/Geologist/Environmental Scientist		\$	150
Senior Project Engineer/Geologist/Environmental Scientist		\$	140
Project Engineer/Geologist/Environmental Scientist		\$	130
Senior Staff Engineer/Geologist/Environmental Scientist			
Staff Engineer/Geologist/Environmental Scientist		\$	110
GIS Analyst		. \$	85
Technical Illustrator/CAD Operator		\$	55
Field Staff			
Special Inspector (Concrete, Masonry, Structural Steel, Welding, and Fireproofing)		. \$	140
Nondestructive Examination Technician (UT, MT, LP)			
Certified Asbestos/Lead Technician			
Field Operations Manager		\$	105
Supervisory Technician		\$	75
Senior Technician			
Technician			
Administrative Staff			
Geotechnical/Environmental/Laboratory Assistant		\$	55
Information Specialist	00	\$	55
Data Processor	MILATILATI	\$	55
Other Charges	1.50	8	A. S.
Concrete Coring Equipment (includes technician)	\$	19	90/hr
Anchor Load Test Equipment (includes technician)	\$	19	90/hr
GPR Equipment	\$		30/hr
Inclinometer)0/hr
Hand Auger Equipment		_	30/hr
Rebar Locator (Pachometer)	_	_	0/hr
Vapor Emission Kit			5/kit
Nuclear Density Gauge			5/hr
X-Ray Fluorescence			'0/hr 50/hr
PID/FID		_	50/nr 25/hr
Air Sampling Pump Field Vehicle	000000		:5/III 5/hr
Expert Witness Testimony		-	00/hr
Direct Expenses	Cost p		
Special equipment charges will be provided upon request.	0000	-140	. 1070

Notes

For field and laboratory technicians and special inspectors, overtime rates at 1.5 times the regular rates will be charged for work performed in excess of 8 hours in one day Monday through Friday, evening hours, and all day on Saturday and Sunday. Rates at twice the regular rates will be charged for all work in excess of 12 hours in one day and on holidays.

Field technician and special inspection hours are charged at a 4-hour minimum, and 8-hour minimum for hours exceeding 4 hours.

Invoices are payable upon receipt. A service charge of 1.5 percent per month may be charged on accounts not paid within 30 days.

The terms and conditions are included in Ninyo & Moore's Work Authorization and Agreement form.

Schedule of Fees for Laboratory	y Te	sting		
SOILS			CONCRETE	
Atterberg Limits, D 4318	\$	70		\$ 20
California Bearing Ratio (CBR), D 1883, per point	\$	240	Compression Strength, C 39 Flexural Test, C 78 or C 293	\$ 30
One Dimensional Consolidation, D 2435			Splitting Tensile Strength, C 496	\$ 125
Consolidation Additional Increments, D 2435	\$	60	Time of Setting of Cement by Vicat Needle, C 191	\$ 250
Hydrometer Analysis, D 422			Concrete Laboratory Mix Verification, Excluding cylinders	
Double Hydrometer Analysis, D 4221	\$	250	Concrete Coring, Measurement, and Compressive Strength	\$ 250
Moisture Content, D 2216			Concrete Core Compressive Strength, Includes Prep, C 42	\$ 90
Moisture and Density, D 2937	\$	55	Concrete Core Measurement, C 174	
Permeability, D 2434	\$	300	Concrete Coring Minimum Charge	
Specific Gravity, D 854	\$	65	Concrete Coring – 4" Diameter to 6-inch depth	
Standard Proctor Density, D 698	\$	230	Concrete Coring Additional Thickness 6" to 12" depth	\$ 11/in
Modified Proctor Density, D 1557	\$	250	Concrete Coring Additional Thickness over 12" depth	\$ 15/in
(Rock corrections add \$70)			Compressive Strength Lt. Wt. Insulating Concrete, C 495	\$ 30
Sieve Analysis, D 422	\$	65	Unit Weight of Lt. Wt. Insulating Concrete, C 495	
Sieve Analysis, 200 Wash, D 1140	\$	60	3	
Swell Test, D 4546	\$	350	FIREPROOFING	
Triaxial Shear, U.U., D 2850 per point	\$	75	Density of SFRM, E 605	\$ 45
Unconfined Compression, D 2166	\$	50	Density of SFRM, E 605 Cohesion/Adhesion of SFRM, E 736	\$ 35
Pinhole Dispersion Test, D 4647	S	320		,
Crumb Test Dispersion Test, D 4647	\$	45	ASPHALT	
Lime Determination, PI Method	\$	275	Asphalt Mix Design Review, Job Spec	\$ 500
Lime Determination, PI Method Lime Determination, pH Method, D 62765	\$	265	Asphalt Mix Design, 5 points	\$ 2500
Compressive Strength Cement Stabilized Sand, D 1633	Š	80	Extraction, % Asphalt, including Gradation, Tex 210F	\$ 230
Standard Proctor Density Treated Soils, D 698	Š	255	Hveem Stability, Tex 208F	\$110/set
Modified Proctor Density Treated Soils, D 1557	Š	270	Bulk Density Lab Molded Samples, Tex 207F	\$ 65/set
,,,,,,,, .	•		Bulk Density Core, Tex 207F	
			Molding Specimens, Tex 206F	\$ 75/set
MASONRY			Measurement of Asphalt Cores	
Brick Absorption, 24-hour submersion, C 67	\$	85	Asphalt Coring Minimum Charge	
Brick Absorption, 5-hour boiling, C 67	\$	85	Asphalt Coring – 4" Diameter to 6-inch depth	
Brick Absorption, 7-day, C 67	\$	85	Concrete Coring Additional Thickness over 6" depth	\$ 10/in
Brick Compression Test, C 67	\$	50	Maximum Theoretical Unit Weight, Tex 227F	\$ 105
Brick Moisture as received, C 67	s	50	Washington Theoretical State Weight, Tox 2217	100
Brick Measurement, C 67	\$	65	AGGREGATES	
CMU Block Compression Test, 8x8x16, C 140	\$	150	Clay Lumps and Friable Particles, C 142	\$ 65
CMU Block Unit Weight and Absorption, C 140	\$	100	Los Angeles Abrasion, C 131 or C 535	\$ 240
CMU Block Moisture Content, C 140	\$	95	Organic Impurities, C 40	\$ 55
CMU Block Measurement, C 140	\$	35	Sieve Analysis, Coarse Aggregate, C 136	\$ 75
Compressive Strength, Grout prism, C 1019, each			Sieve Analysis, Fine Aggregate, C 136	\$ 75
Compressive Strength, Mortar Cube, C 109, each	¢	30	Decantation, C 117	\$ 55
Compressive Onlying Moral Case, O 100, Cach	Ψ	00	Specific Gravity, Coarse, C 127	
			Specific Gravity, Fine, C 128	\$ 135
			Specific Gravity, Fille, G-120	Ψ 100

Special preparation of standard test specimens will be charged at the technician's hourly rate. Ninyo & Moore is accredited to perform the AASHTO equivalent of many ASTM test procedures.



WORK AUTHORIZATION AND AGREEMENT

Please Sign and Return One Copy to:

NINYO & MOORE

2313 W. Sam Houston Parkway, North, Suite 119 Houston, Texas 77043

PROJECT NO. 700806008

PROJECT ADDRESS:

Pinehurst Trail Drive from Sweetgum Forest Drive to 12th Fairway Lane

Humble, Texas

PROJECT DESCRIPTION:

Construction Materials Testing and Observation Services

Harris County MUD No. 132 Waterline Replacement Phase 3

SCOPE OF STUDY:

Please refer to proposal dated November 29, 2022.

FEE: \$39,400 (Thirty-Nine Thousand Four Hundred Dollars – Time and Materials)

PORTION OF FEE IN ADVANCE OF WORK: None

CLIENT:

Harris County MUD No. 132 c/o BGE, Inc.

PHONE: 281-210-5570

1450 Lake Robbins Drive, Suite 310 The Woodlands, Texas 77380

CONTACT: Mr. Nick Bailey, PE

PHONE: 832-592-2725

7. STATEMENT TO BE SENT TO: Client

CONDITIONS OF AGREEMENT BETWEEN CLIENT AND NINYO & MOORE

This AGREEMENT is made by and between: NINYO & MOORE GEOTECHNICAL AND ENVIRONMENTAL SCIENCES CONSULTANTS, hereinafter referred to as CONSULTANT, and Harris County MUD No. 132 c/o BGE, Inc., hereinafter referred to as CLIENT. This AGREEMENT between the parties consists of these TERMS, the attached Proposal identified as No. 700806008 dated November 29, 2022, and any exhibits or attachments noted in the Proposal. Together, these elements will constitute the entire AGREEMENT superseding any and all prior negotiations, correspondence, or agreements either written or oral. Any changes to this AGREEMENT must be mutually agreed to in writing.

STANDARD OF CARE

CLIENT recognizes that subsurface conditions may vary from those observed at locations where borings, surveys, or explorations are made, and that site conditions may change with time. Data, interpretations, and recommendations by CONSULTANT will be based solely on information available to CONSULTANT. CONSULTANT is responsible for those data, interpretations, and recommendations, but will not be responsible for other parties' interpretations or use of the information developed.

Services performed by CONSULTANT under this AGREEMENT are expected by CLIENT to be conducted in a manner consistent with the level of care and skill ordinarily exercised by members of the geotechnical engineering profession practicing contemporaneously under similar conditions in the locality of the project. Under no circumstance is any warranty expressed or implied, made in connection with the providing of geotechnical consulting services.

SITE ACCESS AND SITE CONDITIONS

CLIENT will grant or obtain free access to the site for all equipment and personnel necessary for CONSULTANT to perform the work set forth in this agreement. CLIENT will notify any and all possessors of the project site that CLIENT has granted CONSULTANT free access to the site. Client will protect all property, inside and out, including all plants and landscaping. CONSULTANT will take reasonable precautions to reduce the potential for damage to the site, but it is understood by CLIENT that, in the normal course of work, some damage may occur and the correction of such damage or alteration is not part of this AGREEMENT unless so specified in the Proposal.



Geotechnical & Environmental Sciences Consultants

CLIENT is responsible for accurately delineating the locations of all subterranean structures and utilities. CONSULTANT will take reasonable precautions to avoid known subterranean structures, and CLIENT waives any claim against CONSULTANT, from any claim or liability for injury or loss, including costs of defense, arising from damage done to subterranean structures and utilities not identified or accurately located.

SAMPLE DISPOSAL

CONSULTANT will dispose of remaining soil, rock, and water samples approximately thirty (30) days after submission of the report covering those samples. Further storage or transfer of samples can be made at CLIENT's expense upon CLIENT's prior written request.

MONITORING

If CONSULTANT is retained by CLIENT to provide a site representative for the purpose of monitoring specific portions of construction work or other field activities as set forth in the Proposal, then this phrase applies. For the specified assignment, CONSULTANT will report observations and professional opinions to CLIENT or CLIENT's agent. No action of CONSULTANT or CONSULTANT's site representative can be construed as altering any AGREEMENT between the CLIENT and others. CONSULTANT will report to CLIENT or CLIENT's agent any observed geotechnically related work which, in CONSULTANT's professional opinion, does not conform with plans and specifications. The CONSULTANT has no right to reject or stop work of any agent or subcontractor of CLIENT; such rights are reserved solely for CLIENT. Furthermore, CONSULTANT's presence on the site does not in any way guarantee the completion or quality of the performance of the work of any party retained by CLIENT to provide field or construction-related services.

If CONSULTANT is not retained by Client for the purpose of monitoring construction work or field activities, CONSULTANT will expressly not be held liable or responsible for such activities or for the geotechnical performance of the completed project. Monitoring of construction work or field activities and the geotechnical performance of the completed project is and will remain the sole and express responsibility of the CLIENT or other party designated by the CLIENT.

CONSULTANT will not be responsible for and will not have control or charge of specific means, methods, techniques, sequences or procedures of construction or other field activities selected by any agent or agreement of CLIENT. It is mutually understood and agreed by CLIENT and CONSULTANT that CONSULTANT has no control or enforcement ability over any persons or parties who are not employees of CONSULTANT. CONSULTANT does not purport to be, nor is CONSULTANT responsible for, any safety precautions nor programs incident thereto for such non-employees of CONSULTANT.

OWNERSHIP AND MAINTENANCE OF DOCUMENTS

Unless otherwise specified in this Agreement or in an Addendum, and provided that CONSULTANT has been fully paid for the Services, CLIENT shall have the right to use the documents, maps, photographs, drawings and specifications resulting from CONSULTANT's efforts on the project, for purposes reasonably contemplated by the parties. CONSULTANT shall have the right, but shall not be obligated, to retain copies of all such materials and shall have the right to use the same for any purpose, unless such use would be expected to cause harm to CLIENT. CLIENT shall specify in advance, in writing, and be charged for all arrangements for special or extended-period maintenance of such materials by CONSULTANT. CONSULTANT retains the right of ownership with respect to any patentable concepts or copyrightable materials arising from its Services.

Reuse of any material described by CLIENT, including publication to third parties, on extension of this project or on any other project without CONSULTANT's written authorization, shall be at CLIENT's risk.

BILLING AND PAYMENT

CLIENT will pay CONSULTANT in accordance with the procedures indicated in the Proposal and its attachments. Invoices will be submitted to CLIENT by CONSULTANT alongside the deliverable, and will be due and payable within thirty (30) days. If CLIENT objects to all or any portion of any invoice, CLIENT will so notify CONSULTANT in writing within fourteen (14) calendar days of the invoice date, identify the cause of disagreement, and pay when due that portion of the invoice not in dispute. The parties will immediately make every effort to settle the disputed portion of the invoice. In the absence of written notification described above, the balance as stated on the invoice will be paid.

Invoices are delinquent if payment has not been received within thirty (30) days from date of invoice. CLIENT will pay an additional charge of three quarters of a percent (.75) per month (or the maximum percentage allowed by law, whichever is lower) on any delinquent amount, excepting any portion of the invoiced amount in dispute and resolved in favor of CLIENT. Payment thereafter will first be applied to accrued interest and then to the principal unpaid amount. All time spent and expenses incurred (including any attorney's fees) in connection with collection of any delinquent amount will be paid



Geotechnical & Environmental Sciences Consultants

by CLIENT to CONSULTANT per CONSULTANT's current fee schedules. In the event CLIENT fails to pay CONSULTANT within sixty (60) days after invoices are rendered, CLIENT agrees that CONSULTANT will have the right to consider the failure to pay the CONSULTANT's invoice as a breach of this AGREEMENT and CONSULTANT may cease work on the project. At CONSULTANT's option, CONSULTANT may waive said major breach upon payment by CLIENT of all arrearages and outstanding invoices.

TERMINATION

This AGREEMENT may be terminated by either party seven (7) days after written notice in the event of any provision of this AGREEMENT or in the event of substantial failure of performance by either party, or if CLIENT suspends the work for more than three (3) months. In the event of termination, CONSULTANT will be paid for services performed prior to the date of termination plus reasonable termination expenses, including, but not limited to, the cost of completing analyses, records, and reports necessary to document job status at the time of termination.

RISK ALLOCATION

Many risks potentially affect CONSULTANT by virtue of entering into this AGREEMENT to perform professional consulting services on behalf of CLIENT. The principal risk is the potential for human error by CONSULTANT. For CLIENT to obtain the benefit of a fee which includes a nominal allowance for dealing with CONSULTANT's liability, CLIENT agrees to limit CONSULTANT's liability to CLIENT and to all other parties for claims arising out of CONSULTANT's performance of the services described in this AGREEMENT. The aggregate liability of CONSULTANT will not exceed the limits of our insurance policy for negligent professional acts, errors, or omissions, including attorney's fees and costs which may be awarded to the prevailing party, and to the extent permitted by law.

Limitations on liability in this AGREEMENT are business understandings between the parties voluntarily and knowingly entered into, and shall apply to all theories of recovery including, but not limited to, breach of contract, warranty, tort (including negligence), strict or statutory liability, or any other cause of action, except for willful misconduct or gross negligence. The parties also agree that CLIENT will not seek damages in excess of the limitations indirectly through suits with other parties who may join CONSULTANT as a third-party nor by an award of attorney's fees and costs to the prevailing party in excess of the aggregate liability agreed upon herein by the parties. Parties means CLIENT and CONSULTANT and their officers, employees, agents, affiliates, and subcontractors.

In no event will the CLIENT be liable to Consultant for damages arising out of or related to this AGREEMENT in excess of \$250,000. Both CLIENT and CONSULTANT agree that they will not be liable to each other, under any circumstances, for special, indirect, consequential, or punitive damages arising out of or related to this AGREEMENT.

INDEMNIFICATION

If any claim is brought against CONSULTANT, its employees, agents and subcontractors and/or CLIENT by a third party, relating in any way to the Services, the contribution and indemnification rights and obligations of CONSULTANT and Client, such claim shall be determined as follows:

- If any negligence, breach of contract, or willful misconduct of CONSULTANT caused any damage, injury, or loss claimed by the third party, then CONSULTANT and CLIENT(to the extent permitted by law) shall each indemnify the other against any loss or judgement on a comparative negligence basis (CLIENT responsibility to include that of its agents, employees, and other contractors); and
- Unless CONSULTANT was liable for negligence, breach of contract, or willful misconduct which in whole or in part, caused the damage, injury, or loss asserted in the third party claim, CLIENT (to the extent permitted by law) shall indemnify CONSULTANT against the claim, liability, loss, legal fees, consulting fees, and other costs of defense reasonably incurred.

DISCOVERY OF UNANTICIPATED HAZARDOUS MATERIALS

CLIENT represents that CLIENT has made a reasonable effort to evaluate if hazardous materials are on or near the project site, and that CLIENT has informed CONSULTANT of CLIENT's findings relative to the possible presence of such materials.

Hazardous materials may exist at a site where there is no reason to believe they could or should be present. CONSULTANT and CLIENT agree that the discovery of unanticipated hazardous materials constitutes a changed condition mandating a renegotiation of the scope of work or termination of services. CONSULTANT and CLIENT also agree that the discovery of unanticipated hazardous materials may make it necessary for CONSULTANT to take



Geotechnical & Environmental Sciences Consultants

immediate measures to protect health and safety. CLIENT agrees to compensate CONSULTANT for any equipment decontamination or other costs incident to the discovery of unanticipated hazardous materials.

CONSULTANT agrees to notify CLIENT when unanticipated hazardous materials or suspected hazardous materials are encountered. CLIENT agrees to make any disclosures required by law to the appropriate governing agencies. CLIENT also agrees to hold CONSULTANT harmless for any and all consequences of disclosures made by CONSULTANT which are required by governing law. In the event the project site is not owned by CLIENT, CLIENT recognizes that it is CLIENT's responsibility to inform the property owner of the discovery of unanticipated hazardous materials or suspected hazardous materials.

Notwithstanding any other provision of the AGREEMENT, CLIENT waives any claim against CONSULTANT for injury or loss arising from CONSULTANT's discovery of unanticipated hazardous materials or suspected hazardous materials, including, but not limited to, any costs created by delay of the project and any cost associated with possible reduction of the property's value.

CLIENT will be responsible for ultimate disposal of any samples secured by CONSULTANT which are found to be contaminated.

HOUSE BILL NO. 89 VERIFICATION

As required by Chapter 2270, Government Code, CONSULTANT hereby verifies that CONSULTANT does not boycott Israel and will not boycott Israel through the term of this Agreement. For purposes of this verification, "boycott Israel" means refusing to deal with, terminating business activities with, or otherwise taking any action that is intended to penalize, inflict economic harm on, or limit commercial relations specifically with Israel, or with a person or entity doing business in Israel or in an Israeli-controlled territory, but does not include an action made for ordinary business purposes.

DISPUTE RESOLUTION

If a dispute at law arises from matters related to the services provided under this AGREEMENT and that dispute requires litigation, then:

- The claim will be brought and tried in judicial jurisdiction of the court of the county where CONSULTANT's principal
 place of business is located and CLIENT waives the right to remove the action to any other county or judicial
 jurisdiction, and;
- 2. The prevailing party will be entitled to recovery of all reasonable costs incurred, including staff time, court costs, attorneys' and expert witness fees, and other claim-related expenses.

GOVERNING LAW AND SURVIVAL

If any of the provisions contained in this AGREEMENT are held illegal, invalid, or unenforceable, the enforceability of the remaining provisions will not be impaired. Risk allocation and indemnities will survive termination or failure of this AGREEMENT for any cause.

The parties have read, or had the opportunity to read, the foregoing, including all attachments, addendums, and exhibits hereto, have had an opportunity to discuss the same, understand completely the terms, and willingly enter into this AGREEMENT which will become effective on the date signed below by CLIENT.

Printed Name of Client or Authorized Agent	
Signature of Client or Authorized Agent	Date
Jay Synderwala, PE / Managing Principal Engineer	11/29/22 Date
	PM: PMN



November 30, 2022

Harris County MUD No. 132 c/o Myrtle Cruz Inc 3401 Louisiana Street, Suite 400 Houston, Texas 77002

Attention: Karrie Kay

Re: Pay Estimate No. 1-Final
Harris County MUD 132
Kings River Road Drainage Ditch Improvements
BGE Job No. 9450-00

Dear Ms. Kay:

Enclosed herewith is Pay Estimate No. 1-Final from Storm Water Solutions, LLC for work performed on the referenced project for the period indicated. I have reviewed the quantities completed and submitted for payment, and recommend that this estimate be processed for payment. The enclosed estimate is for your further handling and processing.

Should you have any questions regarding this pay estimate, please contact me at 281-558-8700.

Sincerely,

Gary L. Goessler, PE

Project Manager, Construction Management

TBPE Registration No. F-1046

cc: Blake Kridel – Storm Water Solutions, LLC
Kathleen Ellison – Norton Rose Fulbright US LLP
Jane Maher – Norton Rose Fulbright US LLP
Nick Bailey, PE – BGE
Kyle Adams, PE – BGE

Kings River Road Drainage Ditch Improvements

3401 Louisiana Street, Suite 400 Harris County MUD No. 132 Houston, Texas 77002 c/o Myrtle Cruz Inc Owner:

Karrie Kay Attention:

62,004.00 1-Final Original Contract Amount: \$ Pay Estimate No. Change Orders:

62,004.00 Current Contract Amount: \$

62,004.00 69 Completed to Date:

62,004.00 % Retainage Balance:

Less Previous Payments:

62,004.00 ø Current Payment Due:

Recommended for Approval:

Gary L. Goessler, PE

Project Manager, Construction Management

TBPE Registration No. F-1046

Storm Water Solutions, LLC Contractor:

16110 Hollister Street

Houston, Texas 77066

Blake Kridel Attention:

9450-00

BGE Job No.

08/22/22 - 11/21/22 Estimate Period:

August 22, 2022 Notice to Proceed:

August 11, 2022

Contract Date:

30 Calendar Days Contract Time:

92 Calendar Days Time Charged: 0 Calendar Days Approved Extensions:

-62 Calendar Days Time Remaining:

Acknowledged for Storm Water Solutions, LLC:

Title: Blake A. Kridel - Vice President

Date: 11/30/2022

Storm Water Solutions, LLC

Harris County MUD No. 132 Kings River Road Drainage Ditch Improvements BGE Job No. 9450-00 Pay Estimate No. 1-Final

	ray Estimate No. 1-Final				-		100		-		
lte T	Description	Contract L Quantity	Unit	Unit Price	Amount	Completed This Period T	Amount This Period	Previous Period	Previous Amount	Total Completed	Total
	UNIT A: BASE BID ITEMS:										
	Mobilization & Demobilization	1.00	rs \$	3,200.00 \$	3,200.00	1.00 \$	3,200.00	\$ 00.0	6	1.00 \$	3,200.00
2	Site Preparation: to remove trees, stumps, logs, vegetation, rubbish, debris, organic matter and other objectionable material per the specifications (includes stripping existing topsoil; stockpiling topsoil, replacing topsoil over all disturbed areas unless otherwise instructed; and positive drainage for the entire site)	0,50	AC \$	8, 00.000.8	4,000.00	0.50 \$	4,000.00	\$ 00.00 \$	*	0.50 \$	4,000.00
က်	Remove and dispose of existing sidewalk	5.00	\$ X	100.00 \$	500.00	5.00 \$	500.00	0.00 \$	1.0	5.00 \$	500.00
4	OFF-SITE Disposal of Excess Swale Excavation (including hauling and stockpiling) (Any inquiries regarding this quantity shall be made a minimum of 72 hours prior to bid opening. No adjustments will be made to this quantity after bids are opened)	542.00	⇔ ≿	20.00 \$	10,840.00	542.00 \$	10,840.00	0.00 \$	·	542.00 \$	10,840.00
ć.	Proposed Re-Graded Swale (includes excavation)	613.00	F \$	15.00 \$	9,195.00	613.00 \$	9,195.00	0.00	1.	613.00 \$	9,195.00
g	Lower Ex 18" RCP and Connect Proposed 18" RCP to Ex 18" RCP	1.00	rs \$	8,500.00	8,500.00	1.00 \$	8,500.00	0.00	*	1.00 \$	8,500.00
7.	Proposed 18" RCP	22.00	F \$	52.00 \$	1,144.00	22.00 \$	1,144.00	0.00 \$	ŝ	22.00 \$	1,144.00
ထ်	Proposed 4" thick sidewalk	5.00	\$ ≿s	400.00 \$	2,000.00	5.00 \$	2,000.00	0.00 \$	n ē š	5.00 \$	2,000.00
							_				

Storm Water Solutions, LLC

Harris County MUD No. 132 Kings River Road Drainage Ditch Improvements BGE Job No. 9450-00 Pay Estimate No. 1-Final

Pay Estimate No. 1-Final	No. 1-Final									_	
Item	Description	Contract Quantity	Unit	Unit Price	Amount	Completed This Period	Amount This Period	Previous Period	Previous Amount	Total Completed	Total
9. Traffic Control over	Traffic Control over Duration of Project	1.00	\$ S7 00	8,500.00	8,500.00	1.00 \$	8,500.00	0.00 \$	9 1	1.00 \$	8,500.00
10. Filter Dam (Type 4)		2.00	00 EA \$	3,000.00	6,000.00	2.00 \$	6,000.00	0.00 \$	•	2.00 \$	6,000.00
11. Hydromulch Seedin	Hydromulch Seeding all disturbed areas by construction	0.50	\$ 9C \$	2,000.00 \$	1,000.00	0.50	1,000.00	0.00	119	0.50 \$	1,000.00
12. Relocate existing fire hydra flowline of proposed swale	Relocate existing fire hydrant to avoid conflict with the flowline of proposed swale	1.00	00 EA \$	5,125.00 \$	5,125.00	1.00 \$	5,125.00	0.00	æ	1.00 %	5,125.00
13. Light Clearing and I 18" RCP culverts	Light Clearing and Daylighting of existing swale south of 18" RCP culverts	100.00	00 LF \$	20.00 \$	2,000.00	100.00 \$	2,000.00	0.00 \$	•11	100.00 \$	2,000.00
Unit A: Base Bid Items - Subtotal	Items - Subtotal			€	62,004.00	€7	62,004.00	₩	•7	↔	62,004.00
Total Contract Amount:	unt:			ь	62,004.00						
Change Order No. 1				<i>в</i> э		₩	18	₩	17*	69	134
Change Order No. 2				v		ь	,	t s		69	
Change Order No. 3				<i>ь</i> э	186		298	υ	(a)	€ 3	6
Totals:				<i>.</i>	62,004.00	€9	62,004.00	€9		ь	62,004.00

SPECIALTY CONSTRUCTION TX, LLC

CONTRACTOR PRICING

PROPOSAL INTIATED BY:

OWNER

SUBCONTRACTOR **X** ENGINEER

Change Order #:

ARCHITECT CONTRACTOR

Project Title & Address

GOLF HOLE 2 CULVERT CROSSING REPLACEMENT HCMUD 132

Contractor Name

Specialty Construction TX, LLC

4722 Oakshire Dr. Houston, Tx 77027 Ph: 713-530-5753; 713-623-2667

Project No. 10154-00

002

Federal I.D. # 87-0804764

Description of Work Included in this Request:

REMOVE 2 TREES AND DISPOSE OF OFFSITE

\$ 2,600.00

SUBTOTAL

\$2,600.00

\$2,600.00

\$2,600.00

\$0.00

INC.

CONTRACTOR'S CERTIFICATION: The Contractor through his signature

below, certifies that the materials, labor & equipment meet all the

requirements of the contract and change order documents.

The contractor also certifies that the material, labor & equipment

costs represent a fair value for work noted in this change order.

12/13/2022

Submission Date

Bond & Ins

Subtotal

Total Cost

TAX

Impact On Schedule: Increase Decrease No Change

Salwan Toumajian / Owner

SPECIALTY CONSTRUCTION TX, LLC

CONTRACTOR PRICING

PROPOSAL INTIATED BY:

OWNER ARCHITECT

CONTRACTOR

Change Order #:

001

SUBCONTRACTOR

X ENGINEER

Project Title & Address

GOLF HOLE 2 CULVERT CROSSING REPLACEMENT HCMUD 132

Contractor Name

Specialty Construction TX, LLC

4722 Oakshire Dr. Houston, Tx 77027 Ph: 713-530-5753; 713-623-2667

Project No. 10154-00

Federal I.D. # 87-0804764

Description of Work Included in this Request:

REMOVE 4" WATER LINE AND INSTALL TEMPORARY LINE DURING CULVERT CONSTRUCTION PERIOD

\$850.00

\$ 1,100.00

REMOVE 4" TEMPORARY WATER LINE AND INSTALL PERMANENT WATER LINE AFTER INSTALLATION OF CULVERT

SUBTOTAL

\$1,950.00

CONTRACTOR'S CERTIFICATION: The Contractor through his signature

below, certifies that the materials, labor & equipment meet all the

requirements of the contract and change order documents.

The contractor also certifies that the material, labor & equipment

costs represent a fair value for work noted in this change order.

Salwan Toumajian / Owner

12/9/2022

Submission Date

Bond & Ins INC. Subtotal \$1,950.00 TAX \$0.00 **Total Cost** \$1,950.00

Impact On Schedule:

Increase Decrease No Change



December 13, 2022

Harris County Municipal Utility District No. 132 c/o Norton Rose Fulbright US LLP 1301 McKinney, Suite 5100 Houston, TX 77010

Re: Recommendation of Award

Sanitary Sewer Rehabilitation

BGE Job No. 10130-00

Dear Board of Directors:

On Tuesday, December 13, 2022, six bid proposals were received on the above referenced project. Texas Dewatering, LLC submitted the lowest total bid in the amount of \$130,637.65. However, per Article 16 of the Instruction to Bidders of the Contract Documents, Texas Dewatering, LLC has asked to withdraw their bid due to a substantial error. Bull-G Construction, LLC submitted the second low bid in the amount of \$199,691.00.

The contractor has successfully completed numerous similar projects for developments in Houston and the surrounding areas. Based on the bids submitted, we feel that awarding the contract to the second low bidder in this case will be most advantageous to the District and will result in the most economical and timely completion of the project. It is recommended that Bull-G Construction, LLC be authorized to perform this work for the proposed amount of \$199,691.00, contingent upon approved construction plans and verification of their bonds and insurance coverage.

Upon your approval, we will begin immediately to prepare and circulate the appropriate contract documents for execution. Should you have any questions or require any additional information, please call me at 281-558-8700. Please find attached a copy of the bid tabulation.

Sincerely,

Nicholas N. Bailey, PE Senior Project Manager

cc: Ms. Kathleen Ellison – Norton Rose Fulbright US LLP

Ms. Jane Maher – Norton Rose Fulbright US LLP

Mr. Nick Bailey – BGE, Inc. Mr. Aaron Orozco – BGE, Inc.

BGE CM – Houston

TCEQ – Houston

Sanitary Sewer Rehabiliation

Bid Tabulation Bid Date: Tuesday, December 13, 2022 BGE Job No. 10130-00

	Unit A:	Unit B:	
BIDDERS	Bid Items	Supplemental Bid Items	TOTAL BID
Texas Dewatering	\$98,357.65	\$32,280.00	\$130,637.65
Bull-G Construction	\$167,411.00	\$32,280.00	\$199,691.00
T Construction	\$173,551.00	\$32,280.00	\$205,831.00
DL Glover Utilities	\$205,013.30	\$32,280.00	\$237,293.30
GM Vera's Construction	\$244,082.40	\$39,850.00	\$283,932.40
AR Turnkee Construction	\$376,245.00	\$54,780.00	\$431,025.00

Sanitary Sewer Rehabiliation

Bid Tabulation Bid Date: Tuesday, December 13, 2022 BGE Job No. 10130-00 G:IXTHIProjects/Districts/HCMUD132/10130-00-Sanitary_Sewer_Rehabl/PW03_Constriot_Bid_Phasel(2022-12-13_SANITARY_SEWER_BIDTAB_AA (Sanitary Sewer Rehabilitation),xisxjSUMMARY

	Denotes Mathematical Errors		L	Texas Dewatering	ewaterin	ng ng	L	Bull-G Construction	Constructio	ction	L	T Cons	T Construction	
L		VEITINALIO		LINIT		ITCAA		114117	100000000000000000000000000000000000000	1		и.		
Ë	TEM	& UNIT	2,75.0	COST		TOTAL		COST		TOTAL		COST	·	ITEM TOTAL
5	UNIT A: BASE BID ITEMS													
<u></u>	Mobilization; Demobilization; Bonds; Insurance	1 LS	so	4,500.00	s	4,500.00	S	10,000.00	S	10,000.00	69	25,000.00	ь	25,000.00
7	Furnish, Install and Maintain Traffic Control Devices and appurtenances, in accordance with the Texas Manual on Uniform Traffic Control Devices (Latest Edition) Including Flaggers, Complete-in-Place, In Accordance with the Plans and Specifications	1 LS	v	4,200.00	ь	4,200.00	69	2,500.00	s	2,500.00	ь	2,500.00	မာ	2,500.00
က်	Photographing of Project Limits Pre and Post of Construction, Complete-in-Place, In Accordance with the Plans and Specifications	1 LS	G	1,575.00	69	1,575.00	ь	3,000.00	ω	3,000.00	ь	1,200.00	ь	1,200.00
4,	Pre-construction video-taping of existing 8-inch sanitary line, Complete-in-Place, In Accordance with the Plans and Specifications	461 LF	69	2.10	ø	968.10	ဖ	8.00	es	3,688.00	69	6.00	69	2,766.00
ι,	Remove and dispose existing Sanitary Sewer Manhole, All Depths, Complete-in-Place, In Accordance with the Plans and Specifications	2 EA	s	5,250.00	so.	10,500.00	ь	1,000.00	€	2,000.00	ь	900.00	ь	1,800.00
9	Furnish and Install 8" Sanitary Sewer, All Depths, Complete-in-Place, In Accordance with the Plans and Specifications	461 LF	မာ	47.25	s	21,782.25	ь	135.00	₩	62,235.00	ь	146.00	ы	67,306.00
7.	Post-construction video-taping of proposed 8-inch sanitary line, Complete-in-Place, In Accordance with the Plans and Specifications	461 LF	so	1.80	S	829.80	69	8.00	w	3,688.00	ь	4.00	ь	1,844.00
κċ	Replacement of Service Connection with or without Stack by Excavation, Complete-in-Place, In Accordance with the Plans and Specifications	12 EA	w	1,050.00	φ.	12,600.00	s	2,100.00	မ	25,200.00	ь	2,300.00	49	27,600.00

Sanitary Sewer Rehabiliation

Bid Tabulation Bid Date: Tuesday, December 13, 2022 BGE Job No. 10130-00 G:ITXHIProjects\Districts\HCMUD132\10130-00-Sanitary_Sewer_Rehab\PW03_Constr\01_Bid_Phase\[2022-12-13_SANITARY_SEWER_BIDTAB_AA (Sanitary Sewer Rehabilitation) xisx|SUMMARY

Denotes Mathematical Errors	1	L	Texas	Texas Dewatering		Ĺ	Bull-G Construction	onstru	ction	L	TCon	T Construction	
ITEM	QUANTITY & UNIT		UNIT	- ř 	ITEM TOTAL		UNIT		ITEM TOTAL		UNIT		ITEM TOTAL
 Connection of sanitary sewer pipe to existing or proposed sanitary manhole; including removal and disposal of existing sanitary sewer piping as needed for connection and patching, Complete-in-Place, In Accordance with the Plans and Specifications 	2 EA	ဟ	1,050.00	ь	2,100.00	ဖ	1,500.00	မာ	3,000.00	ф	900.00	69	1,800.00
10. Sanitary Sewer Manhole (4' Dia.), Normal Depth, Complete-in-Place, In Accordance with the Plans and Specifications	3 EA	ဖ	6,300.00	s	18,900.00	တ	8,500.00	မာ	25,500.00	ь	5,300.00	es	15,900.00
 Extra Depth Greater than 8-feet Required for Sanitary Manhole, Complete-in-Place, in Accordance with the Plans and Specifications 	y 7 VF	w	157.50	S	1,102.50	w	400.00	တ	2,800.00	ь	405.00	ь	2,835.00
12. Remove, dispose and replace wood fence, including providing temporary fenceing, Complete-in-Place, In Accordance with the Plans and Specifications.	1LS	ဟ	5,250.00	s	5,250.00	·	10,000.00	w	10,000.00	ь	5,000.00	ь	5,000.00
13. By-Pass Pumping. Complete-in-Place, In Accordance with the Plans and Specifications	1 LS	Ø	3,150.00	ဟ	3,150.00	€	6,000.00	တ	6,000.00	ь	4,200.00	ω	4,200.00
 Trench Safety System as Required for Excavation, Complete-in-Place, In Accordance with the Plans and Specifications 	1 LS	ဟ	2,500.00	ь	2,500.00	v	2,300.00	ဖ	2,300.00	ь	3,800.00	ь	3,800.00
15. Site Restoration, including Sodding, Complete-in- Place, In Accordance with the Plans and Specifications	1 LS	ဟ	4,200.00	w	4,200.00	w	5,000.00	တ	5,000.00	ь	7,500.00	es	7,500.00
16. Storm Water Pollution Prevention Plan, Complete-in- Place, In Accordance with the Plans and Specifications	11.8	ဟ	4,200.00	မာ	4,200.00	69	500.00	es es	500.00	ь	2,500.00	ы	2,500.00
				ω	98,357.65			<u>م</u>	167,411.00			س	173,551.00

Sanitary Sewer Rehabiliation

Bid Tabulation Bid Date: Tuesday, December 13, 2022 BGE Job No. 10130-00 G:TXHNProjects/Districts/HCMUD132/10130-00-Sanitary_Sewer_Rehab/PW03_Constr01_Bid_Phase(|2022-12-13_SANITARY_SEWER_BIDTAB_AA (Sanitary Sewer Rehabilitation) xisx|SUMMARY

Denotes Mathematical Errors Texas Dev	1		Texas D	Texas Dewatering	watering Bull-G Construction	L	Bull-G Construction	onstruct	lon		1	T Construction	
	OUANTITY	LINO	Ш		ITEM		TINI		ITEM		TINIT		ITEM
TEM	Z UNIT	COST	ST	É	TOTAL) Q	COST		TOTAL	0	COST		TOTAL
UNIT B: SUPPLEMENTAL BID ITEMS													
 "Extra" as directed, Excavation and Backfill for Structures, Complete In Place (\$5.00 per CY minimum) 	50 CY	မာ	5.00	S	250.00	v	5.00		250.00	ω	5.00	ь	250.00
 Extra Bank-Sand Backfill as Directed by the Engineer, Complete-in-Place, In Accordance with the Plans and Specifications (\$20/CY Minimum Bid) 	20 CY	vs	20.00	€9	400.00	v	20.00	s	400.00	ശ	20.00	ь	400.00
 Extra Machine Excavation as Directed by the Owner's Representative, Complete-in-Place, In Accordance with the Plans and Specifications (Minimum Bid \$15/CY) 	20 CY	တ	15.00	ဖာ	300.00	w	15.00	ω	300.00	ь	15.00	ь	300.00
 Extra Hand Excavation as Directed by the Owner's Representative, Complete-in-Place, In Accordance with the Plans and Specifications (Minimum Bid \$20/CY) 	20 CY	မာ	20.00	s	400.00	ω	20.00	w	400.00	ь	20.00	ь	400.00
5. Furnish and Install Construction Safety Fence as Directed by the Engineer, Construction Safety Fence shall be comprised of extruded, high density polypropylene, 4 foot tall minimum and orange in color. The mesh openings shall be no larger than 3-1/2 inches by 1-1/2 inches, Complete-in-Place, In Accordance with Plans and Specifications (Minimum Bid \$4/LF)	500 LF	s	4.00	ь	2,000.00	ம	4.00	ဖ	2,000.00	မာ	4.00	ь	2,000.00
 Furnish and Install Well Pointing Systems, as Directed by the Owner's Representative, Complete-in-Place, In Accordance with the Specifications (\$30.00 per LF minimum) 	461 LF	s	30.00	so l	13,830.00	ဖာ	30.00	и	13,830.00	ဟ	30.00	ь	13,830.00

Sanitary Sewer Rehabiliation

Bid Tabulation Bid Date: Tuesday, December 13, 2022 BGE Job No. 10130-00

G:ITXHIProjects\Districts\HCMUD132110130-00-Sanilary_Sawer_Rehab\PM03_Constr01_Bid_Phase\\2022-12-13_SANITARY_SEWER_BIDTAB_AA (Sanitary Sewer Rehabilitation) xisx\SUMMARY

	Denotes Mathematical Errors			Texas Dewatering Bull-G Construction	Texas Dewatering	6	100 John	Bull-G	Bull-G Construction	ction	L	T Con	T Construction	
	TEM	QUANTITY & UNIT		UNIT	FΓ	ITEM FOTAL		UNIT		ITEM TOTAL		UNIT COST		ITEM TOTAL
_	Saw Cut, Removal, Disposal and Replacement of Existing Reinforcedment Concrete Pavement including subgrade and curb, All Thicknesses, with 6" Reinforced Concrete Pavement and Prepare and Compact 6" Cement Stabilized Subgrade with 6" Curb as Directed by the Owner's Representative, Complete-in-Place, In Accordance with the Plans and Specifications (Minimum Bid \$130/SY)	20 SY	S	130.00	ဖ	2,600.00	ဟ	130.00	Ø	2,600.00	ь	130.00	မာ	2,600.00
ωi	 Pot Hole for Utility Investigation as Directed by the Engineer, Complete-in-Place, In Accordance with Plans and Specifications (Minimum Bid \$500/EA) 	5 EA	69	500.00	ဖ	2,500.00	w	500.00	s)	2,500.00	es.	500.00	₩	2,500.00
ெ	. "Extra" as directed, Sanitary Improvements, Complete In Place (\$10,000.00 minimum)	1 LS	₆	10,000.00	s	10,000.00	မာ	10,000.00	တ	10,000.00	↔	10,000.00	6	10,000.00
	TOTAL, UNIT B				es	32,280.00			₩	32,280.00			60	32,280.00
S	SUMMARY													
	Unit A: Base Bid Items				69	98,357.65			ь	167,411.00			မ	173,551.00
	Unit B: Supplemental Bid Items				s	32,280.00			တ	32,280.00			es	32,280.00
	TOTAL BID				s	130,637.65			s	199,691.00			6	205,831.00

Sanitary Sewer Rehabiliation

Bid Tabulation Bid Date: Tuesday, December 13, 2022 BGE Job No. 10130-00

G:TXHIProjects/Districts/HCMUD132/10130-00-Sanitary_Sewer_Rehab/PW03_Constr01_Bid_Phase\\2022-12-13_SANITARY_SEWER_BIDTAB_AA (Sanitary Sewer Rehabilitation),xisx|SUMMARY

	Denotes Mathematical Errors		L	DL Glover Utilities	ver Utilit	ies	L	GM Vera's Construction	Const	ruction	L	AR Turnkee Construction	e Cons	truction
<u> </u>	ITEM	& UNIT		UNIT COST		ITEM TOTAL		UNIT		ITEM TOTAL	_	UNIT		ITEM TOTAL
5	UNIT A: BASE BID ITEMS													
<u> </u>	Mobilization; Demobilization; Bonds; Insurance	1 LS	es	20,700.00	မာ	20,700.00	w	22,170.60	မာ	22,170.60	6 9	21,000.00	(A	21,000.00
7	Furnish, Install and Maintain Traffic Control Devices and appurtenances, in accordance with the Texas Manual on Uniform Traffic Control Devices (Latest Edition) Including Flaggers, Complete-in-Place, In Accordance with the Plans and Specifications	1 LS	(A	6,470.00	S	6,470.00	ம	6,583.40	es	6,583.40	€	7,000.00	€	7,000.00
ن	Photographing of Project Limits Pre and Post of Construction, Complete-in-Place, In Accordance with the Plans and Specifications	1 LS	69	5,250.00	S	5,250.00	ь	3,955.00	မာ	3,955.00	မ	2,000.00	€	2,000.00
4.	Pre-construction video-taping of existing 8-inch sanitary line, Complete-in-Place, In Accordance with the Plans and Specifications	461 LF	w	4.70	ь	2,166.70	ь	5.00	တ	2,305.00	မာ	9:00	49	2,766.00
rç.	Remove and dispose existing Sanitary Sewer Manhole, All Depths, Complete-in-Place, In Accordance with the Plans and Specifications	2 EA	69	1,789.00	ь	3,578.00	ь	1,402.40	တ	2,804.80	69	850.00	€	1,700.00
<u></u>	Furnish and Install 8" Sanitary Sewer, All Depths, Complete-in-Place, In Accordance with the Plans and Specifications	461 LF	ь	148.00	ဖ	68,228.00	ь	143.60	မာ	66,199.60	69	365.00	€	168,265.00
7	Post-construction video-taping of proposed 8-inch sanitary line, Complete-in-Place, In Accordance with the Plans and Specifications	461 LF	w	2.60	€	1,198.60	ь	5.00	69	2,305.00	မာ	4.00	ь	1,844.00
∞i	Replacement of Service Connection with or without Stack by Excavation, Complete-in-Place, In Accordance with the Plans and Specifications	12 EA	w	1,651.00	ဖ	19,812.00	G	2,252.10	€	27,025.20	φ.	4,060.00	м	48,720.00

Harris County Munucipal Utility District 132

Sanitary Sewer Rehabiliation

Bid Tabulation Bid Date: Tuesday, December 13, 2022 BGE Job No. 10130-00

G:\TXH\Projects\Districts\HCMUD132\10130-00-Sanltary_Sewer

nstruction		TOTAL	4,000.00	18,000.00	1,750.00	58,200.00	25,000.00	3,000.00	11,000.00	2,000.00	-
AR Turnkee Construction	111111	COST	2,000.00	8 00:000'9	250.00 \$	58,200.00	25,000.00 \$	3,000.00	11,000.00	2,000.00	
L			မာ	ь	G	ь	€9	€9	€	မာ	
uction	1	TOTAL	4,420.60	12,685.50	1,147.30	51,899.70	17,474.40	1,130.00	20,620.30	1,356.00	20 March 192 M
Constr			ь	မာ	တ	ဖ	မာ	တ	မာ	S	
GM Vera's Construction	- IN III-	COST	2,210.30	4,228.50	163.90	51,899.70	17,474.40	1,130.00	20,620.30	1,356.00	
	1		69	တ	ဟ	မာ	တ	ဟ	မ	G	_
ties	ITCAA	TOTAL	3,240.00	18,660.00	2,870.00	22,200.00	1,520.00	3,620.00	25,000.00	500.00	CANCEL STREET
er Utilit			69	ь	S	s	S	တ	တ	တ	
DL Glover Utilities	TIMIT	COST	1,620.00	6,220.00	410.00	22,200.00	1,520.00	3,620.00	25,000.00	500.00	
L		-	မ	69	ь	ø	တ	G	w	w	_
	VTITIANITIO	& UNIT	2 EA	3 EA	7 VF	1LS	1LS	1LS	1 LS	1 LS	
Denotes Mathematical Errors GM Vera's Construction		ITEM	 Connection of sanitary sewer pipe to existing or proposed sanitary manhole; including removal and disposal of existing sanitary sewer piping as needed for connection and patching, Complete-in-Place, In Accordance with the Plans and Specifications 	 Sanitary Sewer Manhole (4' Dia.), Normal Depth, Complete-in-Place, In Accordance with the Plans and Specifications 	 Extra Depth Greater than 8-feet Required for Sanitary Manhole, Complete-in-Place, in Accordance with the Plans and Specifications 	 Remove, dispose and replace wood fence, including providing temporary fenceing, Complete-in-Place, In Accordance with the Plans and Specifications. 	 By-Pass Pumping. Complete-in-Place, In Accordance with the Plans and Specifications 	14. Trench Safety System as Required for Excavation, Complete-in-Place, In Accordance with the Plans and Specifications	15. Site Restoration, including Sodding, Complete-in- Place, In Accordance with the Plans and Specifications	 Storm Water Pollution Prevention Plan, Complete-in- Place, In Accordance with the Plans and Specifications 	

Harris County Munucipal Utility District 132

Sanitary Sewer Rehabiliation

Bid Tabulation Bid Date: Tuesday, December 13, 2022 BGE Job No. 10130-00

Sewer Rehabilitation), xlsx SUMMARY G:TXHIProjectsIDistrictsIHCMUD132/10130-00-Sanitary_Sewer_Rehabl/PW03_Constri01_Bid_Phase\[2022-12-13_SANITARY_SEWER_BIDTAB_AA (Sanitary

250.00 400.00 300.00 400.00 2,000.00 13,830.00 AR Turnkee Construction TOTAL ITEM €A υ H 63 H છ 20.00 5.00 4.00 30.00 15.00 20.00 COST LNS ы 69 67 69 69 250.00 400.00 300.00 400.00 2,000.00 13,830.00 TOTAL ITEM GM Vera's Construction 6 69 w w မာ 3 5.00 20.00 15.00 20.00 4.00 30.00 COST S S 6 Ø 400.00 300.00 2,000.00 13,830.00 250.00 400.00 ITEM TOTAL DL Glover Utilities မာ Ø ю B H မာ 20.00 15.00 20.00 4.00 5.00 30.00 COST B 6 69 69 QUANTITY & UNIT 50 CY 20 CY 20 CY 20 CY 500 LF 461 LF Furnish and Install Well Pointing Systems, as Directed by the Owner's Representative, Complete-in-Place, In Accordance with the Specifications (\$30.00 per LF minimum) Extra Machine Excavation as Directed by the Owner's Extra Bank-Sand Backfill as Directed by the Engineer, Complete-in-Place, In Accordance with the Plans and Furnish and Install Construction Safety Fence as Directed by the Engineer, Construction Safety Fence Accordance with Plans and Specifications (Minimum Representative, Complete-in-Place, In Accordance color. The mesh openings shall be no larger than 3-Extra Hand Excavation as Directed by the Owner's Representative, Complete-in-Place, In Accordance 1/2 inches by 1-1/2 inches, Complete-in-Place, In polypropylene, 4 foot tall minimum and orange in with the Plans and Specifications (Minimum Bid with the Plans and Specifications (Minimum Bid \$20/CY) "Extra" as directed, Excavation and Backfill for Structures, Complete In Place (\$5.00 per CY shall be comprised of extruded, high density Specifications (\$20/CY Minimum Bid) UNIT B: SUPPLEMENTAL BID ITEMS Denotes Mathematical Errors Bid \$4/LF) minimum) TEM N 3 ø 3

Harris County Munucipal Utility District 132

Sanitary Sewer Rehabiliation

Bid Tabulation Bid Date: Tuesday, December 13, 2022 BGE Job No. 10130-00

G:ITXHIProjects/Districts/HCMUD132(10130-00-Sanitary_Sewer_Rehab/PVM03_Constrtiot_Bid_Phase((2022-12-13_SANITARY_SEWER_BIDTAB_AA (Sanitary Sewer Rehabilitation),xlsxjSUMMARY

		2,600.00	25,000.00	10,000.00	54,780.00		45.00	54,780.00	25.00
AR Turnkee Construction	ITEM TOTAL	2.6	25,0	10,0	54,7		376,245.00	54.7	431,025.00
e Cons		ь	49	49	69		69	ь	•
Y Turnke	IIT ST	130.00	5,000.00	10,000.00					
¥	UNIT	ь	8 10	\$ 10					
Γ		00	8	8	8		40	8	.40
ction	ITEM TOTAL	10,170.00	2,500.00	10,000.00	39,850.00		244,082.40	39,850.00	283,932.40
GM Vera's Construction		ဖ	G	မာ	₩		ဖ	Ø	%
Vera's	nes III	508.50	500.00	10,000.00					
GM CENT	COST								
		9	S	w				r	
es	ITEM TOTAL	2,600.00	2,500.00	10,000.00	32,280.00		205,013.30	32,280.00	237,293.30
DL Glover Utilities		ø	s	ø	₩		s	s	•
DL Glov	UNIT	130.00	500.00	10,000.00					
- Allegaria		Ø	ь	တ					
	QUANTITY & UNIT	20 SY	5 EA	1 LS					
Denotes Mathematical Errors GM Vera's Construction of the Construc	ІТЕМ	7. Saw Cut, Removal, Disposal and Replacement of Existing Reinforcedment Concrete Pavement including subgrade and curb, All Thicknesses, with 6" Reinforced Concrete Pavement and Prepare and Compact 6" Cement Stabilized Subgrade with 6" Curb as Directed by the Owner's Representative, Complete-in-Place, In Accordance with the Plans and Specifications (Minimum Bid \$130/SY)	8. Pot Hole for Utility Investigation as Directed by the Engineer, Complete-in-Place, In Accordance with Plans and Specifications (Minimum Bid \$500/EA)	9. "Extra" as directed, Sanitary Improvements, Complete In Place (\$10,000.00 minimum)	TOTAL, UNIT B	SUMMARY	Unit A: Base Bid Items	Unit B: Supplemental Bid Items	TOTAL BID

Insurance Proposal Prepared for

Harris Co. MUD No. 132



Exhibit K 1



McDonald & Wessendorff Insurance

Welcome!

Thank you for choosing us for your insurance needs. Finding the right people for the right job can be difficult, especially when dealing with insurance.

We at McDonald & Wessendorff Insurance are dedicated to "Growing Relationships" with our clients. The following material about this insurance program is designed specifically for you.

Please contact us at 281-342-6837 with any questions, comments or concerns.

McDonald & Wessendorff Insurance:

Dan McDonald, CEO
Direct # 281-633-3208
Email: dan.mcdonald@mcwess-insurance.com

Peggy Bohn, COO
Direct # 281-762-5213
Email: peggy.bohn@mcwess-insurance.com

Katrina Thornhill, Account Executive Direct # 281-633-3200 Email: katrina.thornhill@mcwess-insurance.com Kathryn Williams, Account Executive Direct # 281-762-5215 Email: kathryn.williams@mcwess-insurance.com

Tonya Huskey
Waterworks Account Manager
Direct # 281-762-5209
Email: tonya.huskey@mcwess-insurance.com

TYPE OF POLICY:	PROPERTY
PROPOSED EFFECTIVE DATE:	01/24/23
COVERAGE:	* Special Form for Real and Personal Property * Terrorism Included
VALUATION:	Replacement Cost – Real and Personal Property
COINSURANCE:	Waived – Real and Personal Property
DEDUCTIBLE:	\$5,000 Property \$25,000 Earthquake & Earth Movement \$50,000 Flood 1% of the limit with \$10,000 Min. Windstorm or Hail
LIMITS:	\$ 10,506,000 Real Property \$ 1,500,000 Earrthquake & Earth Movement (Per Occurrence & Annual Aggregate) 1,500,000 Flood (Per Occurrence & Annual Aggregate) \$ 100,000 Extra Expense
POLICY TERM:	One Year
PREMIUM:	\$16,238
COMPANY:	Hanover Insurance Company AM Best Rating: A XV
FLOOD/QUAKE LIMITS INC	CREASED FROM \$1,000,000 TO \$1,500,000

SUBJECT TO POLICY TERMS, CONDITIONS, LIMITATIONS AND EXCLUSIONS

McDonald & Wessendorff Insurance

611 Morton Street, Richmond, TX 77469 Phone: (281)762-5215 Email:kathryn.williams@mcwess-insurance.com Kathryn Williams

DATE:

October 3, 2022

ENGINEER: ATTN: BGE, Inc. Nick Bailey

EMAIL:

nick balley

nbailey@bgeinc.com

RE: Harris Co. MUD No. 132; Engineer Report of Values (ERV)

We have been requested to submit an insurance proposal for the above referenced District. Please review the questions below and indicate the type and quantity of any facilities pertinent to The District. Thank you!

Indicate how many of the following the district owns. If none, so indicate.

Does the district have water wells?	YES	If so, number of submersible pumps?	2
Lessors Risk (Sq/Ft)	0	Any Pumps 500 HP or greater?	0
Swimming Pools / Splash Pads	0	Parks / Trails	0
Detention Ponds*	0	Lakes**	0

^{*}Ponds = have sloped sides / primarily for detention/retention - can be wet or dry

Please review the attached information for all insured facilities and highlight any changes or additions.

PLEASE NOTE: SHOW FRAME STRUCTURES AS A SEPARATE LINE ITEM ON SPREADSHEET

TOTAL VALUES: \$ 10,506,000.00

(INSURANCE POLICY IS BASED ON REPLACEMENT COST VALUATION)

SIGN HERE:

Acknowledged By

(Signature)

Print Name

In the event of a claim, if the values are not updated The District could suffer a financial loss. Please note the Engineer or General Manager's signature approving these values.

^{**}Lakes = amenity purposes only - no detention (If for dual purpose, list as pond)

HARRIS CO MUD 132 AS OF 01/24/2023

					2022	2022	2023	2023				
					Replacement	Contents	Replacement	Contents		Year	Flood	
.OC. #	Description	Address	City	Zip	Cost	Value	Cost	Value	Total Value	Built	Zone	ruction & Square Footage of Buildir
1	WP #1	8502 Reba Wood	Humble	77346	\$4,000,000.00	\$50,000.00	\$4,100,000.00	\$50,000.00	\$4,150,000.00	1975, 201		4 bldg 971 sf
2	WP #2	19441 West Lake Houston Pkwy	Humble	77346	\$3,800,000.00	\$50,000.00	\$4,000,000.00	\$50,000.00	\$4,050,000.00	1994	Х	3 bldg 848 sf
3	LS #1	8411 FM1960 East	Humble	77346	\$1,300,000.00	\$2,000.00	\$1,400,000.00	\$2,000.00	\$1,402,000.00	1984	х	
4	LS #2	7603 Kings River Drive	Humble	77346	\$450,000.00	\$2,000.00	\$500,000.00	\$2,000.00			X	
5	LS #3	21305 Atascocita Point Drive	Humble	77346	\$250,000.00	\$2,000.00	\$300,000.00	\$2,000.00	\$302,000.00	1995	х	
6	Flushing Valves	Various Locations	Humble	77346	\$100,000.00	\$2,000.00	\$100,000.00		\$100,000.00		Х	
7												
8												
		REPLACEMENT COST / CONTENTS /	TOTAL VALUE	5	\$10,008,000.00				\$10,506,000.00			

MOBILE EQUIPMENT			
YEAR/MAKE/MODEL/SERIAL #/ VALUE:			7
			ī
			Ι
	Total:	\$	

TYPE OF POLICY:	COMPREHENSIVE BOILER & MACHINERY
PROPOSED EFFECTIVE DATE:	01/24/23
COVERAGE:	* Sudden and Accidental Breakdown of Objects – Including Pumps, Motors, Electrical Equipment. * Mechanical Failure and Electrical Surges * Terrorism Included
VALUATION:	Repair / Replacement Cost
COINSURANCE:	Waived
DEDUCTIBLE:	\$25,000 Deductible on all underground property (excluding lift stations) and all 500 HP or greater pumps, motors, compressors and blowers. \$10,000 Deductible applies toward all other covered objects.
LIMITS:	\$ 10,506,000 \$ 500,000 Extra Expense
POLICY TERM:	One Year
PREMIUM:	\$14,962
COMPANY:	Chubb AM Best Rating: A ++ XV

ACCEPTED BY:	DATE: 19/15/2092
REJECTED BY:	DATE:

SUBJECT TO POLICY TERMS, CONDITIONS, LIMITATIONS AND EXCLUSIONS

COMMERCIAL GENERAL LIABILITY AND

HIRED CAR & NON OWNERSHIP

TYPE OF POLICY:

	AUTOMOBILE LIABILITY
PROPOSED EFFECTIVE DATE:	01/24/23
COVERAGE:	*Bodily Injury and Property Damage *Full Sewer Backup Coverage *Punitive Damages Not Excluded *Host Liquor Liability *Terrorism Not Excluded *No Mold Exclusion *No Assault & Battery Exclusion *Duty to Defend *Defense Cost Outside the Limit *Coverage in US Only
LIMITS OF LIABILITY:	\$1,000,000 Each Occurrence \$3,000,000 General Aggregate \$1,000,000 Personal/Advertising Injury \$3,000,000 Product Liability \$ 100,000 Damages to Premises Rented to You \$1,000,000 Hired and Non Owned Auto Liability INCLUDES: Additional Insured/ Waiver of Subrogation/30 Day Notice of Cancel: (1) CenterPoint Energy, Inc.
POLICY TERM:	One Year
PREMIUM:	\$1,724
COMPANY:	Mid-Continent Casualty Company AM Best Rating: A + VIII
DOES THE DISTRICT HAVE AN INTERLOCAL YES/NO_ IF YES, PLEASE S NUMBER OF PEACE THE DISTRICT WILL NEED LAW ENFORCEME SEE SUMMARY PAGE FOR A DOES THE DISTRICT OWN	MO_ END A COPY. OFFICERS_ ENT LIABILITY & PEACE OFFICERS BOND ADDITIONAL PREMIUM. NANY ROADS Y/N_MO_
ACCEPTED BY:	DATE: 12/15/3092
REJECTED BY:	DATE:
SUBJECT TO POLICY TERMS, CONDITION	NS, LIMITATIONS AND EXCLUSIONS
McDonald & Wessendorff Insurance• 61 PH (281) 342-68	1 Morton • Richmond, Texas 77469 337 (MUDS)

POLLUTION LIABILITY

TYPE OF POLICY:

PROPOSED EFFECTIVE DATE:	01/24/23
COVERAGE:	Occurrence Form Legal Liability to Others-Bodily Injury and Property Damage and Clean Up Costs Compensatory Damages Defense Cost Outside the Limit Punitive/Exemplary Damages Not Excluded Terrorism Not Excluded Mold Not Excluded
EXCLUSIONS Including but not limited to:	 Statutory Fines or Penalties Unless Direct Result of Pollution Incident as Defined by the Policy Disposal of Sludge at Landfill Site
LIMIT OF LIABILITY:	\$1,000,000 each occurrence \$3,000,000 aggregate
DEDUCTIBLE:	\$5,000 Per Claim for Clean Up Costs
POLICY TERM:	One Year
PREMIUM:	\$900
COMPANY:	Mid-Continent Casualty Company AM Best Rating: A + VIII
ACCEPTED BY:	DATE: 19/15/2022
REJECTED BY:	DATE:

SUBJECT TO POLICY TERMS, CONDITIONS, LIMITATIONS AND EXCLUSIONS

TYPE OF POLICY:	DIRECTORS AND OFFICERS LIABILITY
PROPOSED EFFECTIVE DATE:	01/24/23
COVERAGE:	Claims-Made Coverage Form Duty to Defend Pay on Behalf in lieu of Reimbursement Coverage Form Full Prior Acts Defense Cost Outside the Limit Defense for Alleged Breach of Contract Claim includes any Judicial or Administrative Proceedings Employment Related Practices coverage for the District Included Coverage extended to include Director's Spouse Terrorism Not Excluded
LIMIT OF LIABILITY:	\$2,000,000 Per Claim No Aggregate Limit
DEDUCTIBLE:	None
POLICY TERM:	One Year
PREMIUM:	\$2,500
COMPANY:	Mid-Continent Casualty Company AM Best Rating: A + VIII

OPTIONAL LIMITS					
	Limit	Premium			
	\$1,000,000	\$1,500			
X	\$2,000,000	\$2,500			
	\$3,000,000	\$3,500			
	\$4,000,000	\$4,500			
	\$5,000,000	\$5,500			

ACCEPTED BY:	DATE: 19/15/9032
REJECTED BY:	DATE:
SUBJECT TO POLICY TERMS, CONDIT	TIONS, LIMITATIONS AND EXCLUSIONS

EXCESS LIABILITY

PROPOSED EFFECTIVE DATE:	01/24/23
COVERAGE:	Limit of Coverage over General Liability, Automobile Liability, Pollution and Employers Liability (If Coverage is Accepted)
	•Follow Form •Terrorism Not Excluded •Punitive Damages Not Excluded
UNDERLYING REQUIREMENTS:	\$1,000,000 General Liability \$1,000,000 Pollution Liability \$1,000,000 Automobile Liability \$1,000,000 Employers Liability
EXCLUSIONS Including but not limited to:	Employee Benefits Liability Directors and Officers Liability Law Enforcement Liability

\$2,000,000

One Year

\$2,800

OPTI	ONAL LIMITS
Limit	Premium (No Pollution)
\$ 1,000,000	\$ 900
\$ 2,000,000	\$1,700
\$ 3,000,000	\$2,500
\$ 4,000,000	\$3,300
\$ 5,000,000	\$4.100

LIMIT OF LIABILITY:

POLICY TERM:

PREMIUM:

COMPANY:

TYPE OF POLICY:

	OPTIO	NAL LIMITS
	Limit	Premium (Includes Pollution)
	\$ 1,000,000	\$1,600
X	\$ 2,000,000	\$2,800
	\$ 3,000,000	\$4,000
	\$ 4,000,000	\$5,200
	\$ 5,000,000	\$6,400

Mid-Continent Casualty Company AM Best Rating: A + VIII

ACCEPTED BY: _	In An	DATE: 13/15/2622
REJECTED BY: _		DATE:

SUBJECT TO POLICY TERMS, CONDITIONS, LIMITATIONS AND EXCLUSIONS

TYPE OF POLICY:	PUBLIC EMPLOYEE BLANKET CRIME (Includes Attorney, Operator, Bookkeeper, Engineer and Delinquent Tax Attorney)
ANNIVERSARY OF CURRENT POLICY:	01/24/23
COVERAGE:	Loss caused to the District through failure of any employee/consultant to perform faithfully their duties or to account properly for all monies and property received by virtue of their position or employment. Limit applies per employee/consultant up to \$100,000. If the bond amount is over \$100,000, each employee/consultant is covered up to \$100,000 and the excess amount is provided on a per loss basis rather than each basis. *Terrorism Not Excluded
LIMIT:	\$500,000
DEDUCTIBLE:	\$0
TERM: PREMIUM: COMPANY:	One Year \$580 Hartford Casualty Company AM Best Rating: A+ XV

OPTIONAL LIMITS		
	Limit	Premium
	\$ 10,000	\$120
	\$ 25,000	\$178
	\$ 50,000	\$222
	\$ 100,000	\$344
	\$ 250,000	\$479
X	\$ 500,000	\$580
	\$1,000,000	Quotable

ACCEPTED BY: _	In In	DATE: 19/15/2002
REJECTED BY: _		DATE:
SUBJECT TO POL	ICY TERMS, CONDITIONS, LIM	ITATIONS AND EXCLUSIONS

TYPE OF BOND:	DIRECTORS POSITION SCHEDULE BOND
ANNIVERSARY OF CURRENT BOND:	01/24/23
COVERAGE:	Provides coverage for loss caused to the District through the failure of Directors to perform faithfully their duties or to account properly for all monies and property received by virtue of their position as Director.
	•Terrorism Not Excluded
BOND TERM:	One Year
BOND LIMIT:	\$10,000 Per Director (5) \$50,000 Aggregate
PREMIUM:	\$175
COMPANY:	Merchants Bonding Company AM Best Rating A VIII

ACCEPTED BY:	DATE: 19/15/2092
REJECTED BY:	DATE:
SUBJECT TO POLICY TERMS, CONDI	TIONS, LIMITATIONS AND EXCLUSIONS

TYPE OF POLICY:	BUSINESS TRAVEL COVERAGE
PROPOSED EFFECTIVE DATE:	01/24/23
COVERAGE:	24 Hour Coverage while traveling on district business Accidental Death & Dismemberment Paralysis Benefits Coma Benefits Psychological Therapy Benefit Emergency Evacuation/Family Travel Benefits Rehabilitation Expense Benefit Repatriation Benefit Seat Belt and Occupant Protection Device Benefit Age reduction for over 70
LIMITS:	\$ 250,000 Each Director \$ 50,000 Each Spouse \$ 25,000 Each Child \$35,000,000 Aggregate Limit
PREMIUM:	\$300
COMPANY:	Chubb AM Best Rating: A++ XV
** IF ACCEPTED, PLEASE SEE	E FOLLOWING PAGE FOR SIGNATURE **
DATE 19/15/9092	
ACCEPTED BY (Signature of District's A	uthorized Representative) (Title)
REJECTED BY Signature of District's A	uthorized Representative) (Title)
SUBJECT TO POLICY TERMS, CONDIT	TIONS, LIMITATIONS AND EXCLUSIONS

Employee Retirement Income Security Act

Is this plan subject to Employee Retirement Income Security Act (ERISA) regulations? (Y/N)

Policy Acceptance

The undersigned declares that all information provided in this application and any attachments hereto is true and correct. The undersigned understands that all information provided in this application and any attachments hereto is material to the insurer's decision to provide this insurance, and that insurance will be provided, at the insurer's sole discretion, in reliance upon the truth of such information. It is hereby agreed and understood this insurance is provided by the Company in consideration of payment of the required premium. The insurance under the policy begins on the Effective Date shown in the Insuring Agreement of the policy. The acceptance of the policy terminates any prior policy of the same policy number, effective with the inception of the policy.

Fraud Warning

Any person who, knowingly and with intent to defraud any insurance company or other person, files an application for insurance containing any false information, or conceals for the purpose of misleading, information concerning any material fact thereto, commits a fraudulent insurance act, which is a crime.

Name of Policyholder: Harris Co. MUD No. 132

Signatura

Title

Company Authorized Representative

BT 3000 APP (Rev. 09/2006)

TYPE OF POLICY:	WORKERS COMPENSATION
PROPOSED EFFECTIVE DATE:	01/24/23
COVERAGES:	*Coverage A in the policy provides statutory coverage in which the insurance company agrees to assume the liability imposed upon an insured by the applicable Workers Compensation law or laws.
	•Coverage B for Employers Liability in this policy protects an insured against liability imposed by law for injury to employees in the course of employment.
	•Terrorism Not Excluded
LIMIT OF LIABILITY:	Employers Liability
	\$1,000,000 Each Accident Bodily Injury by Accident
	\$1,000,000 Each Employee Bodily Injury by Disease
	\$1,000,000 Policy Limit Bodily Injury by Disease INCLUDES: Blanket Waiver of Subrogation
POLICY TERM:	One Year
PREMIUM:	\$319 (5 Directors) Estimated Annual Premium
COMPANY:	Hanover Insurance Group AM Best Rating: A XV
1	
ACCEPTED BY:	DATE: 13/15/9692
REJECTED BY:	DATE:
SUBJECT TO POLICY TERMS, CONDITIONS, LIMITATIONS AND EXCLUSIONS	

TYPE OF POLICY:	CYBER LIABILITY		
PROPOSED EFFECTIVE DATE:	01/24/23		
COVERAGE/LIMIT;	LIABILITY: Privacy & Security - \$1,000,000 Payment Card Costs - \$250,000 Media - \$1,000,000 Regulatory Proceedings - \$500,000 BREACH RESPONSE: Privacy Breach Notification - \$250,000 Computer & Legal Experts - \$250,000 Betterment - \$100,000 Cyber Extortion - \$250,000 Data Restoration - \$250,000 Public Relations - \$250,000 Public Relations - \$250,000 Funds Transfer Fraud - \$250,000 Funds Transfer Fraud - \$250,000 Social Engineering Fraud - \$100,000 Telecom Fraud - \$100,000 BUSINESS LOSS: Business Interruption - \$250,000 Reputation Harm - \$250,000 POLICY AGGREGATE LIMIT: \$250,000		
RETENTION:	\$2,500 Each Claim/Event EXCEPT \$5,000 – Social Engineering Fraud/Telecom Fraud Waiting Period: 8 Hours		
POLICY TERM:	One Year		
PREMIUM:	\$4,366		
COMPANY:	Travelers Casualty & Surety Co. of America AM Best Rating: A++ XV		
SEE COVERAGE DEFINIT	TIONS AT END OF PROPOSAL		
ACCEPTED BY:	DATE: 13 / 15/2092		

McDonald & Wessendorff Insurance• 611 Morton • Richmond, Texas 77469 PH (281) 342-6837 (MUDS)

SUBJECT TO POLICY TERMS, CONDITIONS, LIMITATIONS AND EXCLUSIONS

__DATE:____

REJECTED BY: _____

HARRIS CO. MUD NO. 132

PROPOSED EFFECTIVE DATE:

01/24/23

PREMIUM SUMMARY

COVERAGE		RENEWAL PREMIUM	EXPIRING PREMIUM	
PROPERTY	(1)	16,238.00	15,060.00	
BOILER & MACHINERY	(1)	14,962.00	14,252.00	
GENERAL LIABILITY/HIRED & NON-OWNED AUTO	(2)	1,724.00	1,824.00	
POLLUTION LIABILITY	(2)	900.00	750.00	
DIRECTORS AND OFFICERS		2,500.00	2,500.00	
EXCESS LIABILITY (Includes Pollution)		2,800.00	2,800.00	
PUBLIC EMPLOYEE BLANKET CRIME		580.00	580.00	
DIRECTOR'S BOND		175.00	175.00	
BUSINESS TRAVEL ACCIDENT		300.00	300.00	
WORKERS COMPENSATION & EMPLOYERS LIABILITY		319.00	315.00	
CYBER LIABILITY	(3)	4,366.00	2,935.00	
TOTAL PREMIUM		\$44,864.00	\$41,491.00	

- (1) Total values increased from \$10,008,000 to \$10,506,000 Property/Boiler carriers had a slight rate increase
- (2) Carrier lowered rate for additional insured (ML1357) increased flat rate for GL/Pollution due to losses
- (3) Cyber rates have increased due to overall industry loss experience

TAX BOND: \$100,000 - Bob Leared (\$400 premium billed directly to Tax Assessor)

PAID CLAIMS: SEE ATTACHED

* * * OPTIONAL NEW COVERAGE(S) * * *

OPTIONAL NEW COVERAGE	PREMIUM	ACCEPTED YES/NO
LAW ENFORCEMENT LIABILITY - \$1,000,000 LIMIT	1,000.00	
PEACE OFFICERS BOND (# of Peace Officers:)	35.00 Each (Subject to \$50 minimum)	
TOTAL PREMIUM FOR ACCEPTED OPTIONAL COVERAGE		

PLEASE REPORT ALL NEW FACILITIES OR PROPERTIES IMMEDIATELY TO MCDONALD & WESSENDORFF

PAYMENT IS DUE WITHIN 30 DAYS OF THE EFFECTIVE DATE TO AVOID CANCELLATION.

ACCEPTED BY:
PRINTED NAME & TITLE: TIM STINE PRESIDENT
DATE: 13/15/2092
FEDERAL TAX ID #:
WEB ADDRESS IF ANY:

Premiums quoted are valid for 30 days from proposed effective date.

All descriptions of proposed coverage's provided herein are intended as an outline of coverage and are necessarily brief. For specific wording concerning insuring agreements, definitions, conditions, terms and exclusions not listed, please read each policy carefully. Please contact our office if there are any questions,

McDonald & Wessendorff Insurance • 611 Morton • Richmond, Texas 77469 PH (281) 342-6837 (MUDS)

HARRIS CO. MUD NO. 132 - PAID CLAIMS

DATE	TYPE	DESCRIPTION	PAID
2021-06-15	GL	Sewer backup into residence	\$72,500
2017-08-30	Property	Hurricane Harvey damage	\$106,487
2017-06-02	GL	Dental office flooded after water main repair - EXPENSES ONLY	\$1,396
2015-07-03	Boiler	Well stopped pumping	\$23,134
2015-06-13	Boiler	Well went out	\$13,413
2013-08-21	Boiler	Well motor shorted out	\$8,415
2012-11-01	Boiler	Lift station #1 damage	\$27,555
2011-11-15	Boiler	Well damage - location #1	\$14,120
2010-02-23	GL	Sewer backup	\$24,382
2009-04-19	Boiler	Well motor damaged	\$19,499
2008-06-06	D&O	Lawsuit w/3 other districts - fireworks	\$27,747
2004-02-11	GL	Sewer backup	\$1,876

TRAVELERS CYBERRISK COVERAGE INCLUDES THE FOLLOWING INSURING AGREEMENTS:

Liability Insuring Agreements:



PRIVACY AND SECURITY

Coverage for claims arising from unauthorized access to data, failure to provide notification of a data breach where required by law, failure to destroy confidential information, failure to comply with a privacy policy, wrongful collection of private or confidential information, failure to prevent a security breach that results in the inability of authorized users to gain system access, the participation in a DDoS attack, or the transmission of a computer virus.



MEDIA

Coverage for claims arising from copyright infringement, plagiarism, defamation, libel, slander, and violation of an individual's right of privacy or publicity in electronic and printed content.



REGULATORY

Coverage for administrative and regulatory proceedings, civil and investigative demands brought by domestic or foreign governmental entities or claims made as a result of privacy and security acts or media acts.

Breach Response Insuring Agreements:



PRIVACY BREACH NOTIFICATION

Coverage for costs to notify and provide services to individuals or entities who have been affected by a data breach. Examples include call center services, notification, credit monitoring and the cost to purchase identity fraud insurance.



COMPUTER AND LEGAL EXPERTS

Coverage for costs associated with analyzing, containing, or stopping privacy or security breaches; determining whose confidential information was lost, stolen, accessed, or disclosed; and providing legal services to respond to such breaches.



BETTERMENT

Coverage for costs to improve a computer system after a security breach, when the improvements are recommended to eliminate vulnerabilities that could lead to a similar breach.



CYBER EXTORTION

Coverage for ransom and related costs associated with responding to threats made to attack a system or to access or disclose confidential information.



DATA RESTORATION

Coverage for costs to restore or recover electronic data, computer programs, or software lost from system damage due to computer virus, denial-of-service attack or unauthorized access.



PUBLIC RELATIONS

Coverage for public relations services to mitigate negative publicity resulting from an actual or suspected privacy breach, security breach, or media act.

Cyber Crime Insuring Agreements:



COMPUTER FRAUD

Coverage for loss of money, securities, or other property due to unauthorized system access.



FUNDS TRANSFER FRAUD

Coverage for loss of money or securities due to fraudulent transfer instructions to a financial institution.



SOCIAL ENGINEERING FRAUD

Coverage for loss of money or securities due to a person impersonating another and fraudulently providing instructions to transfer funds.



TELECOM FRAUD

Coverage for amounts charged by a telephone service provider resulting from an unauthorized person accessing or using an insured's telephone system.

Business Loss Insuring Agreements:



BUSINESS INTERRUPTION

Coverage for loss of income and expenses to restore operations as a result of a computer system disruption caused by a virus or computer attack, including the voluntary shutdown of systems to minimize the business impact of the event.



DEPENDENT BUSINESS INTERRUPTION

Multiple coverage options for loss of income and expenses to restore operations as a result of an interruption to the computer system of a third party that the insured relies on to run their business.



SYSTEM FAILURE

Coverage for loss of income and expenses to restore operations as a result of an accidental, unintentional, and unplanned interruption of an insured's computer system.



REPUTATIONAL HARM

Coverage for lost business income that occurs as a result of damage to a business' reputation when an actual or potential cyber event becomes public.



Available through the Travelers Wrap+® and Executive Choice+® suite of products.

ravelers.co

Travelers Casualty and Surety Company of America, One Tower Square, Hartford, CT 06183

This material does not amend, or otherwise affect, the provisions or coverages of any insurance policy or bond issued by Travelers. It is not a representation that coverage does or does not exist for any particular claim or loss under any such policy or bond. Coverage depends on the facts and circumstances involved in the claim or loss, all applicable policy or bond provisions, and any applicable law. Availability of coverage referenced in this document can depend on underwriting qualifications and state regulations.



As required by Chapter 2270, Government Code, McDonald & Wessendorff Insurance hereby verifies that it does not boycott Israel and will not boycott Israel through the term of the policies included in this proposal. For purposes of this verification, "boycott Israel" means refusing to deal with, terminating business activities with, or otherwise taking any action that is intended to penalize, inflict economic harm on, or limit commercial relations specifically with Israel, or with a person or entity doing business in Israel or in an Israeli-controlled territory, but does not include an action made for ordinary business purposes.

Foreign Terrorists Organizations. Pursuant to Chapter 2252, Texas Government Code, McDonald & Wessendorff Insurance represents and certifies that, at the time of execution of this proposal neither McDonald & Wessendorff Insurance, nor any wholly owned subsidiary, majority-owned subsidiary, parent company or affiliate of the same (i) engages in business with Iran, Sudan, or any foreign terrorist organization as described in Chapters 806 or 807 of the Texas Government Code, or Subchapter F of Chapter 2252 of the Texas Government Code, or (ii) is a company listed by the Texas Comptroller of Public Accounts under Sections 806.051, 807.051, or 2252.153 of the Texas Government Code. The term "foreign terrorist organization" in this paragraph has the meaning assigned to such term in Section 2252.151 of the Texas Government Code.

McDonald & Wessendorff Insurance • 611 Morton • Richmond, Texas 77469
PH (281) 342-6837 (MUDS)



Fossil Fuels Boycott Verification.

As required by 2274.002, Texas Government Code (as added by Senate Bill 13, 87th Texas Legislature, Regular Session), as amended, McDonald & Wessendorff Insurance hereby verifies that McDonald & Wessendorff Insurance, including any wholly owned subsidiary, majority-owned subsidiary, parent company or affiliate of the same, does not boycott energy companies, and will not boycott energy companies during the term of this Agreement. As used in the foregoing verification, "boycott energy companies" shall have the meaning assigned to the term "boycott energy company" in Section 809.001, Texas Government Code, as amended.

Firearms Discrimination Verification.

As required by Section 2274.002, Texas Government Code (as added by Senate Bill 19, 87th Texas Legislature, Regular Session, "SB 19"), as amended, McDonald & Wessendorff Insurance hereby verifies that McDonald & Wessendorff Insurance, including any wholly owned subsidiary, majority-owned subsidiary, parent company or affiliate of the same, (i) does not have a practice, policy, guidance or directive that discriminates against a firearm entity or firearm trade association, and (ii) will not discriminate against a firearm entity or firearm trade association during the term of this Agreement. As used in the foregoing verification, "discriminate against a firearm entity or trade association" shall have the meaning assigned to such term in Section 2274.001(3), Texas Government Code (as added by SB 19), as amended.